Maylands Growth Corridor Study

Progress Meeting 10: 14th September 2016

Agenda

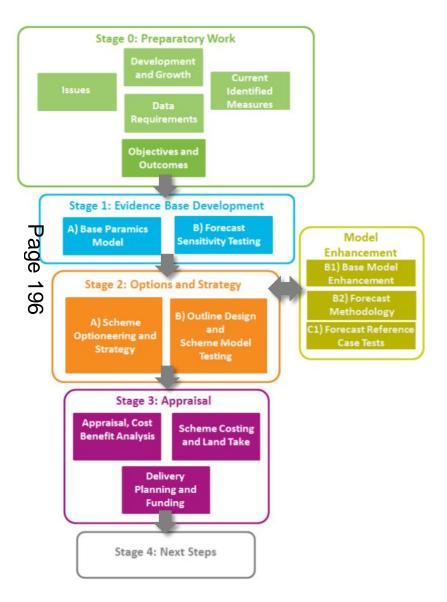
- 1/Introductions
- 2/ Recap what we have done to date
- 3/ Scheme Concept 8 bus service options
- #/ Scheme Concept 1 M1 J8 scheme design

 Paramics Model Enhancement Linds

 Paramics Model Enhancement Lind

 - 6/ What next
- **7/ AOB**

Commission Overview



April '15-July '15

- a) Aug '15 Nov '15
- b) Dec '15 Jan '16
- B1) March-July '16
- **B2) July-Aug '16**
- B3) Aug-Sept '16
- a) Sept '15-Nov '15
- b) Jan '16 Oct '16

Oct-Nov 2016

tbc

Documents produced so far











Stage 0 Preparatory ₩(oprk (A) ril 15)



Stage 2 Strategy and Scheme Concept **Options Report** (Sept 15)

Stage 2 SC1&2 Model Sensitivity **Testing Report** (April 16)

Stage 2 SC3-6 Options Report (April 16)

Stage 2 SC7 Lorry Parking & **Routing Options** Report (April 16)



Stage 2 SC8 Bus Services & Routing Options (August 16)



3/Scheme Concept 8

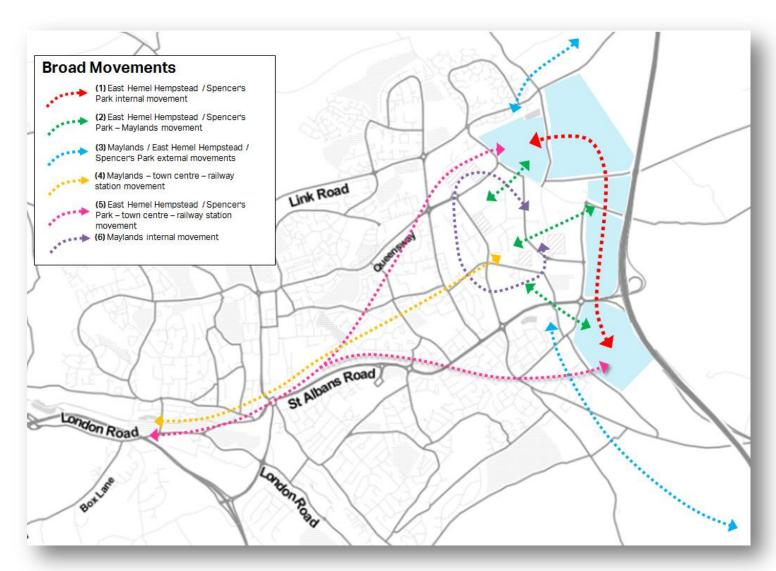
Bus Options

Key priorities

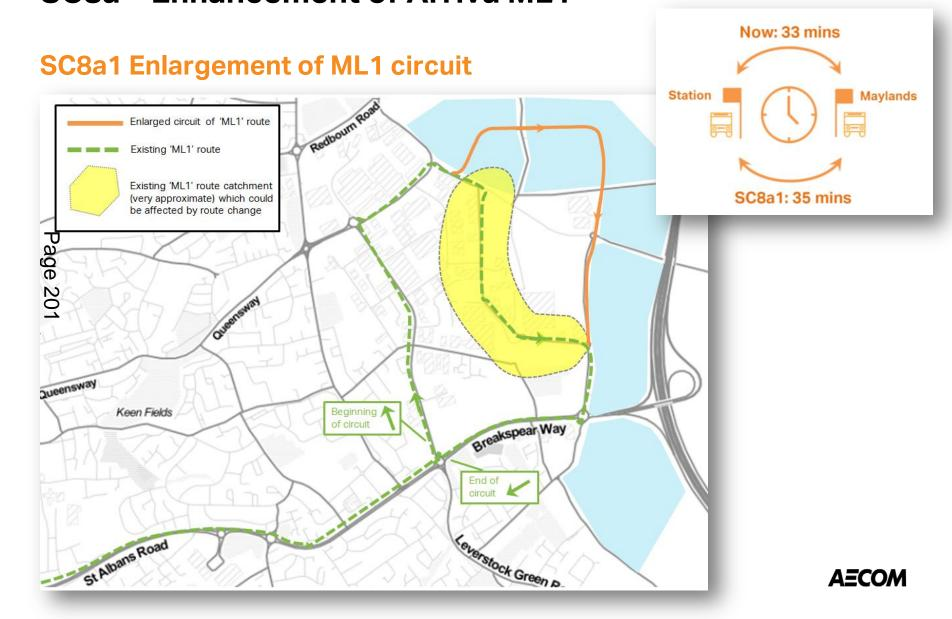
- Assess the scope of bus service provision the likely demand
- Identify the options for linking East Hemel Hempstead & Spencers Park developments with the town centre and railway station by bus consider options which build upon ML1 as well as others which may involve entirely new routes
- Opportunities to improve bus links to Maylands from areas outside of Hemel Hempstead (whilst enhancing links between large developments, the town centre and Maylands
 - The approach has focused on options which wouldn't require any major infrastructure interventions i.e. building upon the existing bus business offer in Hemel Hempstead.
- Does not consider bus service requirements and opportunities to cater for wider-scale development across Hemel Hempstead and beyond.

AECOM

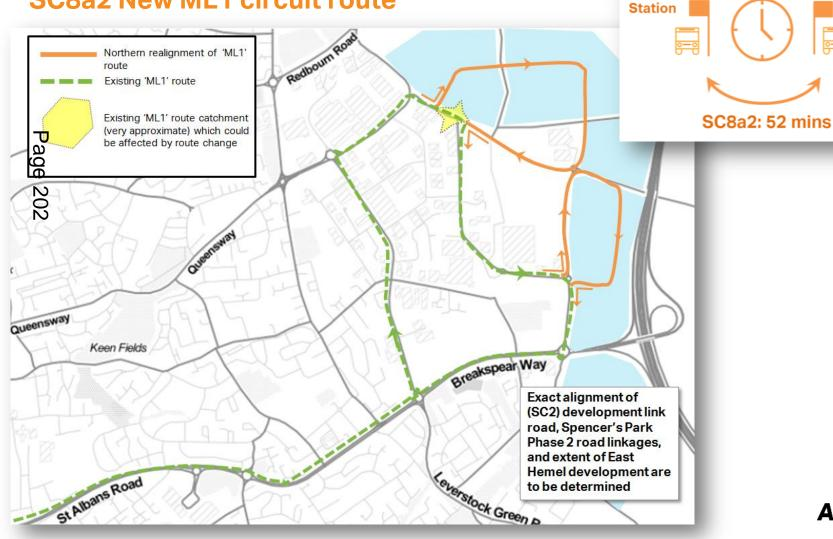
Defining broad movements to shape bus service options







SC8a2 New ML1 circuit route

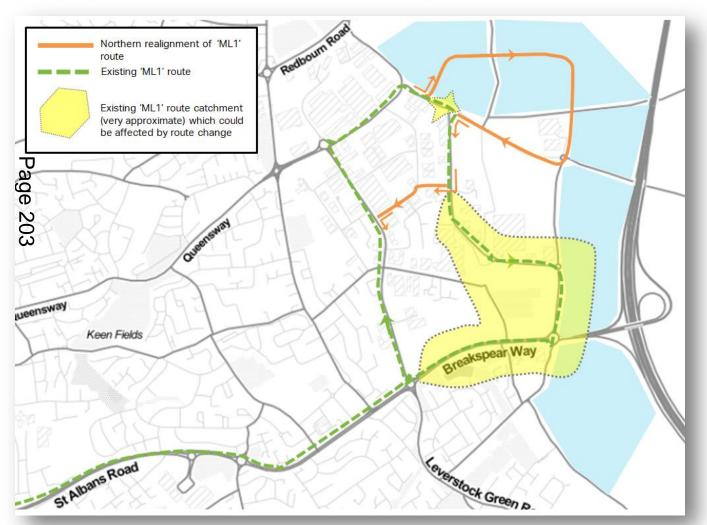




Maylands

Now: 33 mins

SC8a3 New ML1 North and ML2 South routes

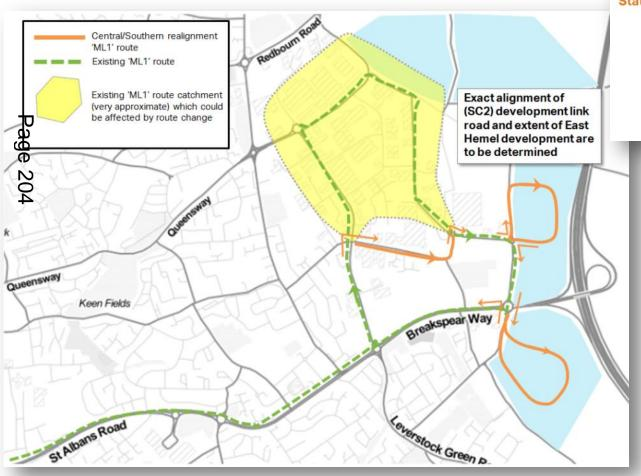




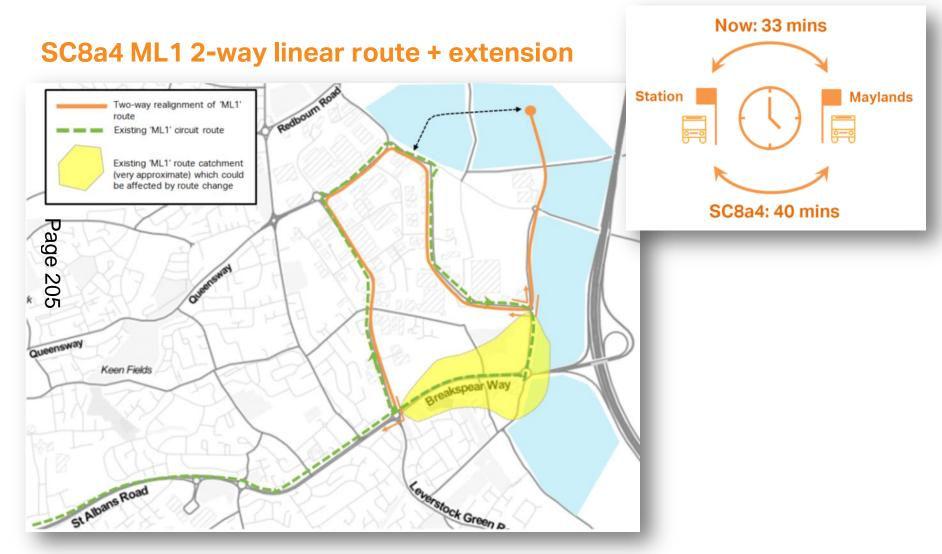
Options

SC8a - Enhancement of Arriva ML1

SC8a3 New ML1 North and ML2 South routes

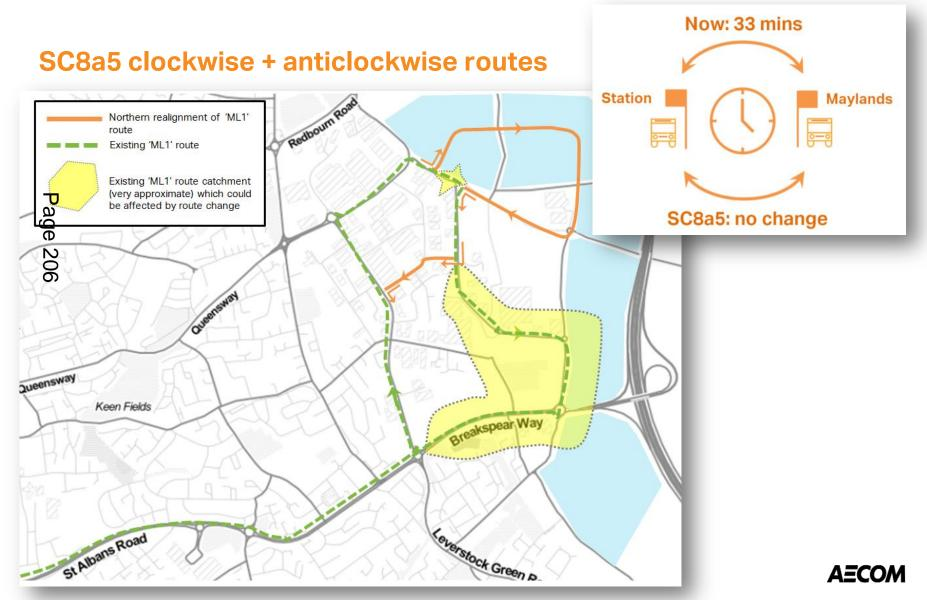






Options

SC8a - Enhancement of Arriva ML1

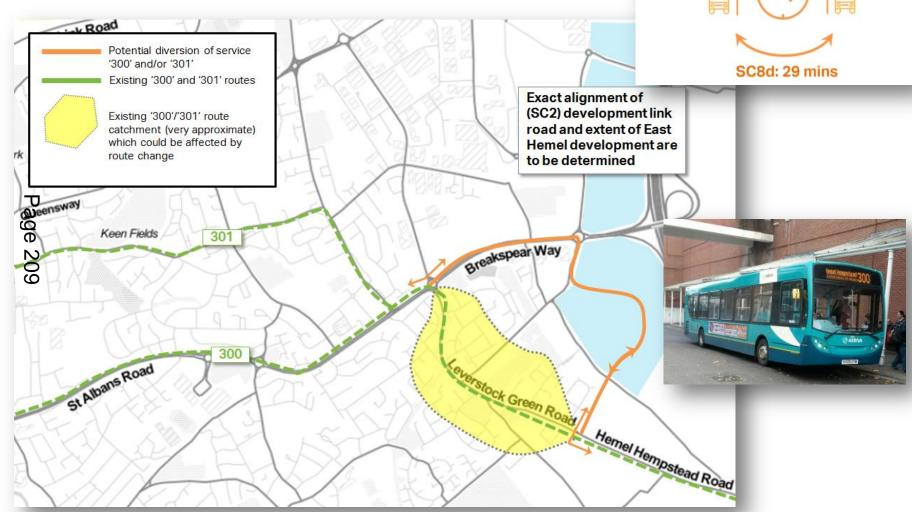


Options Now: 33 mins **SC8b New Circular Routes Station** Maylands margaret Lloyd Park SC8b: 41 mins Link Road Page 207 **Exact alignment of** (SC2) development link road, Spencer's Park Phase 2 road linkages, and extent of East Hemel development are to be determined ensway Keen Fields Breakspear Way St Albans Road Severstock Green Road AECOM

Options Now: 51 mins **SC8c Re-Route Centrebus 46 Town Centre** Luton Proposed diverted '46' route Existing '46' route SC8c: 54 mins Existing '46' route catchment Page (very approximate) which could be affected by route change 208 Margaret Lloyd Park Spencer's Park Link Road

Options

SC8d Re-Route Arriva 300 / 301



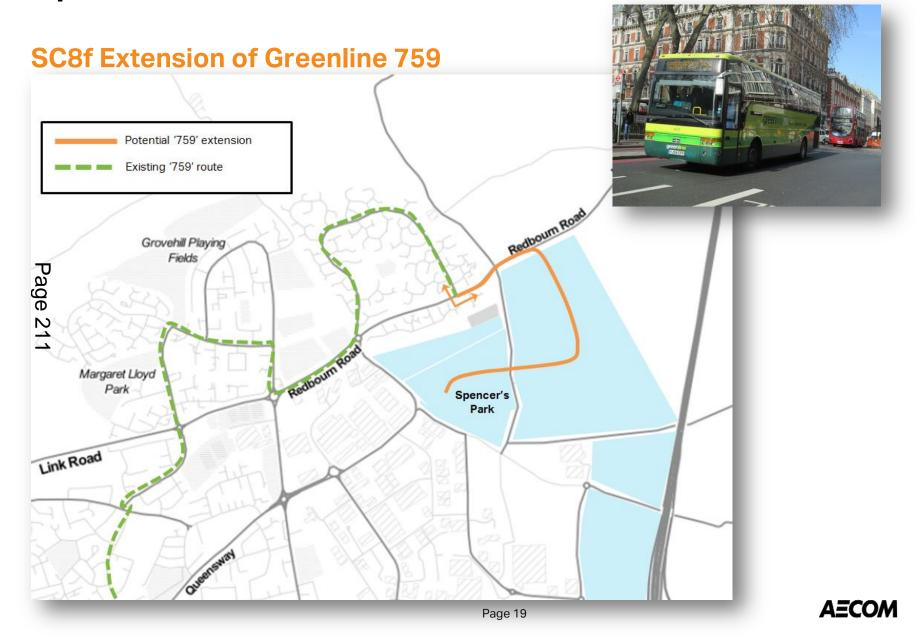
Now: 25 mins

St Albans

Town Centre

Options Now: 59 mins SC8e Re-Route Arriva 320 **Town Centre** Watford - Road Potential diversion of '320' Existing '320' route SC8e: 67 mins Existing '320' route catchment (very approximate) which could be affected by route change Pagensway Keen Fields Breakspear Way St Albans Road everstock Green Road Hemel Hempstead Road

Options



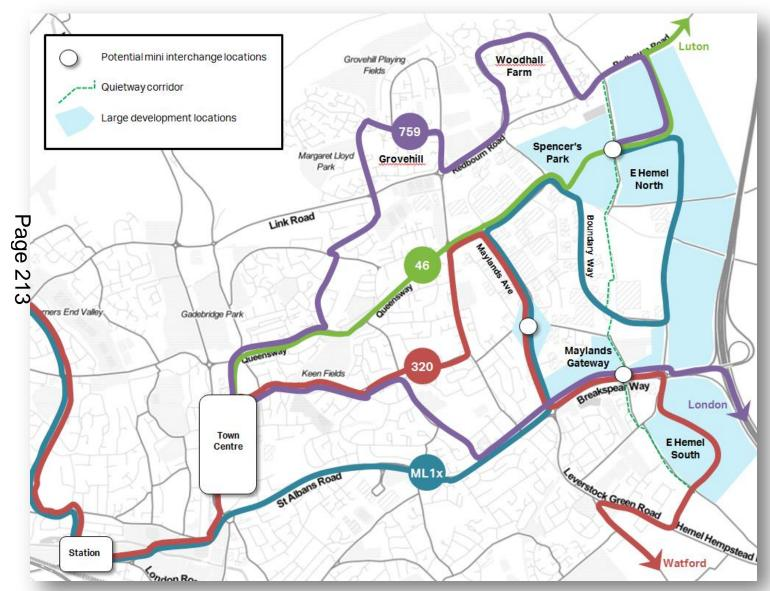
Discounted Options



Existing '2' route

Recommended Bus Option Package

SC8a4 + SC8c + SC8d or SC8e + SC8f





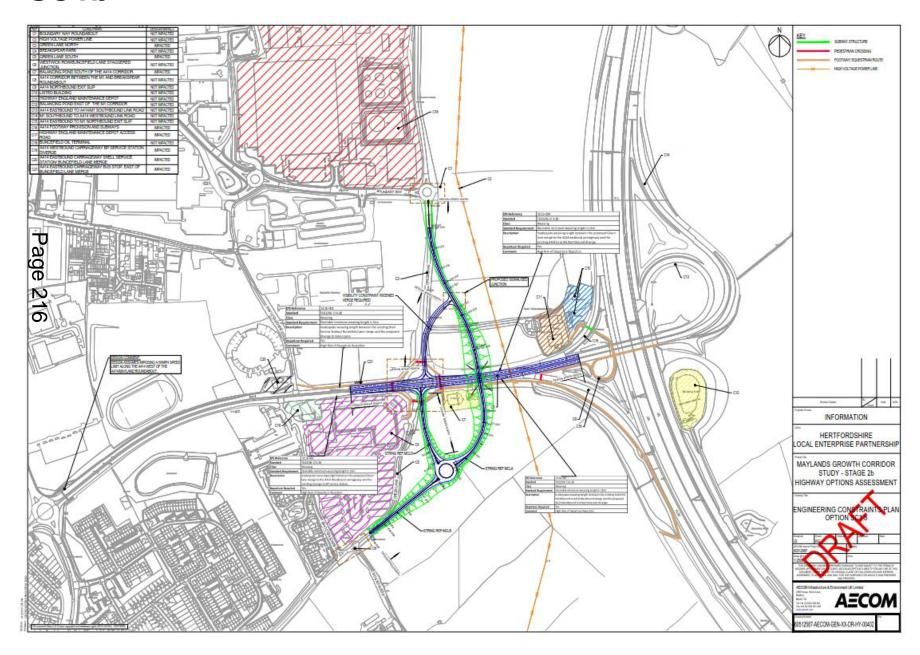
Further considerations

- Bus on-site facilities within East Hemel Hempstead and Spencer's Park Phase 2
- Opportunity for re-casting of bus services across Hemel Hempstead to account for wider growth and change in travel demands
- Opportunity for mini coach/bus interchange facility
 - Emerging proposals for potential cross-county bus rapid transit or tram link broadly along A414 corridor.

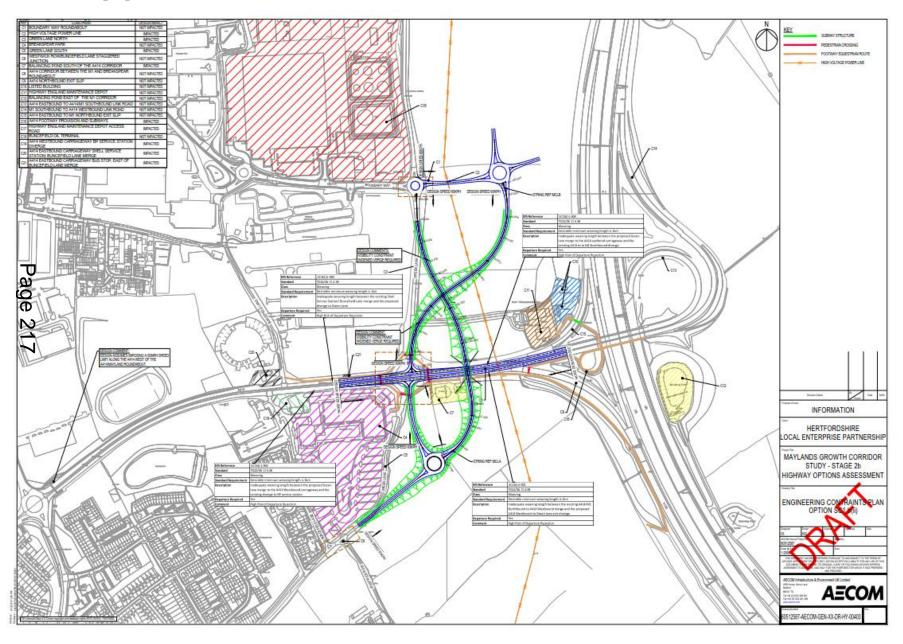


4/SC1 Scheme Option Design

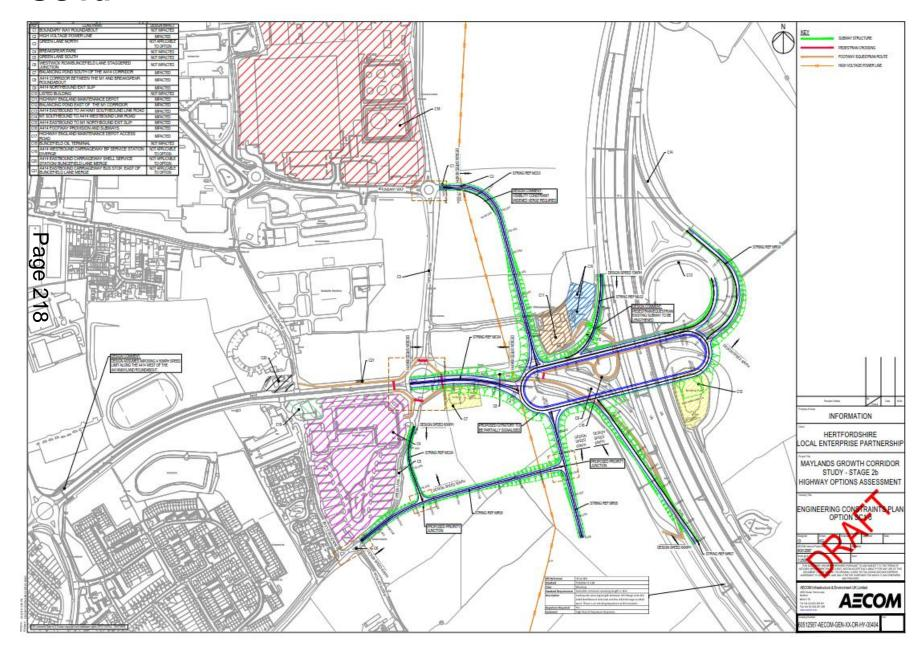
SC₁b



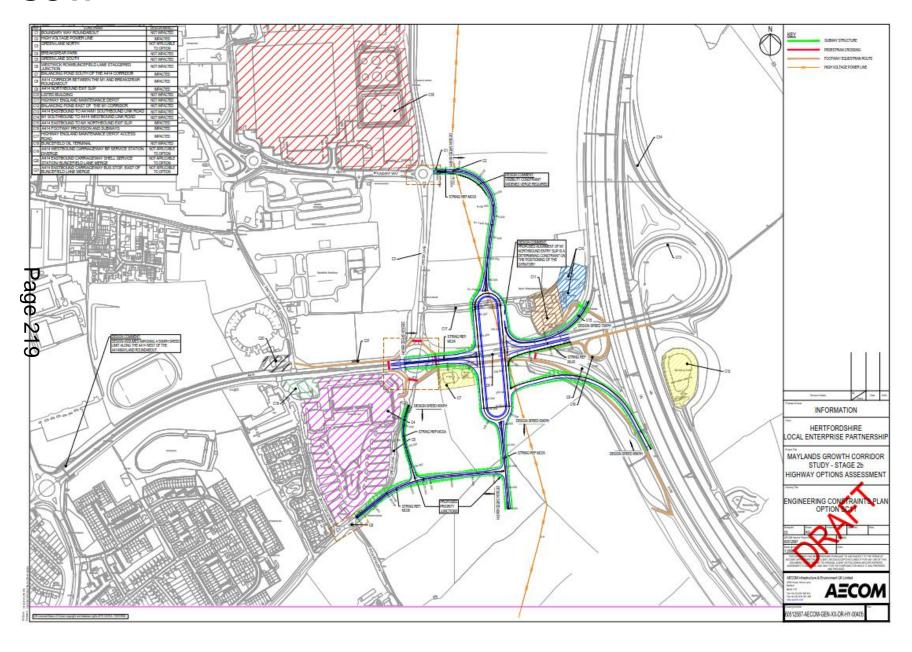
SC1b(ii)




SC1d



SC1f



SC1c – to be designed (awaiting commission)





5/ Paramics Model Enhancement Update

6/ Next Steps

Documents



Stage 0 Preparatory Work

Page 223



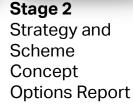
Services &

Options Report

Routing

Maylands Growth Corridor Study Stage 1 Local Model Validation Report

Stage 1 Model Update **LMVR**





Stage 2 SC1&2 Model Sensitivity **Testing Report**



Stage 2 SC3-6 Options Report



Stage 2 SC7 Lorry Parking & **Routing Options** Report



Model Enhancement **LMVR** (Sept 16)



Stage 2

Report

(Sept 16)

Stage 2 SC1 Scheme Scheme **Options Design Concept** Feasibility **Model Testing** Report

(Oct 16)



Stage 3 Scheme Concept Prioritisation & Packaging Report (Nov 16)



Maylands Growth Corridor Study **Prospectus** (Nov 16)

7/ AOB

Next meeting: W/e 4th November

