

St Stephen Parish



Site Reference: STS-01-17	Site Address: HSBC Training Centre, Smug Oak Lane, Bricket Wood AL2 3UE
Parish: St Stephen	Site area (hectares): 64.95
Existing use: Part vacant, residential	and agricultural
_	Open fields or other rural aspects in all directions. oved under application 5/2014/3250 currently under
Relevant Planning History	
new building dwellings and garaging. R	on for the redevelopment of the site to provide up to 129 defurbishment and extension to provide a single dwelling nsted House to provide 8 dwellings; Appeal allowed
	on for the development of Strategic Rail Freight a, distribution buildings and other related floorspace up to

Absolute Constraints			
Ancient Woodland(s)*	No	Registered Parks & Garden(s)*	No
Air Quality Management Area(s)*	No	Ancient Scheduled Monument(s)*	No
Flood Zone 3B*	No	Site of Special Scientific Interest*	No
Local Nature Reserves	No		
	Non-Absolut	e Constraints	
Listed Building(s)*	No	Flood Zone 2*	No
Locally Listed Building(s)*	No	Flood Zone 3*	No
Conservation Area*	No	Source Protection Inner Zone (SPZ1)	Yes
Archeological Sites Subject to Recording Conditions	Yes	Source Protection Outer Zone (SPZ2)	Yes
Archaeological Sites for Local Preservation	No	Source Protection Total Catchment Zone (SPZ3)	Yes
Metropolitan Green Belt*	Yes	Existing Section 41 NERC Habitat Act 2006 (Cat 1)	Yes
Tree Preservation Order(s)	Yes	Existing habitat not currently qualifying under S41 of the NERC Habitat Act 2006 (Cat 2)	Yes
Public Open Space(s)	No	High priority for habitat creation (Cat 3A)	Yes
Local Wildlife Sites	No	Medium priority for habitat creation (Cat 3B)	No
Landscape Character Area(s)	Yes	Lower priority for habitat creation (Cat 3C)	No
Minerals Safeguarding Area(s) - Brick	No	Regionally Important Geological and Geomorphological Sites	No
Minerals Safeguarding Area(s) - Sand and Gravel	Yes		

Constraints shown on constraints map

At this initial stage, the site is considered to be potentially suitable subject to absolute and non-absolute constraints being reasonably mitigated. Evidence base work, including a Green Belt Review, is underway and may change the site suitability in the future.

Availability

Landowner: Private

Site Promoter: PPML Consulting Ltd (Pravin Patel)

Availability Conclusions:

Yes. The site has been put forward through the 'call for sites' process, indicating it is available. Currently no known legal or land ownership issues are associated with the site preventing development from coming forward.

Achievability

Proposed Use: Housing

Estimated Delivery Timescale (housing): 6-25 years

Potential Number Of Homes: 1420

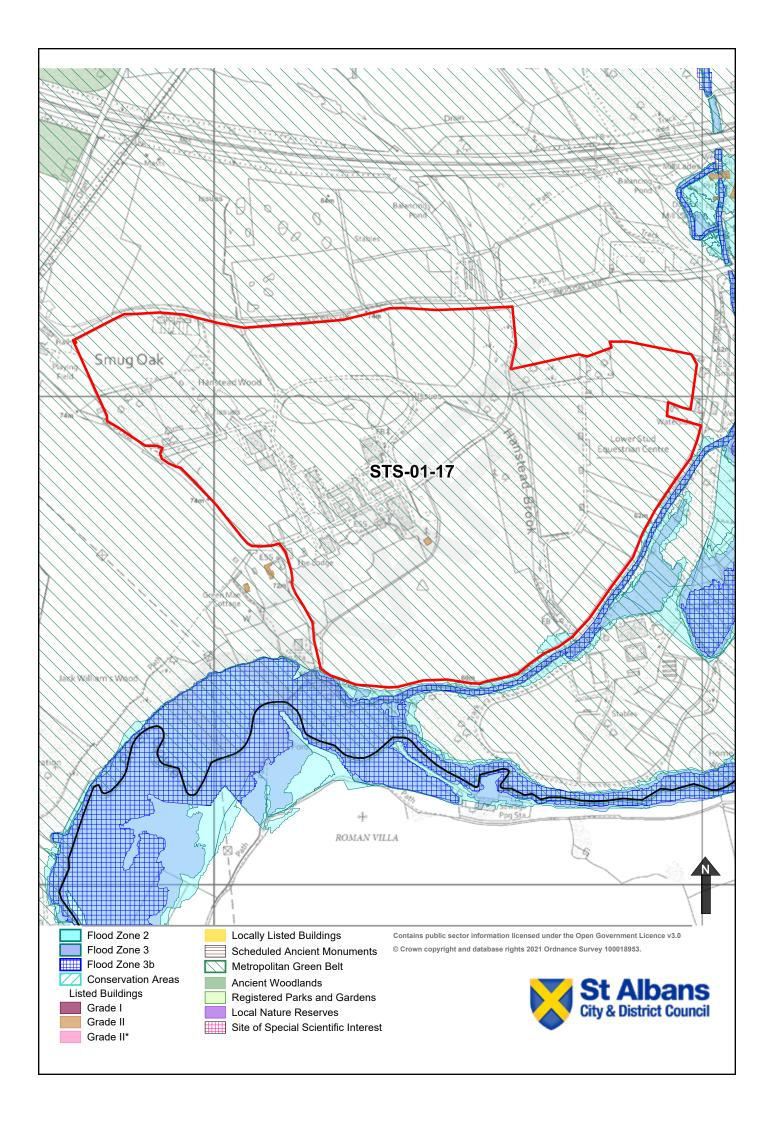
Potential Employment - Land Area (in hectares): N/A

Potential Other Uses - Land Area (in hectares): N/A

Achievability Conclusions:

Yes. Permission Granted for proposed use on adjancent site and therefore it is considered there is a reasonable prospect that the particular type of development can come forward.

Overall Conclusions



Site Reference: STS-01-18	Site Address: Former HSBC Management and Training Centre
Parish: St Stephen	Site area (hectares): 37.65
Existing use: Vacant	
	Open fields or other rural aspects in all directions.129 n 5/2014/3250 currently under construction.
Relevant Planning History	
new building dwellings and garaging. Re	n for the redevelopment of the site to provide up to 129 efurbishment and extension to provide a single dwelling asted House to provide 8 dwellings; Appeal allowed

Absolute Constraints			
Ancient Woodland(s)*	No	Registered Parks & Garden(s)*	No
Air Quality Management Area(s)*	No	Ancient Scheduled Monument(s)*	No
Flood Zone 3B*	No	Site of Special Scientific Interest*	No
Local Nature Reserves	No		
	Non-Absolut	e Constraints	
Listed Building(s)*	Yes	Flood Zone 2*	Yes
Locally Listed Building(s)*	No	Flood Zone 3*	No
Conservation Area*	No	Source Protection Inner Zone (SPZ1)	Yes
Archeological Sites Subject to Recording Conditions	Yes	Source Protection Outer Zone (SPZ2)	Yes
Archaeological Sites for Local Preservation	No	Source Protection Total Catchment Zone (SPZ3)	Yes
Metropolitan Green Belt*	Yes	Existing Section 41 NERC Habitat Act 2006 (Cat 1)	Yes
Tree Preservation Order(s)	Yes	Existing habitat not currently qualifying under S41 of the NERC Habitat Act 2006 (Cat 2)	Yes
Public Open Space(s)	No	High priority for habitat creation (Cat 3A)	Yes
Local Wildlife Sites	Yes	Medium priority for habitat creation (Cat 3B)	No
Landscape Character Area(s)	Yes	Lower priority for habitat creation (Cat 3C)	No
Minerals Safeguarding Area(s) - Brick	No	Regionally Important Geological and Geomorphological Sites	No
Minerals Safeguarding Area(s) - Sand and Gravel	Yes		

Constraints shown on constraints map

At this initial stage, the site is considered to be potentially suitable subject to absolute and non-absolute constraints being reasonably mitigated. Evidence base work, including a Green Belt Review, is underway and may change the site suitability in the future.

Availability

Landowner: Private

Site Promoter: Woolf Bond Planning (Thomas Rumble)

Availability Conclusions:

Yes. The site has been put forward through the 'call for sites' process, indicating it is available. Currently no known legal or land ownership issues are associated with the site preventing development from coming forward.

Achievability

Proposed Use: Housing

Estimated Delivery Timescale (housing): 6-20 years

Potential Number Of Homes: 765

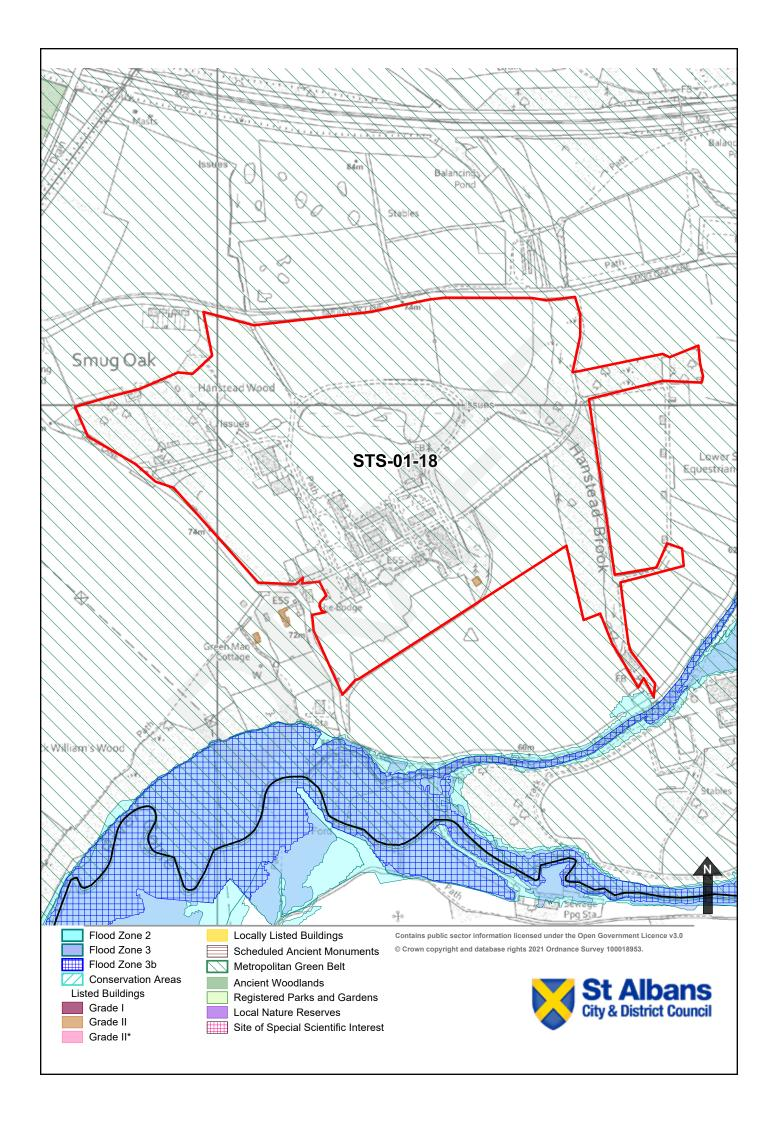
Potential Employment - Land Area (in hectares): N/A

Potential Other Uses - Land Area (in hectares): N/A

Achievability Conclusions:

Yes, at this moment in time there are no known abnormal costs that will affect its viability, such as land contamination. The site is considered to be potentially achievable.

Overall Conclusions



Site Reference: STS-02-18	Site Address: Parcel A & Parcel B HSBC
	Training and Management Centre, Smug Oak
	Lane
Parish: St Stephen	Site area (hectares): 2.64
Existing use: Agricultural	
Existing use: Agricultural	
Character of site and surroundings: C	Open fields or other rural aspects in all directions. Row of
8 semi-detached dwellings to the north-e	
go to the first the second and the s	
Relevant Planning History	
Relevant Flamming motory	
E/2014/22E0 Outline planning application	for the redevelopment of the cite to provide up to 100
	for the redevelopment of the site to provide up to 129
new building dwellings and garaging. Ref	furbishment and extension to provide a single dwelling
	sted House to provide 8 dwellings; Appeal allowed
30/06/2016	rica ricase to provide o arrollingo, rippear allerroa
50/06/2010	

Absolute Constraints			
Ancient Woodland(s)*	No	Registered Parks & Garden(s)*	No
Air Quality Management Area(s)*	No	Ancient Scheduled Monument(s)*	No
Flood Zone 3B*	No	Site of Special Scientific Interest*	No
Local Nature Reserves	No		
	Non-Absolut	e Constraints	
Listed Building(s)*	No	Flood Zone 2*	No
Locally Listed Building(s)*	No	Flood Zone 3*	No
Conservation Area*	No	Source Protection Inner Zone (SPZ1)	Yes
Archeological Sites Subject to Recording Conditions	No	Source Protection Outer Zone (SPZ2)	Yes
Archaeological Sites for Local Preservation	No	Source Protection Total Catchment Zone (SPZ3)	Yes
Metropolitan Green Belt*	Yes	Existing Section 41 NERC Habitat Act 2006 (Cat 1)	No
Tree Preservation Order(s)	Yes	Existing habitat not currently qualifying under S41 of the NERC Habitat Act 2006 (Cat 2)	Yes
Public Open Space(s)	No	High priority for habitat creation (Cat 3A)	Yes
Local Wildlife Sites	No	Medium priority for habitat creation (Cat 3B)	No
Landscape Character Area(s)	Yes	Lower priority for habitat creation (Cat 3C)	No
Minerals Safeguarding Area(s) - Brick	No	Regionally Important Geological and Geomorphological Sites	No
Minerals Safeguarding Area(s) - Sand and Gravel	Yes		

^{*} Constraints shown on constraints map

At this initial stage, the site is considered to be potentially suitable subject to absolute and non-absolute constraints being reasonably mitigated. Evidence base work, including a Green Belt Review, is underway and may change the site suitability in the future.

<u>Availability</u>

Landowner: Private

Site Promoter: PPML Consulting Ltd (Pravin Patel)

Availability Conclusions:

Yes. The site has been put forward through the 'call for sites' process, indicating it is available. Currently no known legal or land ownership issues are associated with the site preventing development from coming forward.

Achievability

Proposed Use: Housing

Estimated Delivery Timescale (housing): 1-10 years

Potential Number Of Homes: 65

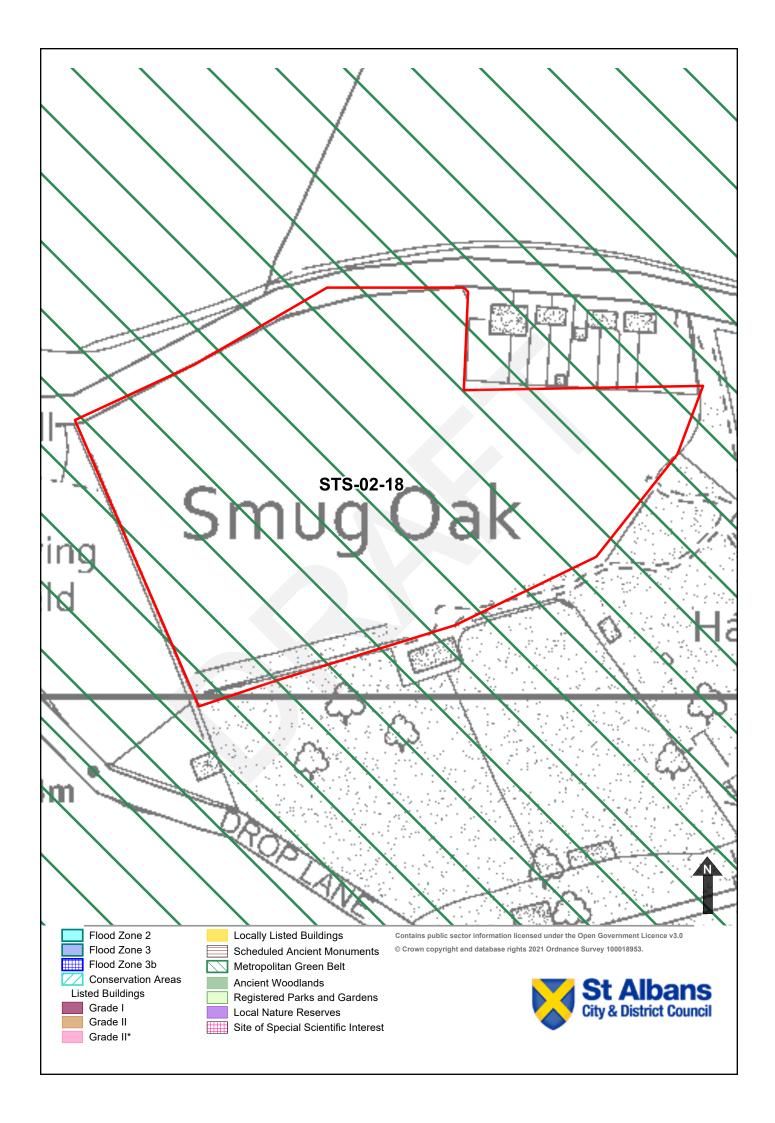
Potential Employment - Land Area (in hectares): N/A

Potential Other Uses - Land Area (in hectares): N/A

Achievability Conclusions:

Yes, at this moment in time there are no known abnormal costs that will affect its viability, such as land contamination. The site is considered to be potentially achievable.

Overall Conclusions



Site Reference: STS-02-21	Site Address: Parcels A and B, HSBC Training Centre, Smug Oak Lane (Parcel B)
Parish: St Stephen	Site area (hectares): 2.53
Existing use: Agricultural	I
Character of site and surroundings: 8 semi-detached dwellings to the north-	Open fields or other rural aspects in all directions. Row of east corner of the site.
Relevant Planning History	
new building dwellings and garaging. Re	n for the redevelopment of the site to provide up to 129 efurbishment and extension to provide a single dwelling asted House to provide 8 dwellings; Appeal allowed

Absolute Constraints			
Ancient Woodland(s)*	No	Registered Parks & Garden(s)*	No
Air Quality Management Area(s)*	No	Ancient Scheduled Monument(s)*	No
Flood Zone 3B*	No	Site of Special Scientific Interest*	No
Local Nature Reserves	No		
	Non-Absolut	e Constraints	
Listed Building(s)*	No	Flood Zone 2*	No
Locally Listed Building(s)*	No	Flood Zone 3*	No
Conservation Area*	No	Source Protection Inner Zone (SPZ1)	Yes
Archeological Sites Subject to Recording Conditions	No	Source Protection Outer Zone (SPZ2)	Yes
Archaeological Sites for Local Preservation	No	Source Protection Total Catchment Zone (SPZ3)	Yes
Metropolitan Green Belt*	Yes	Existing Section 41 NERC Habitat Act 2006 (Cat 1)	No
Tree Preservation Order(s)	Yes	Existing habitat not currently qualifying under S41 of the NERC Habitat Act 2006 (Cat 2)	Yes
Public Open Space(s)	No	High priority for habitat creation (Cat 3A)	Yes
Local Wildlife Sites	No	Medium priority for habitat creation (Cat 3B)	No
Landscape Character Area(s)	Yes	Lower priority for habitat creation (Cat 3C)	No
Minerals Safeguarding Area(s) - Brick	No	Regionally Important Geological and Geomorphological Sites	No
Minerals Safeguarding Area(s) - Sand and Gravel	Yes		

^{*} Constraints shown on constraints map

At this initial stage, the site is considered to be potentially suitable subject to absolute and non-absolute constraints being reasonably mitigated. Evidence base work, including a Green Belt Review, is underway and may change the site suitability in the future.

<u>Availability</u>

Landowner: Private

Site Promoter: Arrow Planning (Robert Harrison)

Availability Conclusions:

Yes. The site has been put forward through the 'call for sites' process, indicating it is available. Currently no known legal or land ownership issues are associated with the site preventing development from coming forward.

Achievability

Proposed Use: Housing

Estimated Delivery Timescale (housing): 1-10 years

Potential Number Of Homes: 65

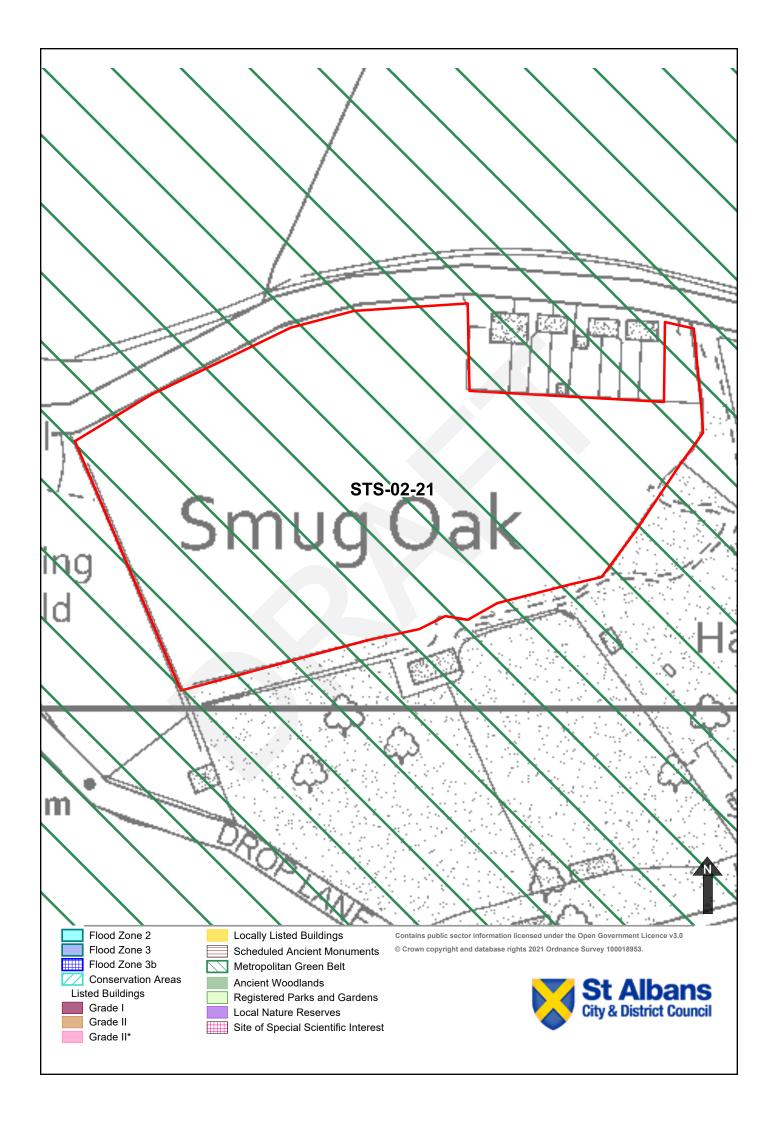
Potential Employment - Land Area (in hectares): N/A

Potential Other Uses - Land Area (in hectares): N/A

Achievability Conclusions:

Yes, at this moment in time there are no known abnormal costs that will affect its viability, such as land contamination. The site is considered to be potentially achievable.

Overall Conclusions



	Site Address: Burston Garden Centre,
	Hertfordshire Fisheries, Burston Nurseries
Parish: St Stephen	Site area (hectares): 15.51
Existing use: Retail / Storage and Distrib Horticulture/Vacant	pution / Offices / Residential Units / Commercial
boundary. In all other directions the site a and south east are densely wooded areas closest residential properties are on Mayf	ne North Orbital Road runs alongside the site's northern buts open Green Belt countryside. To the north east is (the latter is Birch Wood, a county wildlife site). The lower Road, to the north of the site. The site (as put Burston Manor buildings in the centre of the site.
Relevant Planning History	
oungalows and apartments; Appeal Dismi	comprising a 64 bedroom care home, 125 assisted living ssed 09/01/2020

Absolute Constraints			
Ancient Woodland(s)*	No	Registered Parks & Garden(s)*	No
Air Quality Management Area(s)*	No	Ancient Scheduled Monument(s)*	No
Flood Zone 3B*	No	Site of Special Scientific Interest*	No
Local Nature Reserves	No		
	Non-Absolut	e Constraints	
Listed Building(s)*	No	Flood Zone 2*	No
Locally Listed Building(s)*	No	Flood Zone 3*	No
Conservation Area*	No	Source Protection Inner Zone (SPZ1)	No
Archeological Sites Subject to Recording Conditions	Yes	Source Protection Outer Zone (SPZ2)	Yes
Archaeological Sites for Local Preservation	No	Source Protection Total Catchment Zone (SPZ3)	Yes
Metropolitan Green Belt*	Yes	Existing Section 41 NERC Habitat Act 2006 (Cat 1)	Yes
Tree Preservation Order(s)	No	Existing habitat not currently qualifying under S41 of the NERC Habitat Act 2006 (Cat 2)	No
Public Open Space(s)	No	High priority for habitat creation (Cat 3A)	Yes
Local Wildlife Sites	Yes	Medium priority for habitat creation (Cat 3B)	Yes
Landscape Character Area(s)	Yes	Lower priority for habitat creation (Cat 3C)	No
Minerals Safeguarding Area(s) - Brick	No	Regionally Important Geological and Geomorphological Sites	No
Minerals Safeguarding Area(s) - Sand and Gravel	Yes		

^{*} Constraints shown on constraints map

At this initial stage, the site is considered to be potentially suitable subject to absolute and non-absolute constraints being reasonably mitigated. Evidence base work, including a Green Belt Review, is underway and may change the site suitability in the future.

<u>Availability</u>

Landowner: Private

Site Promoter: Bidwells (Derek Bromley)

Availability Conclusions:

Yes. The site has been put forward through the 'call for sites' process, indicating it is available. Currently no known legal or land ownership issues are associated with the site preventing development from coming forward.

Achievability

Proposed Use: Housing

Estimated Delivery Timescale (housing): 1-15 years

Potential Number Of Homes: 375

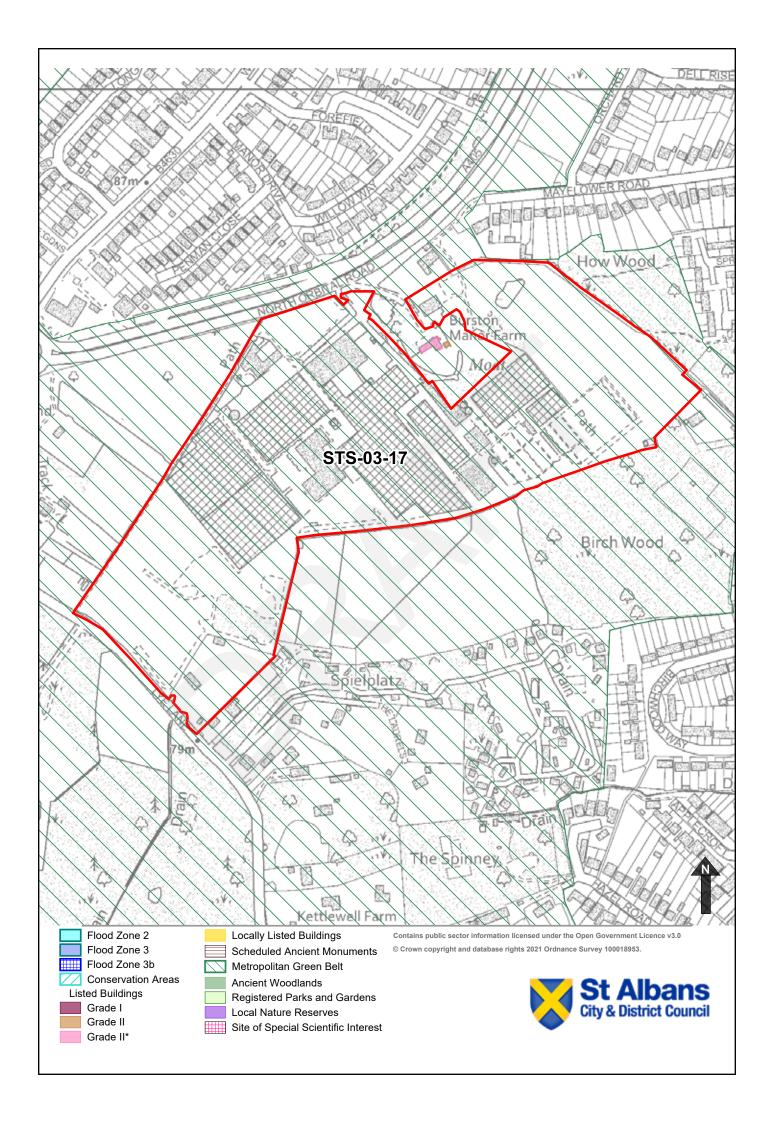
Potential Employment - Land Area (in hectares): N/A

Potential Other Uses - Land Area (in hectares): N/A

Achievability Conclusions:

Yes, at this moment in time there are no known abnormal costs that will affect its viability, such as land contamination. The site is considered to be potentially achievable.

Overall Conclusions



Site Reference: STS-04-21	Site Address: Land at Burston Nurseries
Parish: St Stephen	Site area (hectares): 27.30
Existing use: Commercial / Residential / Vaca	ent Land
boundary. In all other directions the site abuts and south east are densely wooded areas (the	orth Orbital Road runs alongside the site's northern open Green Belt countryside. To the north east e latter is Birch Wood, a county wildlife site). The r Road, to the north of the site. The site includes se site.
Relevant Planning History	
5/2019/2429 New retirement community compr bungalows and apartments; Decision Declined	rising a 62 bedroom care home, 122 assisted living to determine Decision Date: 15/10/2019
5/2018/1324 New retirement community compoungalows and apartments; Appeal Dismissed	rising a 64 bedroom care home, 125 assisted living 09/01/2020
5/2015/0722, Hotel with 150 bedrooms, conference	ence and function centre, Approved 22/08/2016

Absolute Constraints			
Ancient Woodland(s)*	No	Registered Parks & Garden(s)*	No
Air Quality Management Area(s)*	No	Ancient Scheduled Monument(s)*	No
Flood Zone 3B*	No	Site of Special Scientific Interest*	No
Local Nature Reserves	No		
	Non-Absolut	e Constraints	
Listed Building(s)*	Yes	Flood Zone 2*	No
Locally Listed Building(s)*	No	Flood Zone 3*	No
Conservation Area*	No	Source Protection Inner Zone (SPZ1)	No
Archeological Sites Subject to Recording Conditions	Yes	Source Protection Outer Zone (SPZ2)	Yes
Archaeological Sites for Local Preservation	No	Source Protection Total Catchment Zone (SPZ3)	Yes
Metropolitan Green Belt*	Yes	Existing Section 41 NERC Habitat Act 2006 (Cat 1)	Yes
Tree Preservation Order(s)	Yes	Existing habitat not currently qualifying under S41 of the NERC Habitat Act 2006 (Cat 2)	No
Public Open Space(s)	No	High priority for habitat creation (Cat 3A)	Yes
Local Wildlife Sites	Yes	Medium priority for habitat creation (Cat 3B)	Yes
Landscape Character Area(s)	Yes	Lower priority for habitat creation (Cat 3C)	No
Minerals Safeguarding Area(s) - Brick	No	Regionally Important Geological and Geomorphological Sites	No
Minerals Safeguarding Area(s) - Sand and Gravel	Yes		

^{*} Constraints shown on constraints map

At this initial stage, the site is considered to be potentially suitable subject to absolute and non-absolute constraints being reasonably mitigated. Evidence base work, including a Green Belt Review, is underway and may change the site suitability in the future.

Availability

Landowner: Private

Site Promoter: DLA Town Planning (Simon Andrews)

Availability Conclusions:

Yes. The site has been put forward through the 'call for sites' process, indicating it is available. Currently no known legal or land ownership issues are associated with the site preventing development from coming forward.

Achievability

Proposed Use: Housing: Market, Care Homes Social Care, Employment: Offices; Leisure Facilities: Hotel, Gym, Pool, Retail, Biodiversity Offsetting, Green Belt Compensatory, Tree Planting

Estimated Delivery Timescale (housing): 6-20 years

Potential Number Of Homes: 655

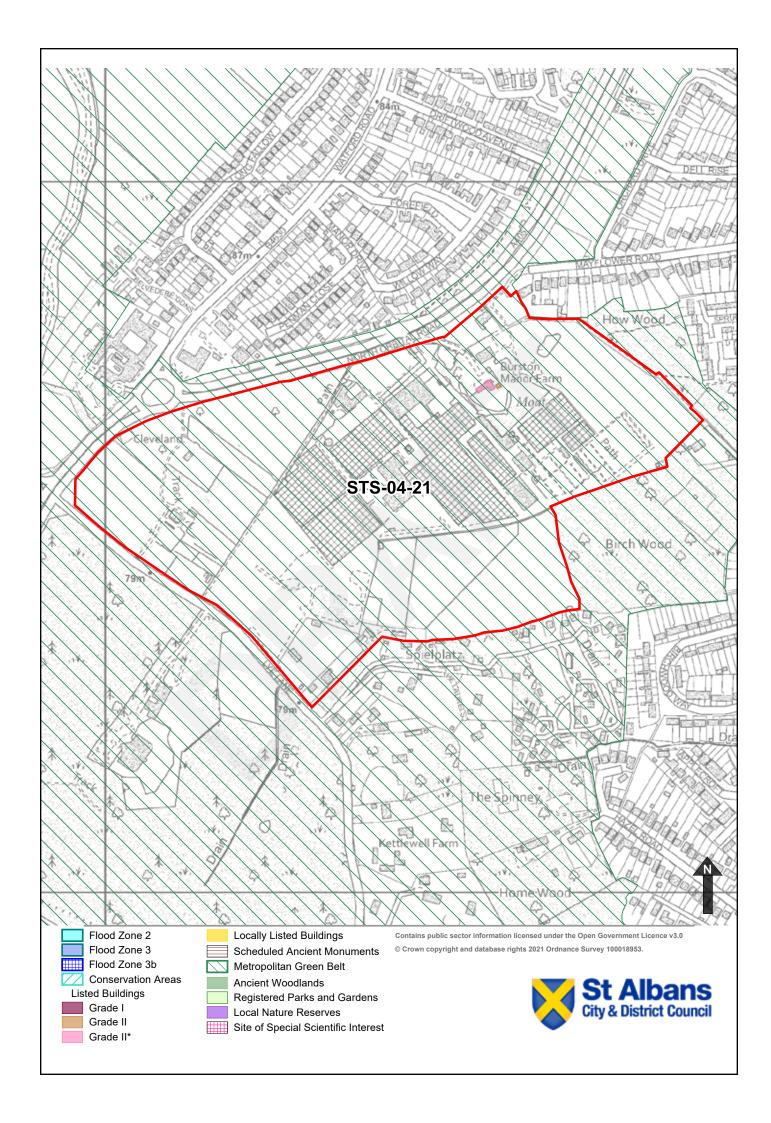
Potential Employment - Land Area (in hectares): Not specified

Potential Other Uses - Land Area (in hectares): Not specified

Achievability Conclusions:

Yes, at this moment in time there are no known abnormal costs that will affect its viability, such as land contamination. The site is considered to be potentially achievable.

Overall Conclusions



Site Reference: STS-06-21	Site Address: Land rear of Burston Garden Centre
Parish: St Stephen	Site area (hectares): 5.94

Existing use: Horticulture (Vacant)

Character of site and surroundings: The North Orbital Road runs alongside the site's northern boundary. To the west of the site various commercial uses (Burston nurseries, Hertfordshire Fisheries) – retail, storage and horticulture adjoin. To the south east are densely wooded areas (the latter is Birch Wood, a county wildlife site). The closest residential properties are on Mayflower Road, to the north of the site. The site excludes the Burston Manor buildings in the centre of the site.

Relevant Planning History

5/2011/1963, Deemed application, on appeal, against an Enforcement Notice for the siting of five caravans for seasonal workers; Appeal Allowed (Enforcement Notice Quashed) 30/01/2012

5/2010/0581, Extension to existing garden centre to create larger kitchen and restaurant (resubmission following refusal of 5/2009/2182); Approved 05/05/2010

5/2007/1145, Certificate of Lawfulness (existing) - Use of land and buildings for commercial storage (Class B8); Approved (appeal allowed) 05/12/2008

5/2006/1788, Use for Class B8 (Storage) purposes ancillary to Garden Centre; Approved 28/09/2006

5/1990/1694, County Matter – Importation of land fill materials for raising land and landscaping; Approved (Objection) 25/10/1990

5/1987/1655, Erection of glasshouse; Approved 30/10/1987

5/1987/0264, 20 cat houses; Approved 07/04/1987

5/1980/1158, 2 bedroom bungalow (details following outline 5/701/77); Approved 17/11/1980

5/1977/1092, Development of part of site to form Garden Centre; Approved 13/01/1978

Absolute Constraints			
Ancient Woodland(s)*	No	Registered Parks & Garden(s)*	No
Air Quality Management Area(s)*	No	Ancient Scheduled Monument(s)*	No
Flood Zone 3B*	No	Site of Special Scientific Interest*	No
Local Nature Reserves	No		
	Non-Absolut	e Constraints	
Listed Building(s)*	No	Flood Zone 2*	No
Locally Listed Building(s)*	No	Flood Zone 3*	No
Conservation Area*	No	Source Protection Inner Zone (SPZ1)	No
Archeological Sites Subject to Recording Conditions	Yes	Source Protection Outer Zone (SPZ2)	Yes
Archaeological Sites for Local Preservation	No	Source Protection Total Catchment Zone (SPZ3)	Yes
Metropolitan Green Belt*	Yes	Existing Section 41 NERC Habitat Act 2006 (Cat 1)	Yes
Tree Preservation Order(s)	No	Existing habitat not currently qualifying under S41 of the NERC Habitat Act 2006 (Cat 2)	No
Public Open Space(s)	No	High priority for habitat creation (Cat 3A)	Yes
Local Wildlife Sites	Yes	Medium priority for habitat creation (Cat 3B)	Yes
Landscape Character Area(s)	Yes	Lower priority for habitat creation (Cat 3C)	No
Minerals Safeguarding Area(s) - Brick	No	Regionally Important Geological and Geomorphological Sites	No
Minerals Safeguarding Area(s) - Sand and Gravel	Yes		

^{*} Constraints shown on constraints map

At this initial stage, the site is considered to be potentially suitable subject to absolute and non-absolute constraints being reasonably mitigated. Evidence base work, including a Green Belt Review, is underway and may change the site suitability in the future.

Availability

Landowner: Private

Site Promoter: DPV Consult Ltd (David Phillips)

Availability Conclusions:

Yes. The site has been put forward through the 'call for sites' process, indicating it is available. Currently no known legal or land ownership issues are associated with the site preventing development from coming forward.

Achievability

Proposed Use: Housing: Retirement Village

Estimated Delivery Timescale (housing): 1-10 years

Potential Number Of Homes: 145

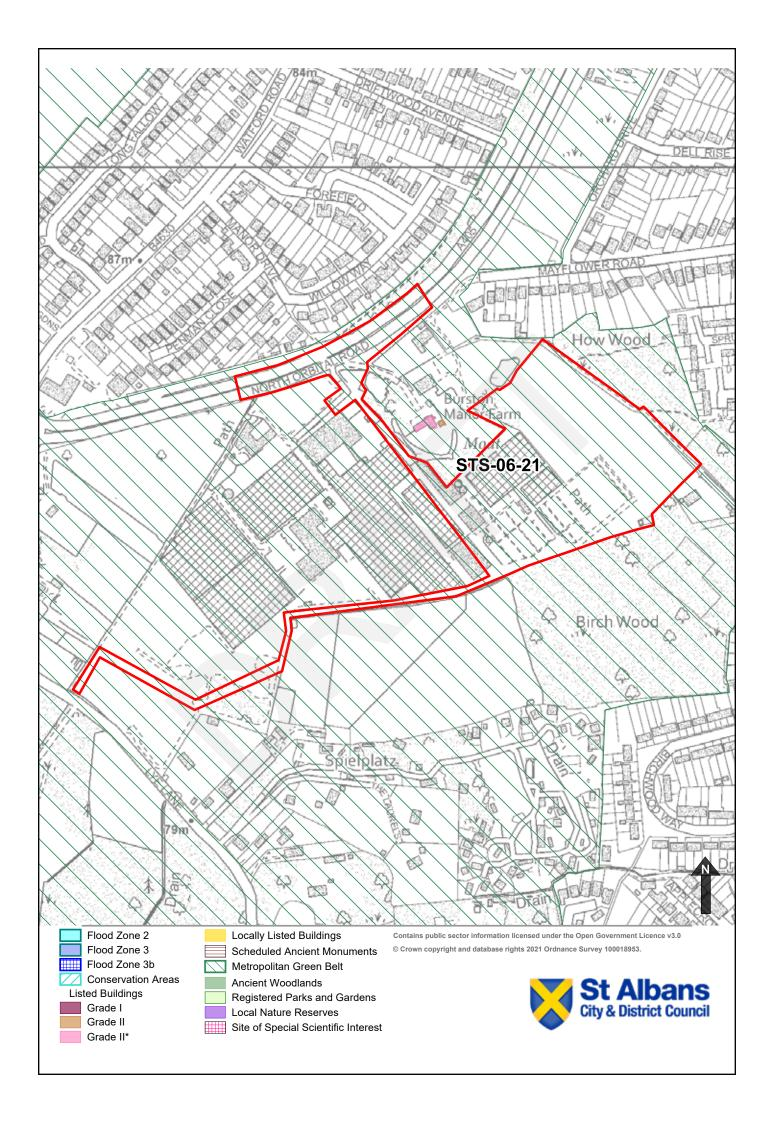
Potential Employment - Land Area (in hectares): N/A

Potential Other Uses - Land Area (in hectares): N/A

Achievability Conclusions:

Yes, at this moment in time there are no known abnormal costs that will affect its viability, such as land contamination. The site is considered to be potentially achievable.

Overall Conclusions



Site Reference: STS-07-18	Site Address: Land to the Rear of Burston Garden Centre, St Albans
Parish: St Stephen	Site area (hectares): 3.87

Existing use: Garden Centre

Character of site and surroundings: Burston Manor is located to the north of the site. To the west of the site various commercial uses (Burston nurseries, Hertfordshire Fisheries) – retail, storage and horticulture adjoin. To the south east are densely wooded areas (the latter is Birch Wood, a county wildlife site). The closest residential properties are on Mayflower Road, to the north of the site.

Relevant Planning History

5/1997/0071, Change of use from Class C3 to Class C2 (dwelling as 7-bed care home); Approved 25/03/1997

5/1995/0496, Glasshouse; Approved 31/05/1995

5/1987/1655, Erection of glasshouse; Approved 30/10/1987

5/1987/0264, 20 cat houses; Approved 07/04/1987

Absolute Constraints			
Ancient Woodland(s)*	No	Registered Parks & Garden(s)*	No
Air Quality Management Area(s)*	No	Ancient Scheduled Monument(s)*	No
Flood Zone 3B*	No	Site of Special Scientific Interest*	No
Local Nature Reserves	No		
	Non-Absolut	e Constraints	
Listed Building(s)*	No	Flood Zone 2*	No
Locally Listed Building(s)*	No	Flood Zone 3*	No
Conservation Area*	No	Source Protection Inner Zone (SPZ1)	No
Archeological Sites Subject to Recording Conditions	Yes	Source Protection Outer Zone (SPZ2)	Yes
Archaeological Sites for Local Preservation	No	Source Protection Total Catchment Zone (SPZ3)	Yes
Metropolitan Green Belt*	Yes	Existing Section 41 NERC Habitat Act 2006 (Cat 1)	Yes
Tree Preservation Order(s)	No	Existing habitat not currently qualifying under S41 of the NERC Habitat Act 2006 (Cat 2)	No
Public Open Space(s)	No	High priority for habitat creation (Cat 3A)	Yes
Local Wildlife Sites	Yes	Medium priority for habitat creation (Cat 3B)	No
Landscape Character Area(s)	Yes	Lower priority for habitat creation (Cat 3C)	No
Minerals Safeguarding Area(s) - Brick	No	Regionally Important Geological and Geomorphological Sites	No
Minerals Safeguarding Area(s) - Sand and Gravel	Yes		

Constraints shown on constraints map

At this initial stage, the site is considered to be potentially suitable subject to absolute and non-absolute constraints being reasonably mitigated. Evidence base work, including a Green Belt Review, is underway and may change the site suitability in the future.

Availability

Landowner: Private

Site Promoter: Strutt & Parker (Adrian Kearley)

Availability Conclusions:

Yes. The site has been put forward through the 'call for sites' process, indicating it is available. Currently no known legal or land ownership issues are associated with the site preventing development from coming forward.

Achievability

Proposed Use: Housing: Retirement Village

Estimated Delivery Timescale (housing): 1-10 years

Potential Number Of Homes: 95

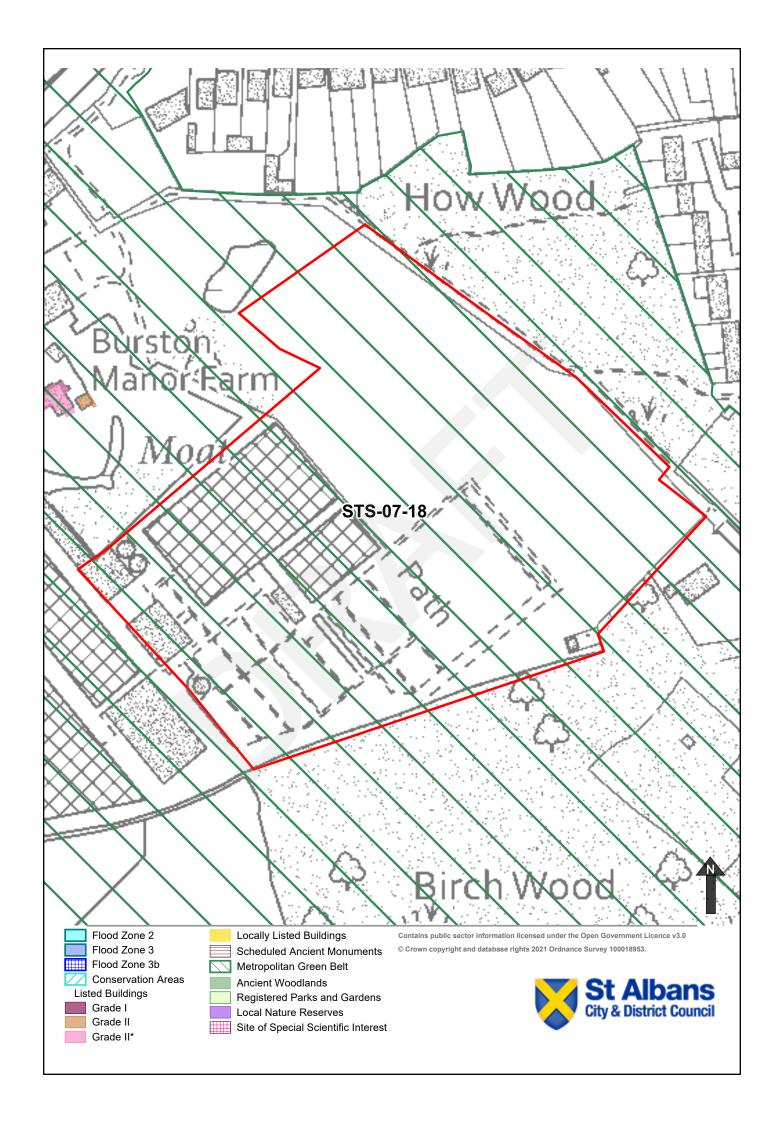
Potential Employment - Land Area (in hectares): N/A

Potential Other Uses - Land Area (in hectares): N/A

Achievability Conclusions:

Yes, at this moment in time there are no known abnormal costs that will affect its viability, such as land contamination. The site is considered to be potentially achievable.

Overall Conclusions



Site Reference: STS-08-21	Site Address: Land at Frogmore Vicarage
Parish: St Stephen	Site area (hectares): 1.06
Existing use: Scrub Land / Residential / Sub	ostation
Character of site and surroundings: Radle Residential dwellings are located along the s to the north. Open fields are located to east o	outh west boundary. Holy Trinity Church is located
Relevant Planning History	
No Relevant Planning History.	

Absolute Constraints			
Ancient Woodland(s)*	No	Registered Parks & Garden(s)*	No
Air Quality Management Area(s)*	No	Ancient Scheduled Monument(s)*	No
Flood Zone 3B*	No	Site of Special Scientific Interest*	No
Local Nature Reserves	No		
	Non-Absolut	e Constraints	
Listed Building(s)*	No	Flood Zone 2*	No
Locally Listed Building(s)*	No	Flood Zone 3*	No
Conservation Area*	Yes	Source Protection Inner Zone (SPZ1)	No
Archeological Sites Subject to Recording Conditions	No	Source Protection Outer Zone (SPZ2)	Yes
Archaeological Sites for Local Preservation	No	Source Protection Total Catchment Zone (SPZ3)	Yes
Metropolitan Green Belt*	Yes	Existing Section 41 NERC Habitat Act 2006 (Cat 1)	No
Tree Preservation Order(s)	Yes	Existing habitat not currently qualifying under S41 of the NERC Habitat Act 2006 (Cat 2)	No
Public Open Space(s)	No	High priority for habitat creation (Cat 3A)	Yes
Local Wildlife Sites	Yes	Medium priority for habitat creation (Cat 3B)	No
Landscape Character Area(s)	Yes	Lower priority for habitat creation (Cat 3C)	No
Minerals Safeguarding Area(s) - Brick	No	Regionally Important Geological and Geomorphological Sites	No
Minerals Safeguarding Area(s) - Sand and Gravel	Yes		

^{*} Constraints shown on constraints map

At this initial stage, the site is considered to be potentially suitable subject to absolute and non-absolute constraints being reasonably mitigated. Evidence base work, including a Green Belt Review, is underway and may change the site suitability in the future.

<u>Availability</u>

Landowner: Private

Site Promoter: Bidwells (Suzi Green)

Availability Conclusions:

Yes. The site has been put forward through the 'call for sites' process, indicating it is available. Currently no known legal or land ownership issues are associated with the site preventing development from coming forward.

Achievability

Proposed Use: Housing

Estimated Delivery Timescale (housing): 1-5 years. (Delivery is subject to the site promoter providing evidence that the site will come forward in the first five years of the Local Plan. This evidence will need to respond to the definition of deliverable and evidence required to prove deliverability as set out in the NPPF and PPG).

Potential Number Of Homes: 40

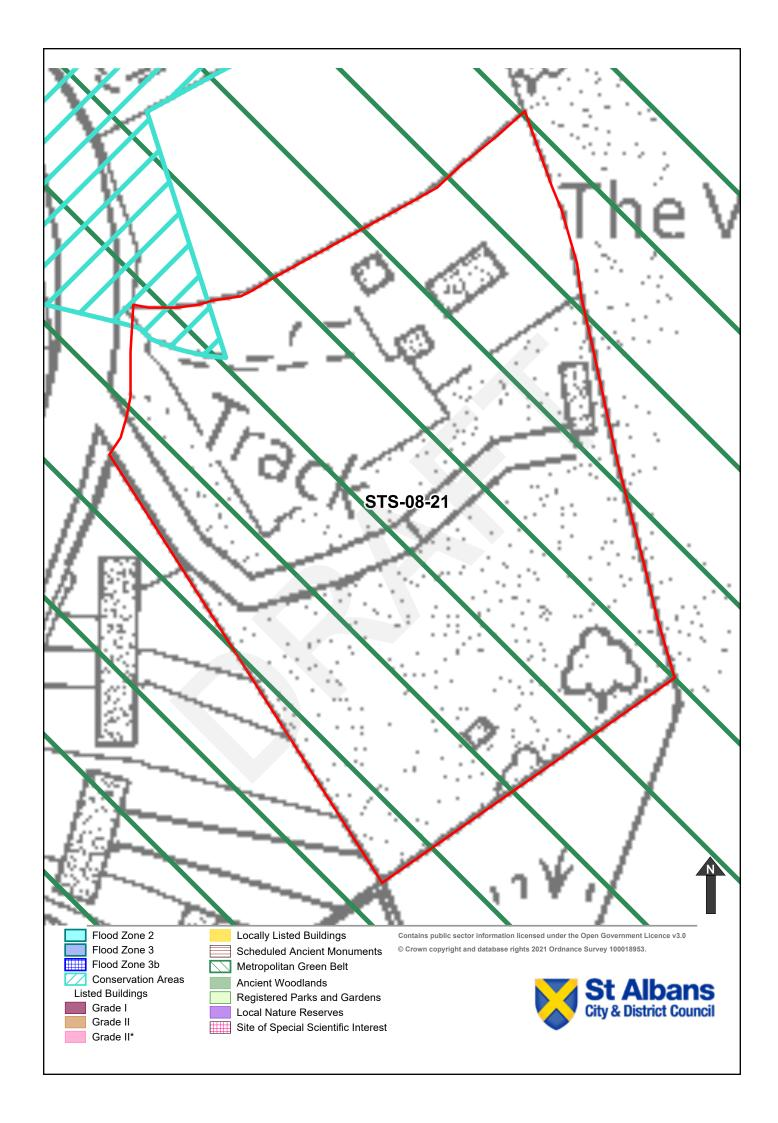
Potential Employment - Land Area (in hectares): N/A

Potential Other Uses - Land Area (in hectares): N/A

Achievability Conclusions:

Yes, at this moment in time there are no known abnormal costs that will affect its viability, such as land contamination. The site is considered to be potentially achievable.

Overall Conclusions



Site Reference: STS-09-18	Site Address: Land adjacent to No 2 Radlett Road, Frogmore
Parish: St Stephen	Site area (hectares): 0.14
Existing use: Vacant	
dwellings are located both to the north	Radlett Road is located to the east of the site. Residential and south of the site. Holy Trinity Church is located to the vest of the site, with a wildlife site beyond.
Relevant Planning History	
5/2019/0223, Construction of three, thre	ee bedroom terraced houses; Approved 18/04/2019

Absolute Constraints			
Ancient Woodland(s)*	No	Registered Parks & Garden(s)*	No
Air Quality Management Area(s)*	No	Ancient Scheduled Monument(s)*	No
Flood Zone 3B*	Yes	Site of Special Scientific Interest*	No
Local Nature Reserves	No		
	Non-Absolut	e Constraints	
Listed Building(s)*	No	Flood Zone 2*	Yes
Locally Listed Building(s)*	No	Flood Zone 3*	Yes
Conservation Area*	No	Source Protection Inner Zone (SPZ1)	No
Archeological Sites Subject to Recording Conditions	No	Source Protection Outer Zone (SPZ2)	Yes
Archaeological Sites for Local Preservation	No	Source Protection Total Catchment Zone (SPZ3)	Yes
Metropolitan Green Belt*	Yes	Existing Section 41 NERC Habitat Act 2006 (Cat 1)	No
Tree Preservation Order(s)	No	Existing habitat not currently qualifying under S41 of the NERC Habitat Act 2006 (Cat 2)	No
Public Open Space(s)	No	High priority for habitat creation (Cat 3A)	Yes
Local Wildlife Sites	No	Medium priority for habitat creation (Cat 3B)	No
Landscape Character Area(s)	Yes	Lower priority for habitat creation (Cat 3C)	No
Minerals Safeguarding Area(s) - Brick	No	Regionally Important Geological and Geomorphological Sites	No
Minerals Safeguarding Area(s) - Sand and Gravel	Yes		

^{*} Constraints shown on constraints map

The site is not suitable. The site is of insufficient size to provide a capacity for five or more dwellings.

Availability

Landowner: Private

Site Promoter: DLA Town Planning (Simon Andrews)

Availability Conclusions:

N/A

Achievability

Proposed Use: Housing

Estimated Delivery Timescale (housing): N/A

Potential Number Of Homes: 4

Potential Employment - Land Area (in hectares): N/A

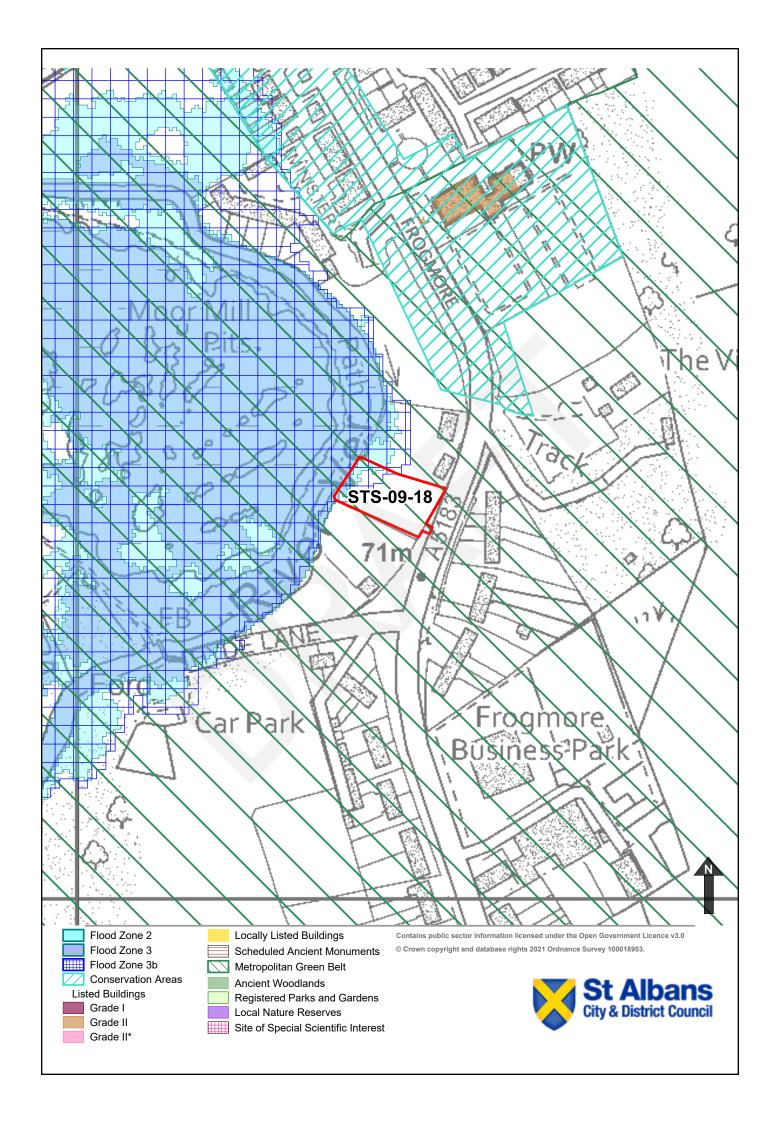
Potential Other Uses - Land Area (in hectares): N/A

Achievability Conclusions:

N/A

Overall Conclusions

The site is not being progressed as it is not considered suitable.



Site Reference: STS-10-21	Site Address: Land at Chiswell Green Lane
Parish: St Stephen	Site area (hectares): 13.92
Existing use: Grazing Land / Livery Yard	d / Residential / Storage
suburban residence. Open fields to the I	East boundary, and part of the south boundary has north, over Chiswell Green Lane. A vacant site, te to the west. A small wood is located in the centre, but
Relevant Planning History	
No Relevant Planning History.	

Absolute Constraints			
Ancient Woodland(s)*	No	Registered Parks & Garden(s)*	No
Air Quality Management Area(s)*	No	Ancient Scheduled Monument(s)*	No
Flood Zone 3B*	No	Site of Special Scientific Interest*	No
Local Nature Reserves	No		
	Non-Absolut	e Constraints	
Listed Building(s)*	No	Flood Zone 2*	No
Locally Listed Building(s)*	No	Flood Zone 3*	No
Conservation Area*	No	Source Protection Inner Zone (SPZ1)	No
Archeological Sites Subject to Recording Conditions	No	Source Protection Outer Zone (SPZ2)	Yes
Archaeological Sites for Local Preservation	No	Source Protection Total Catchment Zone (SPZ3)	Yes
Metropolitan Green Belt*	Yes	Existing Section 41 NERC Habitat Act 2006 (Cat 1)	Yes
Tree Preservation Order(s)	Yes	Existing habitat not currently qualifying under S41 of the NERC Habitat Act 2006 (Cat 2)	Yes
Public Open Space(s)	No	High priority for habitat creation (Cat 3A)	Yes
Local Wildlife Sites	No	Medium priority for habitat creation (Cat 3B)	Yes
Landscape Character Area(s)	Yes	Lower priority for habitat creation (Cat 3C)	No
Minerals Safeguarding Area(s) - Brick	No	Regionally Important Geological and Geomorphological Sites	No
Minerals Safeguarding Area(s) - Sand and Gravel	Yes		

Constraints shown on constraints map

At this initial stage, the site is considered to be potentially suitable subject to absolute and non-absolute constraints being reasonably mitigated. Evidence base work, including a Green Belt Review, is underway and may change the site suitability in the future.

Availability

Landowner: Private

Site Promoter: JB Planning Associates / Barton Willmore LLP

Availability Conclusions:

Yes. The site has been put forward through the 'call for sites' process, indicating it is available. Currently no known legal or land ownership issues are associated with the site preventing development from coming forward.

Achievability

Proposed Use: Housing, Education: Primary School

Estimated Delivery Timescale (housing): 1-15 years

Potential Number Of Homes: 335

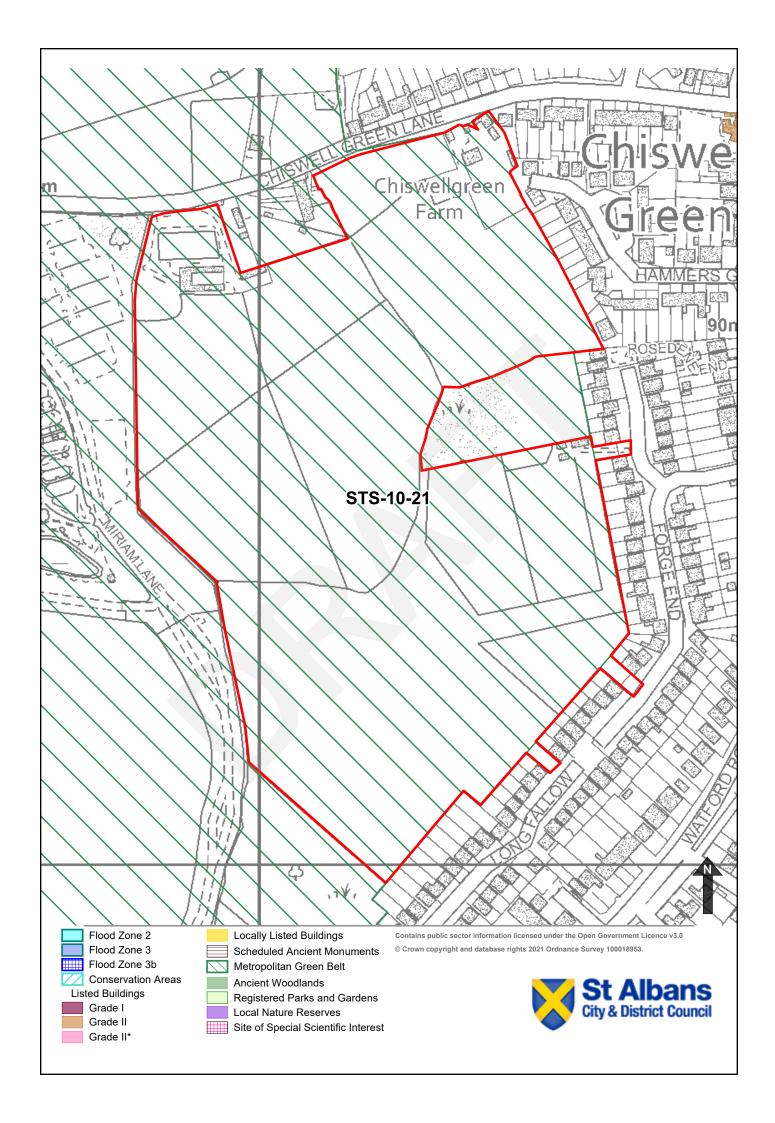
Potential Employment - Land Area (in hectares): N/A

Potential Other Uses - Land Area (in hectares): N/A

Achievability Conclusions:

Yes, at this moment in time there are no known abnormal costs that will affect its viability, such as land contamination. The site is considered to be potentially achievable.

Overall Conclusions



Site Reference: STS-11-17	Site Address: Chiswell Green Farm (Parcel A), Chiswell Green Lane
Parish: St Stephen	Site area (hectares): 5.31
Existing use: Agricultural	
	Open fields to the north, over Chiswell Green Lane. A adjoins the site to the west. Open fields and a small wood an open field also to the south.
Relevant Planning History	
No Relevant Planning History.	

Absolute Constraints			
Ancient Woodland(s)*	No	Registered Parks & Garden(s)*	No
Air Quality Management Area(s)*	No	Ancient Scheduled Monument(s)*	No
Flood Zone 3B*	No	Site of Special Scientific Interest*	No
Local Nature Reserves	No		
	Non-Absolut	e Constraints	
Listed Building(s)*	No	Flood Zone 2*	No
Locally Listed Building(s)*	No	Flood Zone 3*	No
Conservation Area*	No	Source Protection Inner Zone (SPZ1)	No
Archeological Sites Subject to Recording Conditions	No	Source Protection Outer Zone (SPZ2)	Yes
Archaeological Sites for Local Preservation	No	Source Protection Total Catchment Zone (SPZ3)	Yes
Metropolitan Green Belt*	Yes	Existing Section 41 NERC Habitat Act 2006 (Cat 1)	Yes
Tree Preservation Order(s)	Yes	Existing habitat not currently qualifying under S41 of the NERC Habitat Act 2006 (Cat 2)	Yes
Public Open Space(s)	No	High priority for habitat creation (Cat 3A)	Yes
Local Wildlife Sites	No	Medium priority for habitat creation (Cat 3B)	Yes
Landscape Character Area(s)	Yes	Lower priority for habitat creation (Cat 3C)	No
Minerals Safeguarding Area(s) - Brick	No	Regionally Important Geological and Geomorphological Sites	No
Minerals Safeguarding Area(s) - Sand and Gravel	Yes		

Constraints shown on constraints map

At this initial stage, the site is considered to be potentially suitable subject to absolute and non-absolute constraints being reasonably mitigated. Evidence base work, including a Green Belt Review, is underway and may change the site suitability in the future.

<u>Availability</u>

Landowner: Private

Site Promoter: Developer (Relatus Ltd)

Availability Conclusions:

Yes. The site has been put forward through the 'call for sites' process, indicating it is available. Currently no known legal or land ownership issues are associated with the site preventing development from coming forward.

Achievability

Proposed Use: Housing

Estimated Delivery Timescale (housing): 1-10 years

Potential Number Of Homes: 130

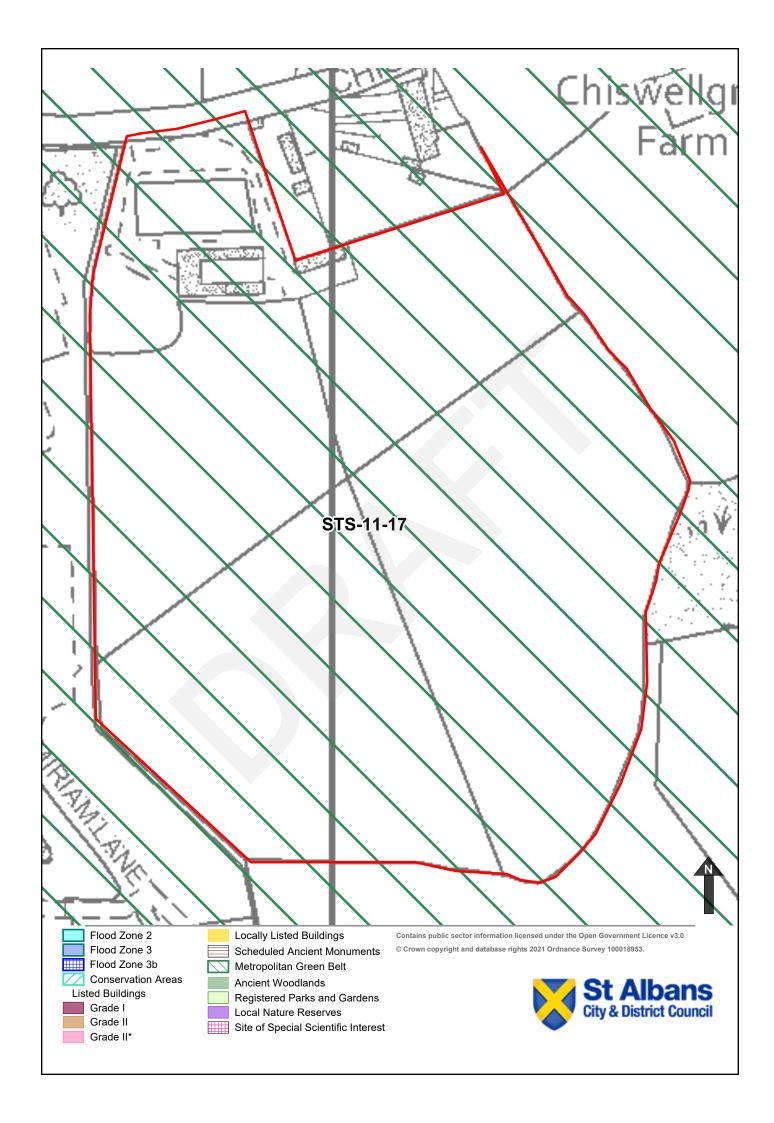
Potential Employment - Land Area (in hectares): N/A

Potential Other Uses - Land Area (in hectares): N/A

Achievability Conclusions:

Yes, at this moment in time there are no known abnormal costs that will affect its viability, such as land contamination. The site is considered to be potentially achievable.

Overall Conclusions



Site Reference: STS-12-17	Site Address: Chiswell Green Farm (Parcel A), Chiswell Green Lane
Parish: St Stephen	Site area (hectares): 2.54
Existing use: Agricultural	
	Open fields to the north, over Chiswell Green Lane, and an residences are located to the east, with a small wood
Relevant Planning History	
lo Relevant Planning History.	

Absolute Constraints			
Ancient Woodland(s)*	No	Registered Parks & Garden(s)*	No
Air Quality Management Area(s)*	No	Ancient Scheduled Monument(s)*	No
Flood Zone 3B*	No	Site of Special Scientific Interest*	No
Local Nature Reserves	No		
	Non-Absolut	e Constraints	
Listed Building(s)*	No	Flood Zone 2*	No
Locally Listed Building(s)*	No	Flood Zone 3*	No
Conservation Area*	No	Source Protection Inner Zone (SPZ1)	No
Archeological Sites Subject to Recording Conditions	No	Source Protection Outer Zone (SPZ2)	Yes
Archaeological Sites for Local Preservation	No	Source Protection Total Catchment Zone (SPZ3)	Yes
Metropolitan Green Belt*	Yes	Existing Section 41 NERC Habitat Act 2006 (Cat 1)	Yes
Tree Preservation Order(s)	Yes	Existing habitat not currently qualifying under S41 of the NERC Habitat Act 2006 (Cat 2)	Yes
Public Open Space(s)	No	High priority for habitat creation (Cat 3A)	Yes
Local Wildlife Sites	No	Medium priority for habitat creation (Cat 3B)	Yes
Landscape Character Area(s)	Yes	Lower priority for habitat creation (Cat 3C)	No
Minerals Safeguarding Area(s) - Brick	No	Regionally Important Geological and Geomorphological Sites	No
Minerals Safeguarding Area(s) - Sand and Gravel	Yes		

Constraints shown on constraints map

At this initial stage, the site is considered to be potentially suitable subject to absolute and non-absolute constraints being reasonably mitigated. Evidence base work, including a Green Belt Review, is underway and may change the site suitability in the future.

<u>Availability</u>

Landowner: Private

Site Promoter: Developer (Relatus Ltd)

Availability Conclusions:

Yes. The site has been put forward through the 'call for sites' process, indicating it is available. Currently no known legal or land ownership issues are associated with the site preventing development from coming forward.

Achievability

Proposed Use: Housing

Estimated Delivery Timescale (housing): 1-10 years

Potential Number Of Homes: 65

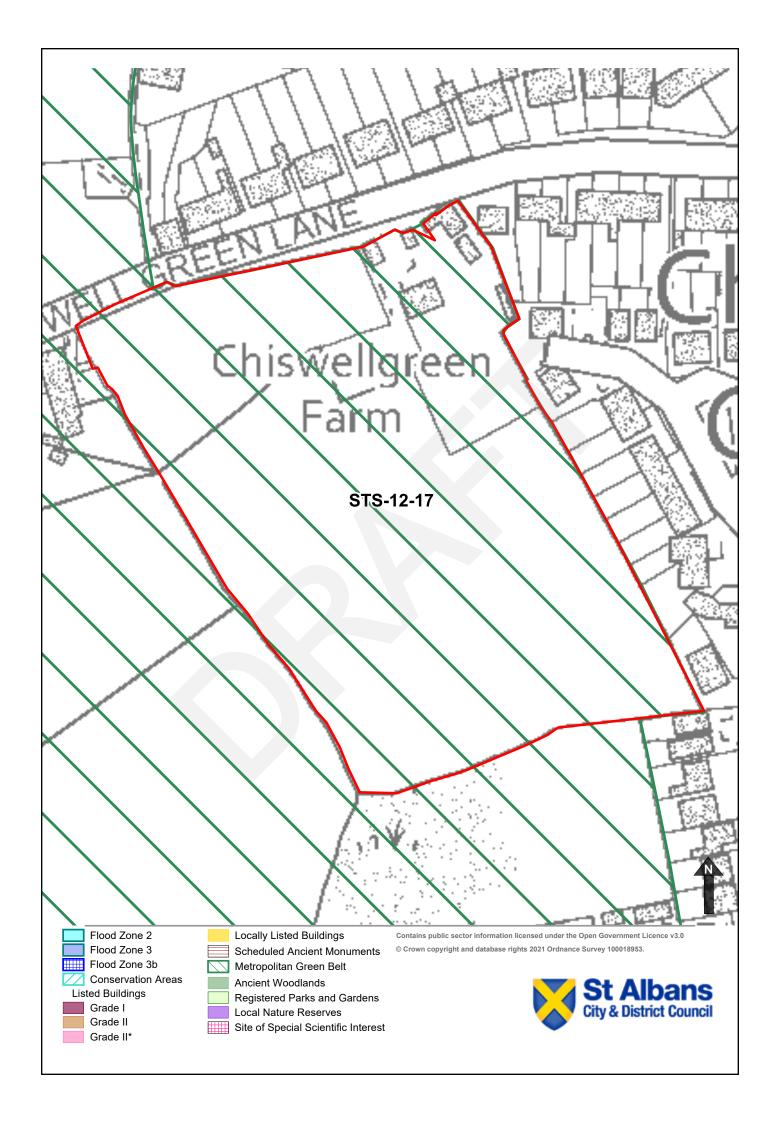
Potential Employment - Land Area (in hectares): N/A

Potential Other Uses - Land Area (in hectares): N/A

Achievability Conclusions:

Yes, at this moment in time there are no known abnormal costs that will affect its viability, such as land contamination. The site is considered to be potentially achievable.

Overall Conclusions



Site Reference: STS-13-16	Site Address: Adjoining Long Fallow/Forge End, Chiswell Green
Parish: St Stephen	Site area (hectares): 6.13
Existing use: Grazing Land / Woodland	 / Storage / Livery Yard
	pen fields and a small wood are located to the north of burban residences. Miriam Lane is located to the west, ly Butterfly World.
Relevant Planning History	
No Relevant Planning History.	

Absolute Constraints			
Ancient Woodland(s)*	No	Registered Parks & Garden(s)*	No
Air Quality Management Area(s)*	No	Ancient Scheduled Monument(s)*	No
Flood Zone 3B*	No	Site of Special Scientific Interest*	No
Local Nature Reserves	No		
	Non-Absolut	e Constraints	
Listed Building(s)*	No	Flood Zone 2*	No
Locally Listed Building(s)*	No	Flood Zone 3*	No
Conservation Area*	No	Source Protection Inner Zone (SPZ1)	No
Archeological Sites Subject to Recording Conditions	No	Source Protection Outer Zone (SPZ2)	Yes
Archaeological Sites for Local Preservation	No	Source Protection Total Catchment Zone (SPZ3)	Yes
Metropolitan Green Belt*	Yes	Existing Section 41 NERC Habitat Act 2006 (Cat 1)	No
Tree Preservation Order(s)	Yes	Existing habitat not currently qualifying under S41 of the NERC Habitat Act 2006 (Cat 2)	Yes
Public Open Space(s)	No	High priority for habitat creation (Cat 3A)	Yes
Local Wildlife Sites	No	Medium priority for habitat creation (Cat 3B)	Yes
Landscape Character Area(s)	Yes	Lower priority for habitat creation (Cat 3C)	No
Minerals Safeguarding Area(s) - Brick	No	Regionally Important Geological and Geomorphological Sites	No
Minerals Safeguarding Area(s) - Sand and Gravel	Yes		

^{*} Constraints shown on constraints map

At this initial stage, the site is considered to be potentially suitable subject to absolute and non-absolute constraints being reasonably mitigated. Evidence base work, including a Green Belt Review, is underway and may change the site suitability in the future.

Availability

Landowner: Private

Site Promoter: JB Planning Associates (John Boyd)

Availability Conclusions:

Yes. The site has been put forward by the landowner through the 'call for sites' process, indicating it is available. Currently no known legal or land ownership issues are associated with the site preventing development from coming forward.

Achievability

Proposed Use: Housing

Estimated Delivery Timescale (housing): 1-10 years

Potential Number Of Homes: 150

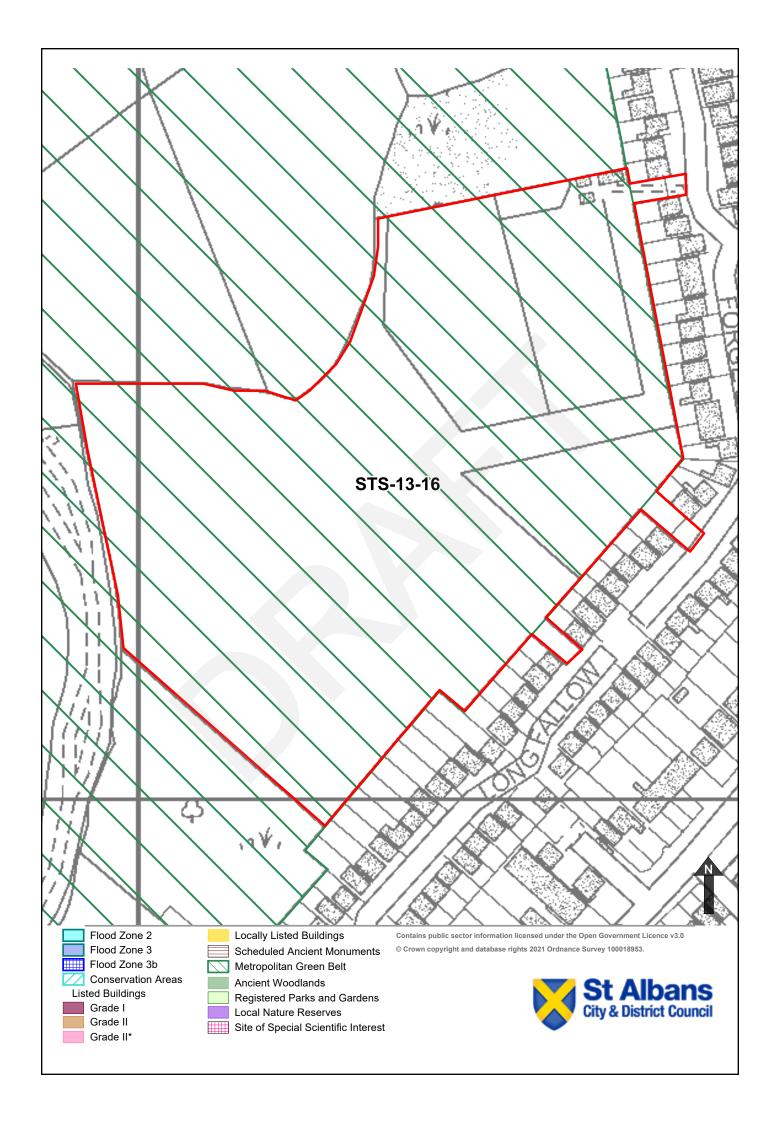
Potential Employment - Land Area (in hectares): N/A

Potential Other Uses - Land Area (in hectares): N/A

Achievability Conclusions:

Yes, at this moment in time there are no known abnormal costs that will affect its viability, such as land contamination. The site is considered to be potentially achievable.

Overall Conclusions



Site Reference: STS-14-18	Site Address: Land Between Mitchell Close and Holyrood Crescent
Parish: St Stephen	Site area (hectares): 26.65
Existing use: Agricultural / Gyspy & Tra	 avellers Site
	Open fields with residential fields beyond to the east and d, to the west. A405, A414 and A5183 to the north.
Relevant Planning History	
5/2002/1143, Retention of stables; Appro	oved 20/08/2002
	ntial gypsy site with wardens office, Deemed Consent

Absolute Constraints			
Ancient Woodland(s)*	No	Registered Parks & Garden(s)*	No
Air Quality Management Area(s)*	No	Ancient Scheduled Monument(s)*	No
Flood Zone 3B*	No	Site of Special Scientific Interest*	No
Local Nature Reserves	No		
	Non-Absolut	e Constraints	
Listed Building(s)*	No	Flood Zone 2*	No
Locally Listed Building(s)*	No	Flood Zone 3*	No
Conservation Area*	No	Source Protection Inner Zone (SPZ1)	No
Archeological Sites Subject to Recording Conditions	No	Source Protection Outer Zone (SPZ2)	Yes
Archaeological Sites for Local Preservation	No	Source Protection Total Catchment Zone (SPZ3)	Yes
Metropolitan Green Belt*	Yes	Existing Section 41 NERC Habitat Act 2006 (Cat 1)	No
Tree Preservation Order(s)	No	Existing habitat not currently qualifying under S41 of the NERC Habitat Act 2006 (Cat 2)	Yes
Public Open Space(s)	No	High priority for habitat creation (Cat 3A)	Yes
Local Wildlife Sites	No	Medium priority for habitat creation (Cat 3B)	Yes
Landscape Character Area(s)	Yes	Lower priority for habitat creation (Cat 3C)	No
Minerals Safeguarding Area(s) - Brick	No	Regionally Important Geological and Geomorphological Sites	No
Minerals Safeguarding Area(s) - Sand and Gravel	Yes		

Constraints shown on constraints map

At this initial stage, the site is considered to be potentially suitable subject to absolute and non-absolute constraints being reasonably mitigated. Evidence base work, including a Green Belt Review, is underway and may change the site suitability in the future.

<u>Availability</u>

Landowner: Public

Site Promoter: St Albans City & District Council

Availability Conclusions:

Yes. The site has been put forward through the 'call for sites' process, indicating it is available. Currently no known legal or land ownership issues are associated with the site preventing development from coming forward.

Achievability

Proposed Use: Housing

Estimated Delivery Timescale (housing): 6-20 years

Potential Number Of Homes: 640

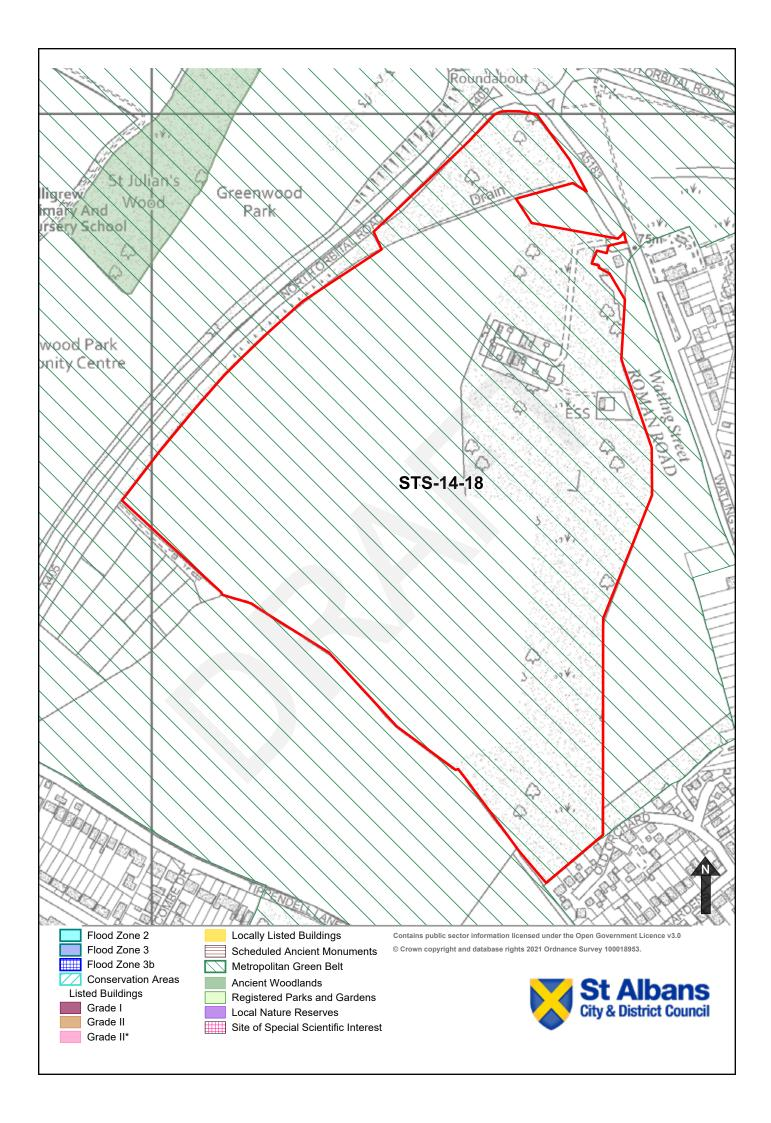
Potential Employment - Land Area (in hectares): N/A

Potential Other Uses - Land Area (in hectares): N/A

Achievability Conclusions:

Yes, at this moment in time there are no known abnormal costs that will affect its viability, such as land contamination. The site is considered to be potentially achievable.

Overall Conclusions



Site Reference: STS-14-21	Site Address: Park Street Triangle
Parish: St Stephen	Site area (hectares): 25.23
Existing use: Agricultural / Gyspy & Tra	vellers Site
	Open fields with residential fields beyond to the east and d, to the west. A405, A414 and A5183 to the north.
Relevant Planning History	
	o existing caravan site; Deemed Consent 18/09/1990 Initial gypsy site with wardens office, Deemed Consent

Absolute Constraints				
Ancient Woodland(s)*	No	Registered Parks & Garden(s)*	No	
Air Quality Management Area(s)*	No	Ancient Scheduled Monument(s)*	No	
Flood Zone 3B*	No	Site of Special Scientific Interest*	No	
Local Nature Reserves	No			
	Non-Absolut	e Constraints		
Listed Building(s)*	No	Flood Zone 2*	No	
Locally Listed Building(s)*	No	Flood Zone 3*	No	
Conservation Area*	No	Source Protection Inner Zone (SPZ1)	No	
Archeological Sites Subject to Recording Conditions	No	Source Protection Outer Zone (SPZ2)	Yes	
Archaeological Sites for Local Preservation	No	Source Protection Total Catchment Zone (SPZ3)	Yes	
Metropolitan Green Belt*	Yes	Existing Section 41 NERC Habitat Act 2006 (Cat 1)	No	
Tree Preservation Order(s)	No	Existing habitat not currently qualifying under S41 of the NERC Habitat Act 2006 (Cat 2)	Yes	
Public Open Space(s)	No	High priority for habitat creation (Cat 3A)	Yes	
Local Wildlife Sites	No	Medium priority for habitat creation (Cat 3B)	Yes	
Landscape Character Area(s)	Yes	Lower priority for habitat creation (Cat 3C)	No	
Minerals Safeguarding Area(s) - Brick	No	Regionally Important Geological and Geomorphological Sites	No	
Minerals Safeguarding Area(s) - Sand and Gravel	Yes			

Constraints shown on constraints map

At this initial stage, the site is considered to be potentially suitable subject to absolute and non-absolute constraints being reasonably mitigated. Evidence base work, including a Green Belt Review, is underway and may change the site suitability in the future.

Availability

Landowner: Public

Site Promoter: Smith Jenkins Town Planning Ltd (Jennifer Smith)

Availability Conclusions:

Yes. The site has been put forward through the 'call for sites' process, indicating it is available. Currently no known legal or land ownership issues are associated with the site preventing development from coming forward.

Achievability

Proposed Use: Housing, Gypsy & Traveller, Education, Healthcare, Retail, Local Centre

Estimated Delivery Timescale (housing): 6-20 years

Potential Number Of Homes: 610

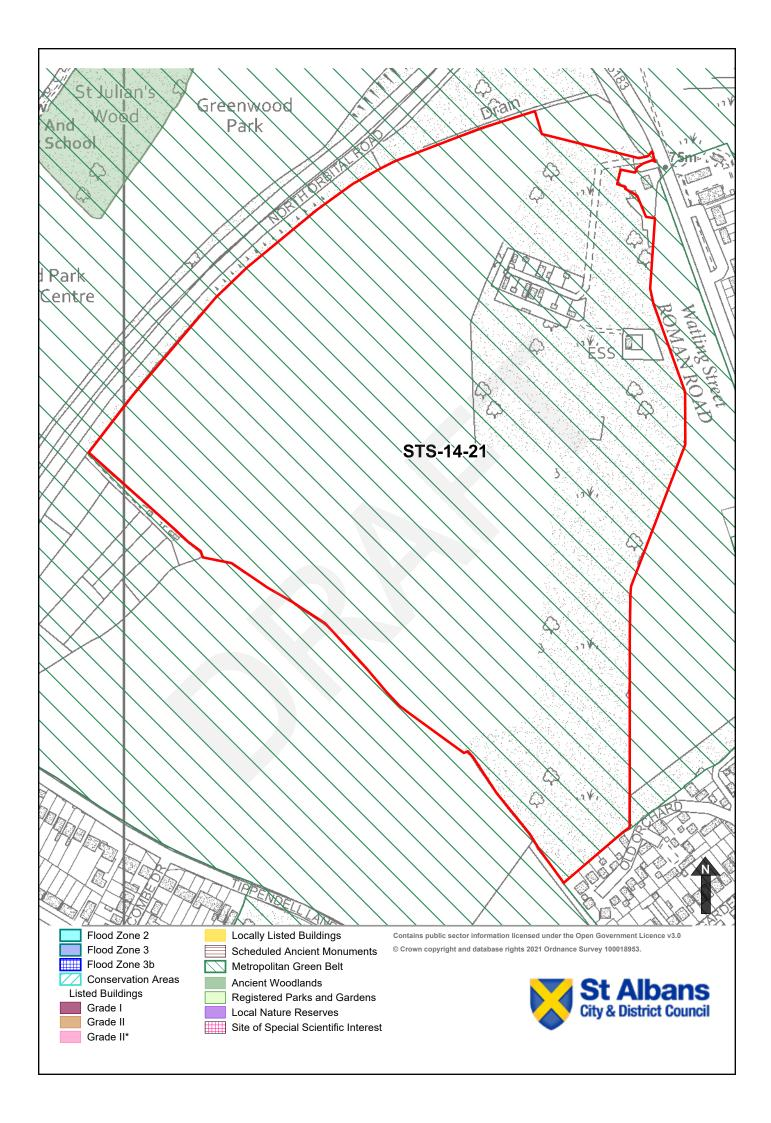
Potential Employment - Land Area (in hectares): N/A

Potential Other Uses - Land Area (in hectares): Not specified

Achievability Conclusions:

Yes, at this moment in time there are no known abnormal costs that will affect its viability, such as land contamination. The site is considered to be potentially achievable.

Overall Conclusions



Site Reference: STS-15-18	Site Address: Moor Mill South, Bricket Wood
Parish: St Stephen	Site area (hectares): 1.19
Existing use: Former Restored Quarry	site with landfilling
properties, with some commercial units	Radlett Road is located to the east of the site. Residential s, separate the site with Radlett Road along the South nent area is located to the north east. Open fields are
Relevant Planning History	
No Relevant Planning History.	

Absolute Constraints				
Ancient Woodland(s)*	No	Registered Parks & Garden(s)*	No	
Air Quality Management Area(s)*	No	Ancient Scheduled Monument(s)*	No	
Flood Zone 3B*	No	Site of Special Scientific Interest*	No	
Local Nature Reserves	No			
	Non-Absolut	e Constraints		
Listed Building(s)*	No	Flood Zone 2*	No	
Locally Listed Building(s)*	No	Flood Zone 3*	No	
Conservation Area*	No	Source Protection Inner Zone (SPZ1)	Yes	
Archeological Sites Subject to Recording Conditions	Yes	Source Protection Outer Zone (SPZ2)	Yes	
Archaeological Sites for Local Preservation	No	Source Protection Total Catchment Zone (SPZ3)	Yes	
Metropolitan Green Belt*	Yes	Existing Section 41 NERC Habitat Act 2006 (Cat 1)	No	
Tree Preservation Order(s)	No	Existing habitat not currently qualifying under S41 of the NERC Habitat Act 2006 (Cat 2)	Yes	
Public Open Space(s)	No	High priority for habitat creation (Cat 3A)	Yes	
Local Wildlife Sites	No	Medium priority for habitat creation (Cat 3B)	Yes	
Landscape Character Area(s)	Yes	Lower priority for habitat creation (Cat 3C)	No	
Minerals Safeguarding Area(s) - Brick	No	Regionally Important Geological and Geomorphological Sites	No	
Minerals Safeguarding Area(s) - Sand and Gravel	Yes			

^{*} Constraints shown on constraints map

At this initial stage, the site is considered to be potentially suitable subject to absolute and non-absolute constraints being reasonably mitigated. Evidence base work, including a Green Belt Review, is underway and may change the site suitability in the future.

<u>Availability</u>

Landowner: Private

Site Promoter: SLR Consulting (Elle Cass)

Availability Conclusions:

Yes. The site has been put forward through the 'call for sites' process, indicating it is available. Currently no known legal or land ownership issues are associated with the site preventing development from coming forward.

Achievability

Proposed Use: Housing

Estimated Delivery Timescale (housing): 1-5 years. (Delivery is subject to the site promoter providing evidence that the site will come forward in the first five years of the Local Plan. This evidence will need to respond to the definition of deliverable and evidence required to prove deliverability as set out in the NPPF and PPG).

Potential Number Of Homes: 45

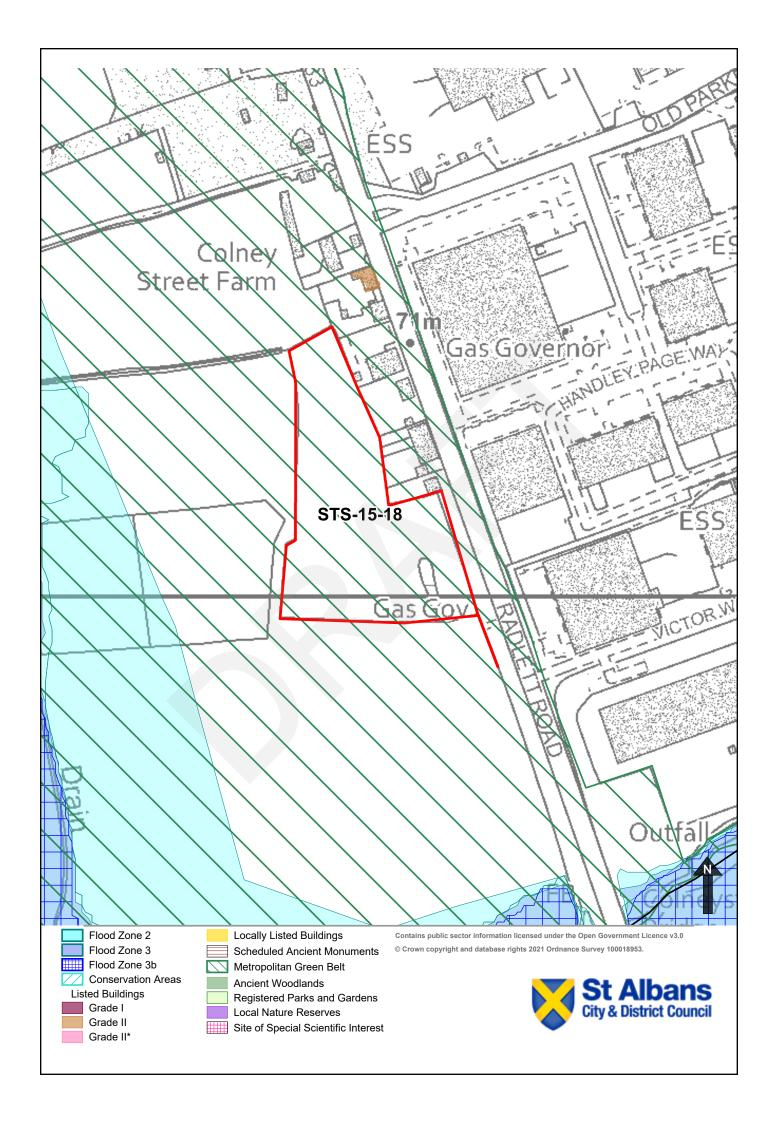
Potential Employment - Land Area (in hectares): N/A

Potential Other Uses - Land Area (in hectares): N/A

Achievability Conclusions:

Yes, at this moment in time there are no known abnormal costs that will affect its viability, such as land contamination. The site is considered to be potentially achievable.

Overall Conclusions



Site Reference: STS-15-21	Site Address: Orchard Land on the west side of Radlett Road, Colney Street
Parish: St Stephen	Site area (hectares): 1.35
Existing use: Agriculture	I
properties, with some commercial units,	Radlett Road is located to the east of the site. Residential separate the site with Radlett Road along the South ent area is located to the north east. Open fields are
Relevant Planning History	
No Relevant Planning History.	

Absolute Constraints				
Ancient Woodland(s)*	No	Registered Parks & Garden(s)*	No	
Air Quality Management Area(s)*	No	Ancient Scheduled Monument(s)*	No	
Flood Zone 3B*	No	Site of Special Scientific Interest*	No	
Local Nature Reserves	No			
	Non-Absolut	e Constraints		
Listed Building(s)*	No	Flood Zone 2*	No	
Locally Listed Building(s)*	No	Flood Zone 3*	No	
Conservation Area*	No	Source Protection Inner Zone (SPZ1)	Yes	
Archeological Sites Subject to Recording Conditions	Yes	Source Protection Outer Zone (SPZ2)	Yes	
Archaeological Sites for Local Preservation	No	Source Protection Total Catchment Zone (SPZ3)	Yes	
Metropolitan Green Belt*	Yes	Existing Section 41 NERC Habitat Act 2006 (Cat 1)	No	
Tree Preservation Order(s)	No	Existing habitat not currently qualifying under S41 of the NERC Habitat Act 2006 (Cat 2)	Yes	
Public Open Space(s)	No	High priority for habitat creation (Cat 3A)	Yes	
Local Wildlife Sites	No	Medium priority for habitat creation (Cat 3B)	Yes	
Landscape Character Area(s)	Yes	Lower priority for habitat creation (Cat 3C)	No	
Minerals Safeguarding Area(s) - Brick	No	Regionally Important Geological and Geomorphological Sites	No	
Minerals Safeguarding Area(s) - Sand and Gravel	Yes			

^{*} Constraints shown on constraints map

At this initial stage, the site is considered to be potentially suitable subject to absolute and non-absolute constraints being reasonably mitigated. Evidence base work, including a Green Belt Review, is underway and may change the site suitability in the future.

Availability

Landowner: Private

Site Promoter: Weldon Beesly (Jack Panton)

Availability Conclusions:

Yes. The site has been put forward through the 'call for sites' process, indicating it is available. Currently no known legal or land ownership issues are associated with the site preventing development from coming forward.

Achievability

Proposed Use: Housing

Estimated Delivery Timescale (housing): 1-10 years

Potential Number Of Homes: 50

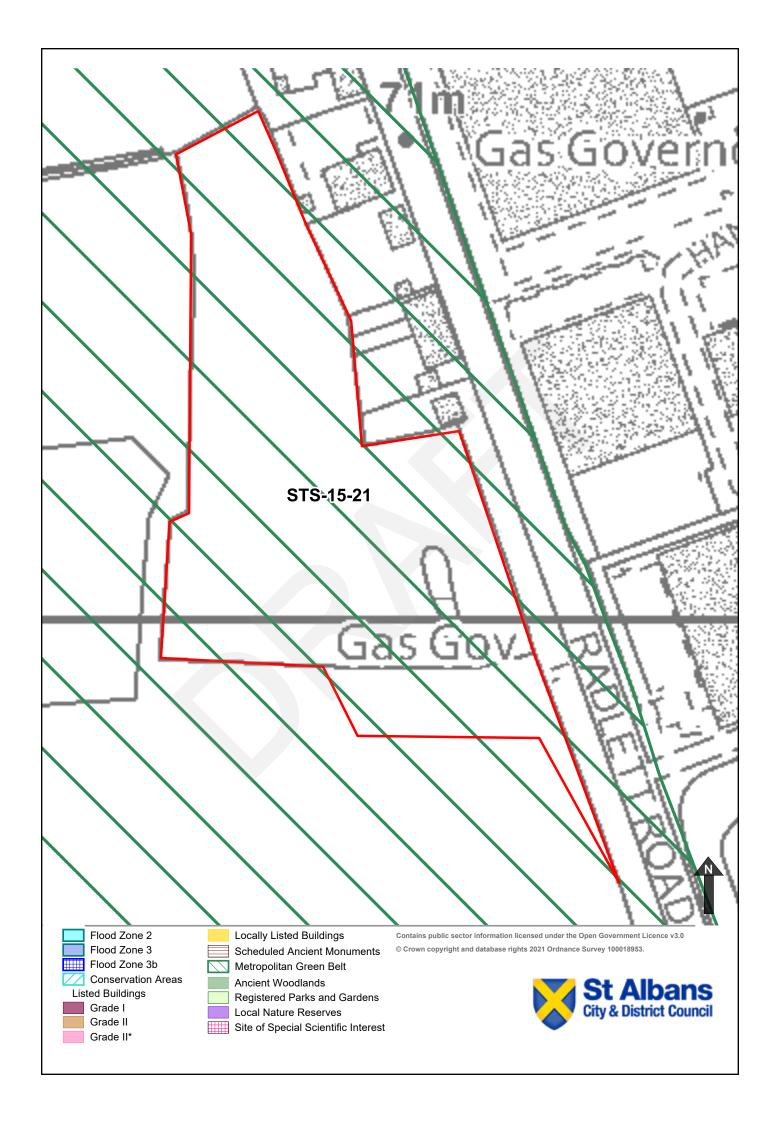
Potential Employment - Land Area (in hectares): N/A

Potential Other Uses - Land Area (in hectares): N/A

Achievability Conclusions:

Yes, at this moment in time there are no known abnormal costs that will affect its viability, such as land contamination. The site is considered to be potentially achievable.

Overall Conclusions



Site Reference: STS-16-21	Site Address: Land to the West of Kingsley
	Green, Harpers Lane
Parish: St Stephen	Site area (hectares): 4.12
Existing use: Open Space	
Character of site and surreundings.	Harner Lane and some bousing legated to the porth
	Harper Lane and some housing located to the north. ich is being developed for residential. Open field adjoins
Relevant Planning History	
No Relevant Planning History.	
3	

	Absolute (Constraints	
Ancient Woodland(s)*	No	Registered Parks & Garden(s)*	No
Air Quality Management Area(s)*	No	Ancient Scheduled Monument(s)*	No
Flood Zone 3B*	No	Site of Special Scientific Interest*	No
Local Nature Reserves	No		
	Non-Absolut	e Constraints	
Listed Building(s)*	No	Flood Zone 2*	No
Locally Listed Building(s)*	No	Flood Zone 3*	No
Conservation Area*	No	Source Protection Inner Zone (SPZ1)	No
Archeological Sites Subject to Recording Conditions	No	Source Protection Outer Zone (SPZ2)	No
Archaeological Sites for Local Preservation	No	Source Protection Total Catchment Zone (SPZ3)	Yes
Metropolitan Green Belt*	Yes	Existing Section 41 NERC Habitat Act 2006 (Cat 1)	Yes
Tree Preservation Order(s)	Yes	Existing habitat not currently qualifying under S41 of the NERC Habitat Act 2006 (Cat 2)	Yes
Public Open Space(s)	No	High priority for habitat creation (Cat 3A)	Yes
Local Wildlife Sites	Yes	Medium priority for habitat creation (Cat 3B)	No
Landscape Character Area(s)	Yes	Lower priority for habitat creation (Cat 3C)	No
Minerals Safeguarding Area(s) - Brick	No	Regionally Important Geological and Geomorphological Sites	No
Minerals Safeguarding Area(s) - Sand and Gravel	Yes		

^{*} Constraints shown on constraints map

At this initial stage, the site is considered to be potentially suitable subject to absolute and non-absolute constraints being reasonably mitigated. Evidence base work, including a Green Belt Review, is underway and may change the site suitability in the future.

Availability

Landowner: Private

Site Promoter: Archetype Associates Ltd (Michelle Sweeney)

Availability Conclusions:

Yes. The site has been put forward through the 'call for sites' process, indicating it is available. Currently no known legal or land ownership issues are associated with the site preventing development from coming forward.

Achievability

Proposed Use: Housing

Estimated Delivery Timescale (housing): 1-10 years

Potential Number Of Homes: 100

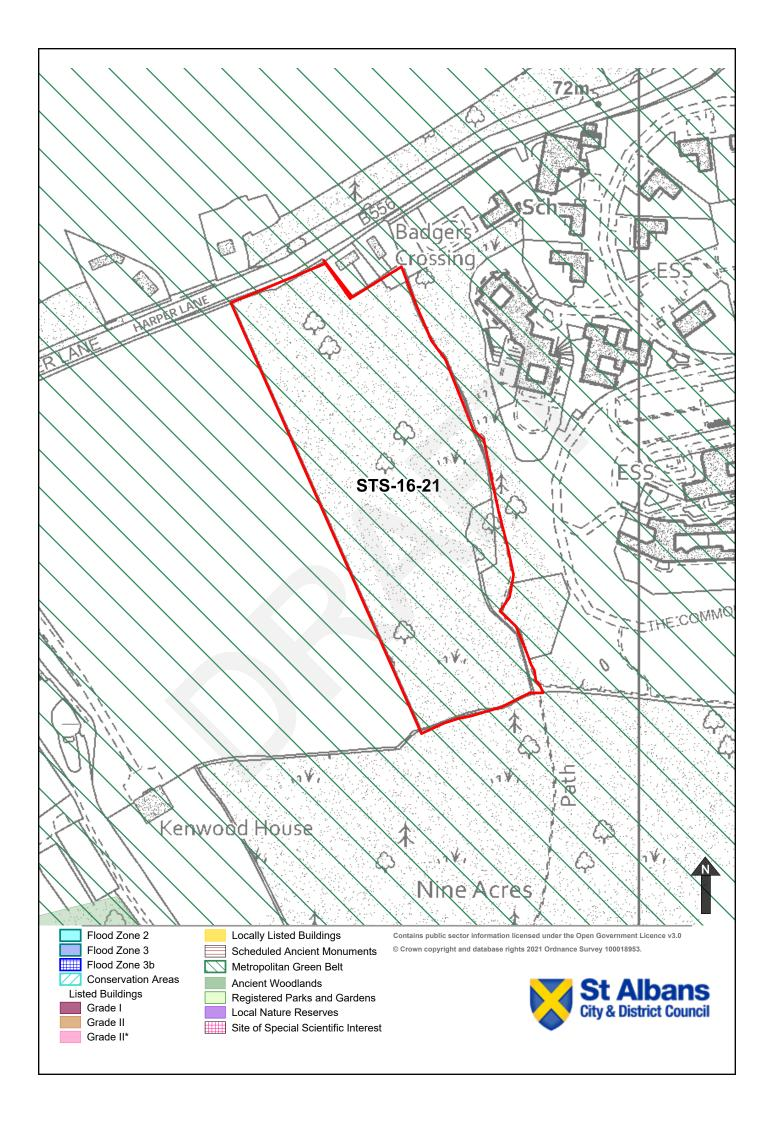
Potential Employment - Land Area (in hectares): N/A

Potential Other Uses - Land Area (in hectares): N/A

Achievability Conclusions:

Yes, at this moment in time there are no known abnormal costs that will affect its viability, such as land contamination. The site is considered to be potentially achievable.

Overall Conclusions



Cita Defenence: OTO 47 40	Cita Addusas I and Ablain I II I
Site Reference: STS-17-16	Site Address: Land at Noke Lane, south of Chiswell Green
	Gillswell Gleen
Parish: St Stephen	Site area (hectares): 18.87
Turism. of otophon	One area (nectares). 10.07
Existing use: Agricultural	•
	M25 is located directly to the north, with the North Orbital
south.	en fields, with small areas of woodland, are located to the
oodan.	
Relevant Planning History	
No Relevant Planning History.	

Absolute Constraints			
Ancient Woodland(s)*	No	Registered Parks & Garden(s)*	No
Air Quality Management Area(s)*	No	Ancient Scheduled Monument(s)*	No
Flood Zone 3B*	No	Site of Special Scientific Interest*	No
Local Nature Reserves	No		
	Non-Absolut	e Constraints	
Listed Building(s)*	No	Flood Zone 2*	No
Locally Listed Building(s)*	No	Flood Zone 3*	No
Conservation Area*	No	Source Protection Inner Zone (SPZ1)	No
Archeological Sites Subject to Recording Conditions	Yes	Source Protection Outer Zone (SPZ2)	Yes
Archaeological Sites for Local Preservation	No	Source Protection Total Catchment Zone (SPZ3)	Yes
Metropolitan Green Belt*	Yes	Existing Section 41 NERC Habitat Act 2006 (Cat 1)	Yes
Tree Preservation Order(s)	No	Existing habitat not currently qualifying under S41 of the NERC Habitat Act 2006 (Cat 2)	No
Public Open Space(s)	No	High priority for habitat creation (Cat 3A)	Yes
Local Wildlife Sites	Yes	Medium priority for habitat creation (Cat 3B)	No
Landscape Character Area(s)	Yes	Lower priority for habitat creation (Cat 3C)	No
Minerals Safeguarding Area(s) - Brick	No	Regionally Important Geological and Geomorphological Sites	No
Minerals Safeguarding Area(s) - Sand and Gravel	Yes		

Constraints shown on constraints map

At this initial stage, the site is considered to be potentially suitable subject to absolute and non-absolute constraints being reasonably mitigated. Evidence base work, including a Green Belt Review, is underway and may change the site suitability in the future.

Availability

Landowner: Private

Site Promoter: Clowes Development (UK) Ltd (Robert M Hepwood)

Availability Conclusions:

Yes. The site has been put forward by the landowner through the 'call for sites' process, indicating it is available. Currently no known legal or land ownership issues are associated with the site preventing development from coming forward.

Achievability

Proposed Use: Housing

Estimated Delivery Timescale (housing): 1-15 years

Potential Number Of Homes: 455

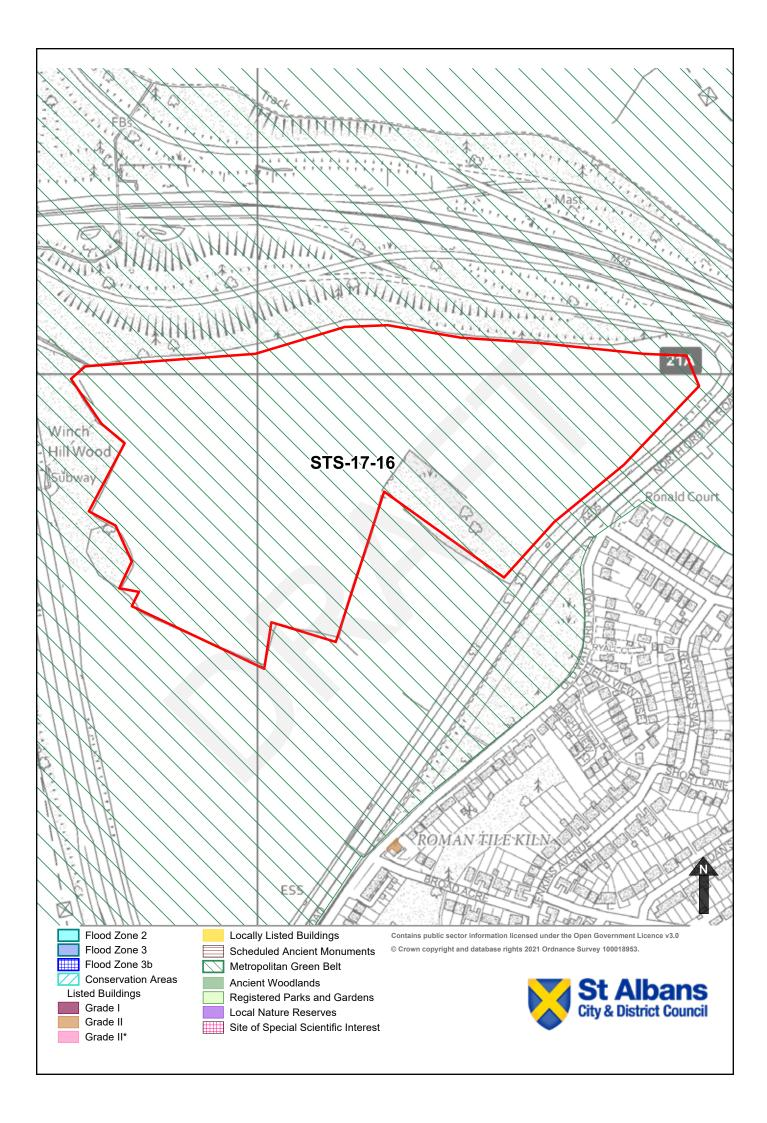
Potential Employment - Land Area (in hectares): N/A

Potential Other Uses - Land Area (in hectares): N/A

Achievability Conclusions:

Yes, at this moment in time there are no known abnormal costs that will affect its viability, such as land contamination. The site is considered to be potentially achievable.

Overall Conclusions



Site Reference: STS-18-21	Site Address: Former Bricket Wood United Reformed Church
Parish: St Stephen	Site area (hectares): 0.17
Existing use: Place of Worship	
Character of site and surroundings:	The site is leasted within a prodominantly residential area
	The site is located within a predominantly residential area unction of Ashridge Drive and West Riding.
Relevant Planning History	
5/1999/1811, Erection of community wors	ship centre and associated parking, Approved 23/11/1999

Absolute Constraints			
Ancient Woodland(s)*	No	Registered Parks & Garden(s)*	No
Air Quality Management Area(s)*	No	Ancient Scheduled Monument(s)*	No
Flood Zone 3B*	No	Site of Special Scientific Interest*	No
Local Nature Reserves	No		
	Non-Absolut	e Constraints	
Listed Building(s)*	No	Flood Zone 2*	No
Locally Listed Building(s)*	No	Flood Zone 3*	No
Conservation Area*	No	Source Protection Inner Zone (SPZ1)	No
Archeological Sites Subject to Recording Conditions	No	Source Protection Outer Zone (SPZ2)	No
Archaeological Sites for Local Preservation	No	Source Protection Total Catchment Zone (SPZ3)	No
Metropolitan Green Belt*	No	Existing Section 41 NERC Habitat Act 2006 (Cat 1)	No
Tree Preservation Order(s)	Yes	Existing habitat not currently qualifying under S41 of the NERC Habitat Act 2006 (Cat 2)	No
Public Open Space(s)	No	High priority for habitat creation (Cat 3A)	Yes
Local Wildlife Sites	No	Medium priority for habitat creation (Cat 3B)	No
Landscape Character Area(s)	No	Lower priority for habitat creation (Cat 3C)	No
Minerals Safeguarding Area(s) - Brick	No	Regionally Important Geological and Geomorphological Sites	No
Minerals Safeguarding Area(s) - Sand and Gravel	Yes		

Constraints shown on constraints map

At this initial stage, the site is considered to be potentially suitable subject to absolute and non-absolute constraints being reasonably mitigated. Evidence base work, including a Green Belt Review, is underway and may change the site suitability in the future.

<u>Availability</u>

Landowner: Private

Site Promoter: Greenwood URC (Jonathan Lee)

Availability Conclusions:

Yes. The site has been put forward through the 'call for sites' process, indicating it is available. Currently no known legal or land ownership issues are associated with the site preventing development from coming forward.

Achievability

Proposed Use: Housing

Estimated Delivery Timescale (housing): 1-5 years. (Delivery is subject to the site promoter providing evidence that the site will come forward in the first five years of the Local Plan. This evidence will need to respond to the definition of deliverable and evidence required to prove deliverability as set out in the NPPF and PPG).

Potential Number Of Homes: 10

Potential Employment - Land Area (in hectares): N/A

Potential Other Uses - Land Area (in hectares): N/A

Achievability Conclusions:

Yes, at this moment in time there are no known abnormal costs that will affect its viability, such as land contamination. The site is considered to be potentially achievable.

Overall Conclusions



Site Reference: STS-19-16	Site Address: Land at Noke Lane, south of Chiswell Green
Parish: St Stephen	Site area (hectares): 56.48
Existing use: Agricultural	I
M1, with Noke Lane along the North Ea	The site is located to the north of the M25, west of the ast boundary. To the north west is a fishing lake and open not included within the site boundary, is Holt Farm. The ated to the west of the site.
Relevant Planning History	
No Relevant Planning History.	

Absolute Constraints			
Ancient Woodland(s)*	Yes	Registered Parks & Garden(s)*	No
Air Quality Management Area(s)*	No	Ancient Scheduled Monument(s)*	No
Flood Zone 3B*	No	Site of Special Scientific Interest*	No
Local Nature Reserves	No		
	Non-Absolut	e Constraints	
Listed Building(s)*	No	Flood Zone 2*	No
Locally Listed Building(s)*	No	Flood Zone 3*	No
Conservation Area*	No	Source Protection Inner Zone (SPZ1)	No
Archeological Sites Subject to Recording Conditions	Yes	Source Protection Outer Zone (SPZ2)	Yes
Archaeological Sites for Local Preservation	No	Source Protection Total Catchment Zone (SPZ3)	Yes
Metropolitan Green Belt*	Yes	Existing Section 41 NERC Habitat Act 2006 (Cat 1)	Yes
Tree Preservation Order(s)	No	Existing habitat not currently qualifying under S41 of the NERC Habitat Act 2006 (Cat 2)	Yes
Public Open Space(s)	No	High priority for habitat creation (Cat 3A)	Yes
Local Wildlife Sites	Yes	Medium priority for habitat creation (Cat 3B)	Yes
Landscape Character Area(s)	Yes	Lower priority for habitat creation (Cat 3C)	No
Minerals Safeguarding Area(s) - Brick	No	Regionally Important Geological and Geomorphological Sites	No
Minerals Safeguarding Area(s) - Sand and Gravel	Yes		

^{*} Constraints shown on constraints map

At this initial stage, the site is considered to be potentially suitable subject to absolute and non-absolute constraints being reasonably mitigated. Evidence base work, including a Green Belt Review, is underway and may change the site suitability in the future.

<u>Availability</u>

Landowner: Private

Site Promoter: Clowes Development (UK) Ltd (Robert Hepwood)

Availability Conclusions:

Yes. The site has been put forward by the landowner through the 'call for sites' process, indicating it is available. Currently no known legal or land ownership issues are associated with the site preventing development from coming forward.

Achievability

Proposed Use: Housing

Estimated Delivery Timescale (housing): 6-25 years

Potential Number Of Homes: 1325

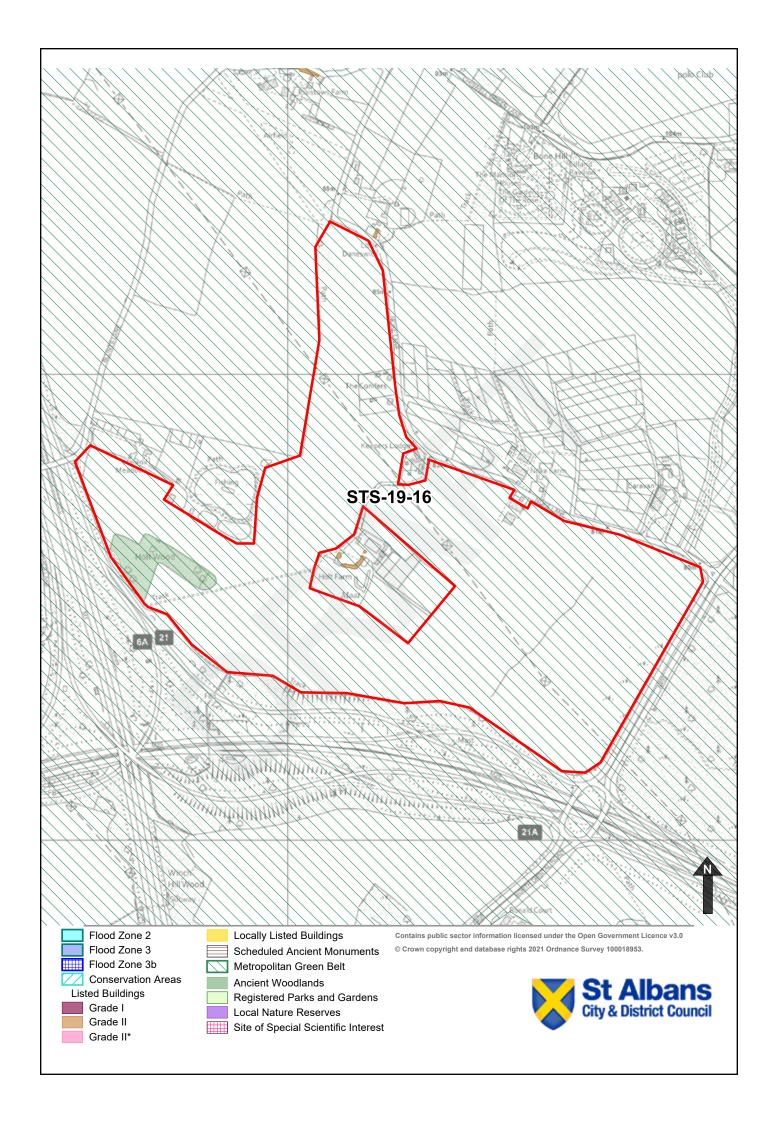
Potential Employment - Land Area (in hectares): N/A

Potential Other Uses - Land Area (in hectares): N/A

Achievability Conclusions:

Yes, at this moment in time there are no known abnormal costs that will affect its viability, such as land contamination. The site is considered to be potentially achievable.

Overall Conclusions



Site Reference: STS-19-21	Site Address: Land at Noke Lane, South of Chiswell Green
Parish: St Stephen	Site area (hectares): 52.78
Existing use: Agricultural	
M1, with Noke Lane along the North Ea	The site is located to the north of the M25, west of the ast boundary. To the north west is a fishing lake and open of Farm. The Ancient Woodland of Holt Wood is located to
Relevant Planning History	
No Relevant Planning History.	

Absolute Constraints			
Ancient Woodland(s)*	Yes	Registered Parks & Garden(s)*	No
Air Quality Management Area(s)*	No	Ancient Scheduled Monument(s)*	No
Flood Zone 3B*	No	Site of Special Scientific Interest*	No
Local Nature Reserves	No		
	Non-Absolut	e Constraints	
Listed Building(s)*	Yes	Flood Zone 2*	No
Locally Listed Building(s)*	No	Flood Zone 3*	No
Conservation Area*	No	Source Protection Inner Zone (SPZ1)	No
Archeological Sites Subject to Recording Conditions	Yes	Source Protection Outer Zone (SPZ2)	Yes
Archaeological Sites for Local Preservation	No	Source Protection Total Catchment Zone (SPZ3)	Yes
Metropolitan Green Belt*	Yes	Existing Section 41 NERC Habitat Act 2006 (Cat 1)	Yes
Tree Preservation Order(s)	No	Existing habitat not currently qualifying under S41 of the NERC Habitat Act 2006 (Cat 2)	Yes
Public Open Space(s)	No	High priority for habitat creation (Cat 3A)	Yes
Local Wildlife Sites	Yes	Medium priority for habitat creation (Cat 3B)	Yes
Landscape Character Area(s)	Yes	Lower priority for habitat creation (Cat 3C)	No
Minerals Safeguarding Area(s) - Brick	No	Regionally Important Geological and Geomorphological Sites	No
Minerals Safeguarding Area(s) - Sand and Gravel	Yes		

Constraints shown on constraints map

At this initial stage, the site is considered to be potentially suitable subject to absolute and non-absolute constraints being reasonably mitigated. Evidence base work, including a Green Belt Review, is underway and may change the site suitability in the future.

Availability

Landowner: private

Site Promoter: Clowes Development (Rob Hepwood)

Availability Conclusions:

Yes. The site has been put forward by the landowner through the 'call for sites' process, indicating it is available. Currently no known legal or land ownership issues are associated with the site preventing development from coming forward.

Achievability

Proposed Use: Employment: Not specified

Estimated Delivery Timescale (housing): 6-25 years

Potential Number Of Homes: 1235

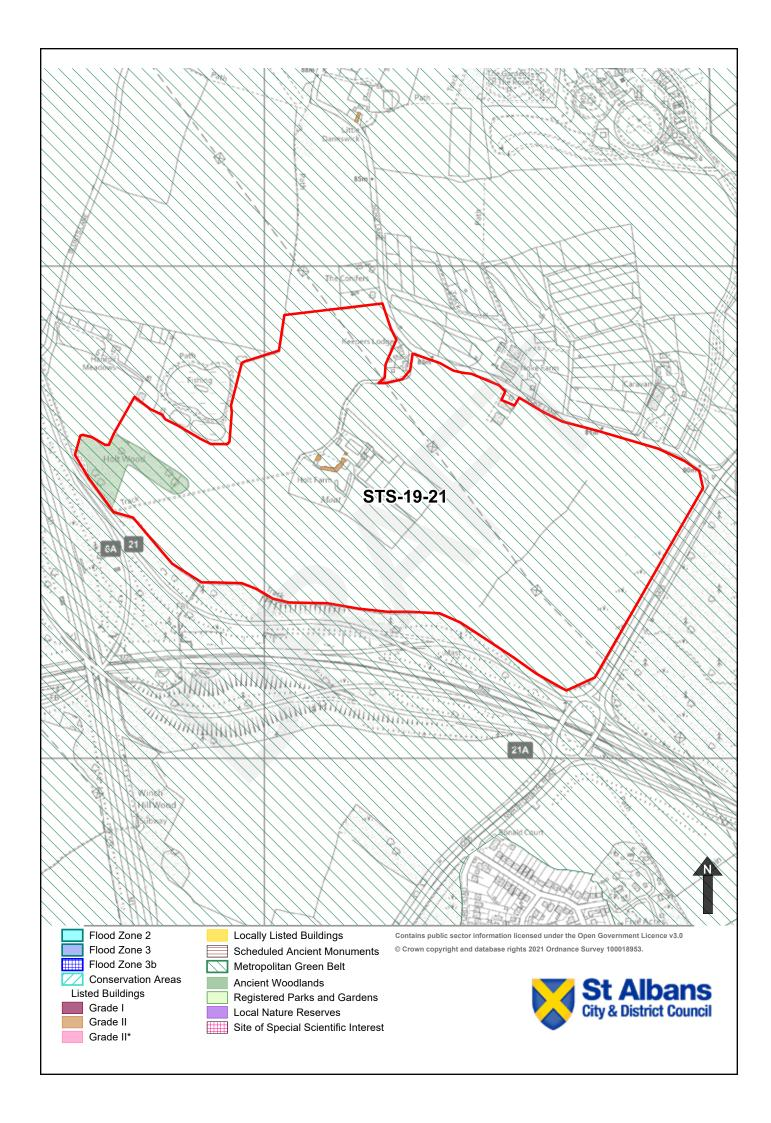
Potential Employment - Land Area (in hectares): 52.78

Potential Other Uses - Land Area (in hectares): N/A

Achievability Conclusions:

Yes, at this moment in time there are no known abnormal costs that will affect its viability, such as land contamination. The site is considered to be potentially achievable.

Overall Conclusions



Site Reference: STS-20-21	Site Address: Land off Tippendell Lane
Parish: St Stephen	Site area (hectares): 5.52
Existing use: Paddocks	
<u> </u>	
Character of site and surroundings: Tippend beyond Railway line to the east, with residenti	al area beyond. Partly a residential area, partly
	gely an open green space and partly open fields,
	endell Lane, with a church and open green space
beyond, to the west.	
Relevant Planning History	
Tolovani i lammig inclory	
5/2002/1143, Retention of stables; Approved 20	0/08/2002
5/2002/1145, Netertion of Stables, Approved 20	310012002

Absolute Constraints			
Ancient Woodland(s)*	No	Registered Parks & Garden(s)*	No
Air Quality Management Area(s)*	No	Ancient Scheduled Monument(s)*	No
Flood Zone 3B*	No	Site of Special Scientific Interest*	No
Local Nature Reserves	No		
	Non-Absolut	e Constraints	
Listed Building(s)*	No	Flood Zone 2*	No
Locally Listed Building(s)*	No	Flood Zone 3*	No
Conservation Area*	No	Source Protection Inner Zone (SPZ1)	No
Archeological Sites Subject to Recording Conditions	No	Source Protection Outer Zone (SPZ2)	Yes
Archaeological Sites for Local Preservation	No	Source Protection Total Catchment Zone (SPZ3)	Yes
Metropolitan Green Belt*	Yes	Existing Section 41 NERC Habitat Act 2006 (Cat 1)	No
Tree Preservation Order(s)	No	Existing habitat not currently qualifying under S41 of the NERC Habitat Act 2006 (Cat 2)	No
Public Open Space(s)	No	High priority for habitat creation (Cat 3A)	Yes
Local Wildlife Sites	No	Medium priority for habitat creation (Cat 3B)	Yes
Landscape Character Area(s)	Yes	Lower priority for habitat creation (Cat 3C)	No
Minerals Safeguarding Area(s) - Brick	No	Regionally Important Geological and Geomorphological Sites	No
Minerals Safeguarding Area(s) - Sand and Gravel	Yes		

^{*} Constraints shown on constraints map

At this initial stage, the site is considered to be potentially suitable subject to absolute and non-absolute constraints being reasonably mitigated. Evidence base work, including a Green Belt Review, is underway and may change the site suitability in the future.

<u>Availability</u>

Landowner: private

Site Promoter: Strutt & Parker (Adam Davies)

Availability Conclusions:

Yes. The site has been put forward through the 'call for sites' process, indicating it is available. Currently no known legal or land ownership issues are associated with the site preventing development from coming forward.

Achievability

Proposed Use: Housing

Estimated Delivery Timescale (housing): 1-10 years

Potential Number Of Homes: 135

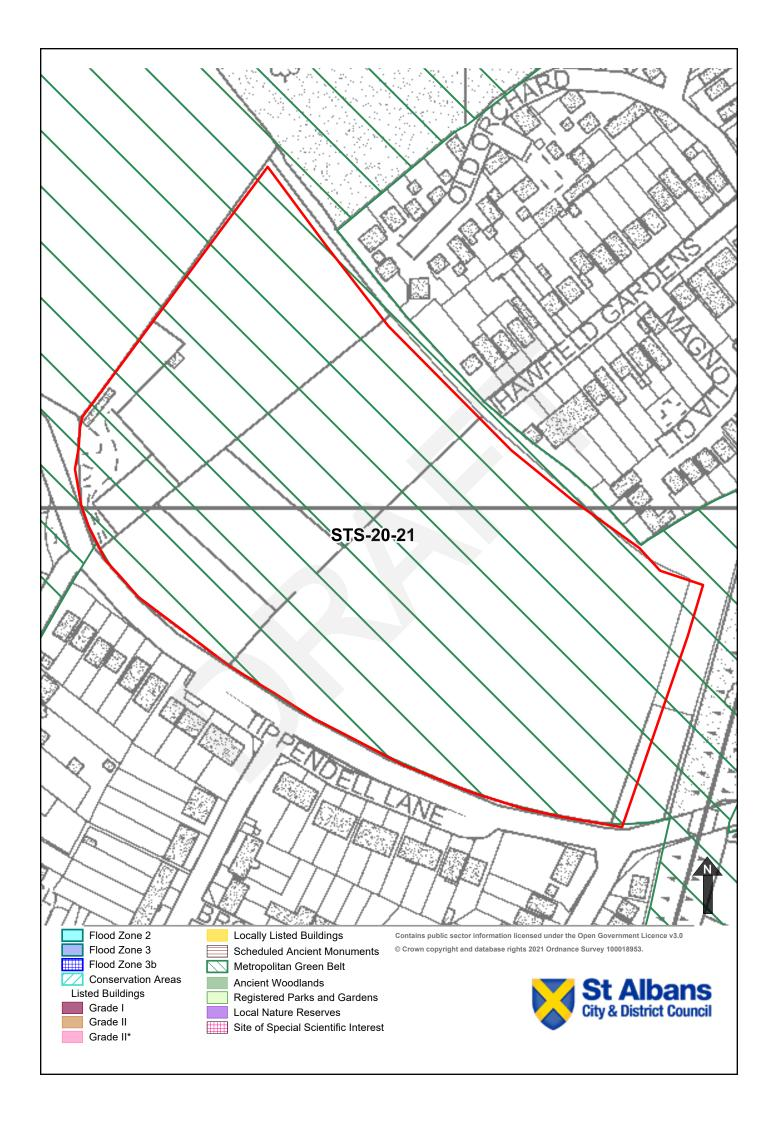
Potential Employment - Land Area (in hectares): N/A

Potential Other Uses - Land Area (in hectares): N/A

Achievability Conclusions:

Yes, at this moment in time there are no known abnormal costs that will affect its viability, such as land contamination. The site is considered to be potentially achievable.

Overall Conclusions



011 - B - (OTO 04 40	Otto Address I I I I' ' T' I III
Site Reference: STS-21-18	Site Address: Land adjoining Tippendell Lane, Park Stree
	Park Stree
Darich: St Stanhan	Site area (heatarea): 4.21
Parish: St Stephen	Site area (hectares): 4.31
Existing use: Grazing	
- Alomi g door crazing	
Character of site and surroundings: Tippe	endell Lane to the south, with residential areas
	ntial area beyond. Partly a residential area, partly
	argely an open green space and partly open fields,
beyond, to the west.	pendell Lane, with a church and open green space
beyond, to the west.	
Relevant Planning History	
5/0000/4440 D / //	00/00/0000
5/2002/1143, Retention of stables; Approved	20/08/2002

Absolute Constraints				
Ancient Woodland(s)*	No	Registered Parks & Garden(s)*	No	
Air Quality Management Area(s)*	No	Ancient Scheduled Monument(s)*	No	
Flood Zone 3B*	No	Site of Special Scientific Interest*	No	
Local Nature Reserves	No			
	Non-Absolut	e Constraints		
Listed Building(s)*	No	Flood Zone 2*	No	
Locally Listed Building(s)*	No	Flood Zone 3*	No	
Conservation Area*	No	Source Protection Inner Zone (SPZ1)	No	
Archeological Sites Subject to Recording Conditions	No	Source Protection Outer Zone (SPZ2)	Yes	
Archaeological Sites for Local Preservation	No	Source Protection Total Catchment Zone (SPZ3)	Yes	
Metropolitan Green Belt*	Yes	Existing Section 41 NERC Habitat Act 2006 (Cat 1)	No	
Tree Preservation Order(s)	No	Existing habitat not currently qualifying under S41 of the NERC Habitat Act 2006 (Cat 2)	No	
Public Open Space(s)	No	High priority for habitat creation (Cat 3A)	Yes	
Local Wildlife Sites	No	Medium priority for habitat creation (Cat 3B)	Yes	
Landscape Character Area(s)	Yes	Lower priority for habitat creation (Cat 3C)	No	
Minerals Safeguarding Area(s) - Brick	No	Regionally Important Geological and Geomorphological Sites	No	
Minerals Safeguarding Area(s) - Sand and Gravel	Yes			

^{*} Constraints shown on constraints map

At this initial stage, the site is considered to be potentially suitable subject to absolute and non-absolute constraints being reasonably mitigated. Evidence base work, including a Green Belt Review, is underway and may change the site suitability in the future.

<u>Availability</u>

Landowner: private

Site Promoter: Simms Homes Limited (Geofrey Simm)

Availability Conclusions:

Yes. The site has been put forward through the 'call for sites' process, indicating it is available. Currently no known legal or land ownership issues are associated with the site preventing development from coming forward.

Achievability

Proposed Use: Housing

Estimated Delivery Timescale (housing): 1-10 years

Potential Number Of Homes: 105

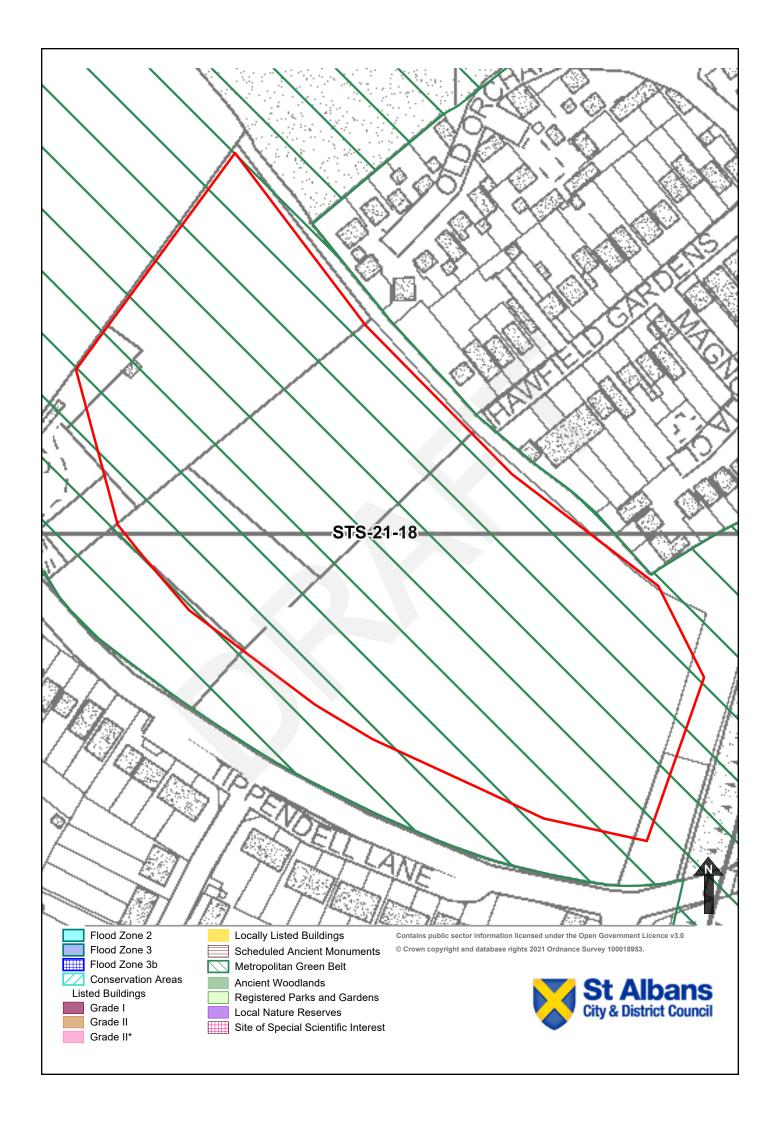
Potential Employment - Land Area (in hectares): N/A

Potential Other Uses - Land Area (in hectares): N/A

Achievability Conclusions:

Yes, at this moment in time there are no known abnormal costs that will affect its viability, such as land contamination. The site is considered to be potentially achievable.

Overall Conclusions



Site Reference: STS-22-18	Site Address: North of Tippendell Lane, Park Street (Part of Sites 47, 255)
Parish: St Stephen	Site area (hectares): 4.22
Existing use: Paddock	
beyond. Railway line to the east, with rea former Sewage Works site, which is n	Tippendell Lane to the south, with residential areas esidential area beyond. Partly a residential area, partly now largely an open green space and partly open fields, ly Tippendell Lane, with a church and open green space
Relevant Planning History	
No Relevant Planning History.	

Absolute Constraints				
Ancient Woodland(s)*	No	Registered Parks & Garden(s)*	No	
Air Quality Management Area(s)*	No	Ancient Scheduled Monument(s)*	No	
Flood Zone 3B*	No	Site of Special Scientific Interest*	No	
Local Nature Reserves	No			
	Non-Absolut	e Constraints		
Listed Building(s)*	No	Flood Zone 2*	No	
Locally Listed Building(s)*	No	Flood Zone 3*	No	
Conservation Area*	No	Source Protection Inner Zone (SPZ1)	No	
Archeological Sites Subject to Recording Conditions	No	Source Protection Outer Zone (SPZ2)	Yes	
Archaeological Sites for Local Preservation	No	Source Protection Total Catchment Zone (SPZ3)	Yes	
Metropolitan Green Belt*	Yes	Existing Section 41 NERC Habitat Act 2006 (Cat 1)	No	
Tree Preservation Order(s)	No	Existing habitat not currently qualifying under S41 of the NERC Habitat Act 2006 (Cat 2)	No	
Public Open Space(s)	No	High priority for habitat creation (Cat 3A)	Yes	
Local Wildlife Sites	No	Medium priority for habitat creation (Cat 3B)	Yes	
Landscape Character Area(s)	Yes	Lower priority for habitat creation (Cat 3C)	No	
Minerals Safeguarding Area(s) - Brick	No	Regionally Important Geological and Geomorphological Sites	No	
Minerals Safeguarding Area(s) - Sand and Gravel	Yes			

^{*} Constraints shown on constraints map

At this initial stage, the site is considered to be potentially suitable subject to absolute and non-absolute constraints being reasonably mitigated. Evidence base work, including a Green Belt Review, is underway and may change the site suitability in the future.

<u>Availability</u>

Landowner: private

Site Promoter: Phillips Planning Services Ltd (Al Morrow)

Availability Conclusions:

Yes. The site has been put forward through the 'call for sites' process, indicating it is available. Currently no known legal or land ownership issues are associated with the site preventing development from coming forward.

Achievability

Proposed Use: Housing

Estimated Delivery Timescale (housing): 1-10 years

Potential Number Of Homes: 105

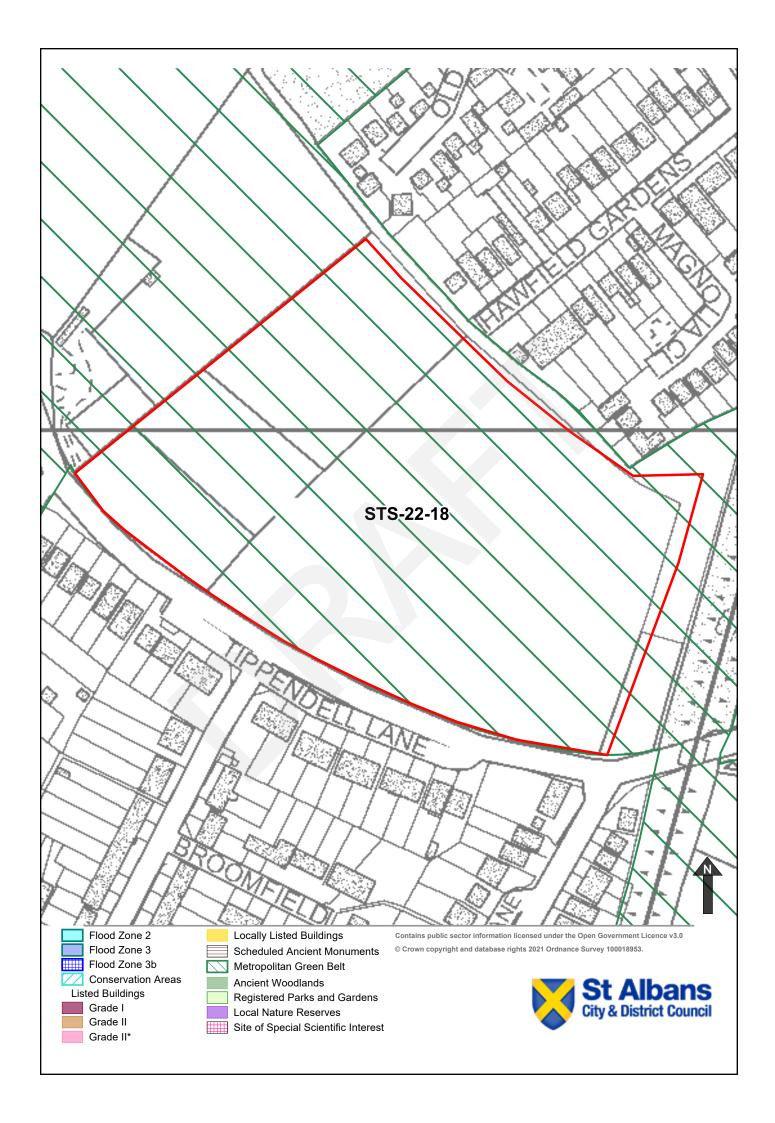
Potential Employment - Land Area (in hectares): N/A

Potential Other Uses - Land Area (in hectares): N/A

Achievability Conclusions:

Yes, at this moment in time there are no known abnormal costs that will affect its viability, such as land contamination. The site is considered to be potentially achievable.

Overall Conclusions



Site Reference: STS-23-21	Site Address: Greenwood United Reformed Church
Parish: St Stephen	Site area (hectares): 0.47
Existing use: Place of Worship	
Character of site and surroundings: of Chiswell Green. The site is accessible	The site is located within a predominantly residential area le from Watford Road to the west.
Relevant Planning History	
No Relevant Planning History.	

Absolute Constraints				
Ancient Woodland(s)*	No	Registered Parks & Garden(s)*	No	
Air Quality Management Area(s)*	No	Ancient Scheduled Monument(s)*	No	
Flood Zone 3B*	No	Site of Special Scientific Interest*	No	
Local Nature Reserves	No			
	Non-Absolut	e Constraints		
Listed Building(s)*	No	Flood Zone 2*	No	
Locally Listed Building(s)*	No	Flood Zone 3*	No	
Conservation Area*	No	Source Protection Inner Zone (SPZ1)	No	
Archeological Sites Subject to Recording Conditions	No	Source Protection Outer Zone (SPZ2)	Yes	
Archaeological Sites for Local Preservation	No	Source Protection Total Catchment Zone (SPZ3)	Yes	
Metropolitan Green Belt*	No	Existing Section 41 NERC Habitat Act 2006 (Cat 1)	No	
Tree Preservation Order(s)	No	Existing habitat not currently qualifying under S41 of the NERC Habitat Act 2006 (Cat 2)	Yes	
Public Open Space(s)	No	High priority for habitat creation (Cat 3A)	Yes	
Local Wildlife Sites	No	Medium priority for habitat creation (Cat 3B)	Yes	
Landscape Character Area(s)	No	Lower priority for habitat creation (Cat 3C)	No	
Minerals Safeguarding Area(s) - Brick	No	Regionally Important Geological and Geomorphological Sites	No	
Minerals Safeguarding Area(s) - Sand and Gravel	Yes			

^{*} Constraints shown on constraints map

At this initial stage, the site is considered to be potentially suitable subject to absolute and non-absolute constraints being reasonably mitigated. Evidence base work, including a Green Belt Review, is underway and may change the site suitability in the future.

<u>Availability</u>

Landowner: private

Site Promoter: Greenwood URC (Jonathan Lee)

Availability Conclusions:

Yes. The site has been put forward through the 'call for sites' process, indicating it is available. Currently no known legal or land ownership issues are associated with the site preventing development from coming forward.

Achievability

Proposed Use: Housing, Church, Community Facilities

Estimated Delivery Timescale (housing): 1-5 years. (Delivery is subject to the site promoter providing evidence that the site will come forward in the first five years of the Local Plan. This evidence will need to respond to the definition of deliverable and evidence required to prove deliverability as set out in the NPPF and PPG).

Potential Number Of Homes: 20

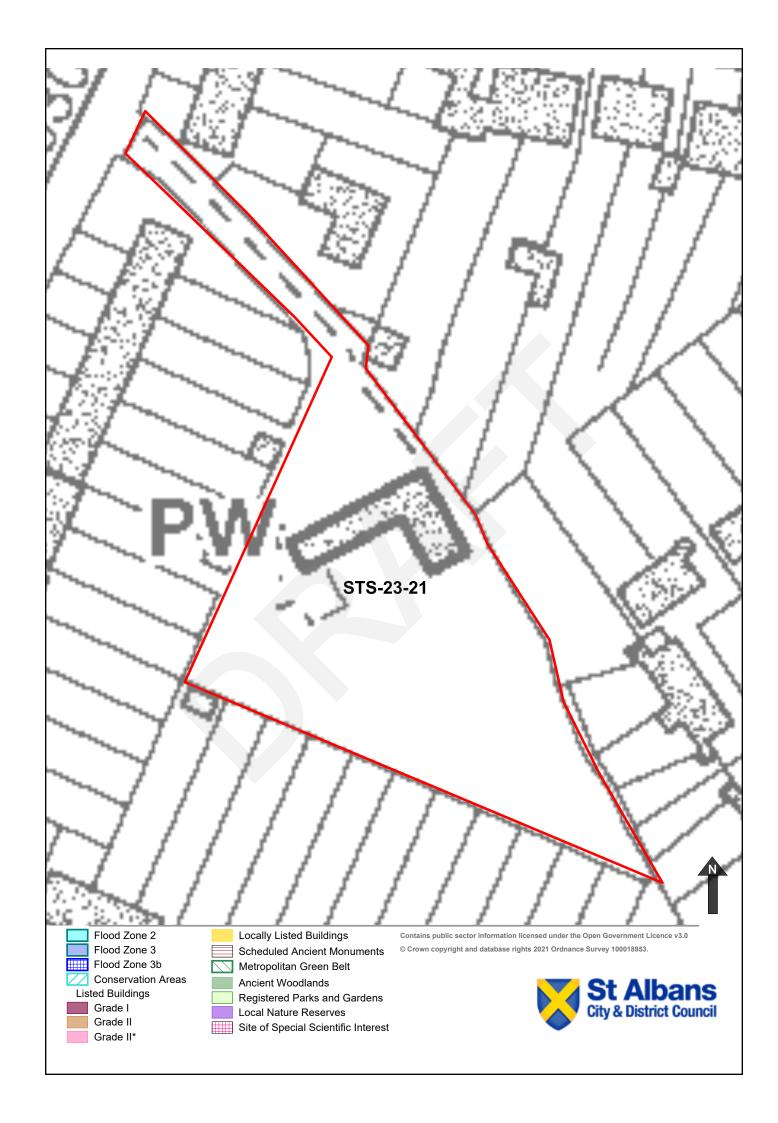
Potential Employment - Land Area (in hectares): N/A

Potential Other Uses - Land Area (in hectares): Not specified

Achievability Conclusions:

Yes, at this moment in time there are no known abnormal costs that will affect its viability, such as land contamination. The site is considered to be potentially achievable.

Overall Conclusions



Site Reference: STS-24-21	Site Address: Land at Rose Farm
Parish: St Stephen	Site area (hectares): 9.96
Existing use: Offices / Storage / Vacant	
north of the site, with open fields beyond. N	swell Green Lane and Rose Farm are located to the Noke Lane partially runs along the western boundary, adjoining this boundary. The vacant site of Butterfly open fields to the south.
Relevant Planning History	
22/05/2001	ile home, stables and ancillary buildings; Approved

	Absolute (Constraints	
Ancient Woodland(s)*	No	Registered Parks & Garden(s)*	No
Air Quality Management Area(s)*	No	Ancient Scheduled Monument(s)*	No
Flood Zone 3B*	No	Site of Special Scientific Interest*	No
Local Nature Reserves	No		
	Non-Absolut	e Constraints	
Listed Building(s)*	No	Flood Zone 2*	No
Locally Listed Building(s)*	No	Flood Zone 3*	No
Conservation Area*	No	Source Protection Inner Zone (SPZ1)	No
Archeological Sites Subject to Recording Conditions	No	Source Protection Outer Zone (SPZ2)	Yes
Archaeological Sites for Local Preservation	No	Source Protection Total Catchment Zone (SPZ3)	Yes
Metropolitan Green Belt*	Yes	Existing Section 41 NERC Habitat Act 2006 (Cat 1)	No
Tree Preservation Order(s)	No	Existing habitat not currently qualifying under S41 of the NERC Habitat Act 2006 (Cat 2)	Yes
Public Open Space(s)	No	High priority for habitat creation (Cat 3A)	Yes
Local Wildlife Sites	No	Medium priority for habitat creation (Cat 3B)	Yes
Landscape Character Area(s)	Yes	Lower priority for habitat creation (Cat 3C)	No
Minerals Safeguarding Area(s) - Brick	No	Regionally Important Geological and Geomorphological Sites	No
Minerals Safeguarding Area(s) - Sand and Gravel	Yes		

Constraints shown on constraints map

At this initial stage, the site is considered to be potentially suitable subject to absolute and non-absolute constraints being reasonably mitigated. Evidence base work, including a Green Belt Review, is underway and may change the site suitability in the future.

<u>Availability</u>

Landowner: Private

Site Promoter: HGH Consulting (Mark Westcott)

Availability Conclusions:

Yes. The site has been put forward through the 'call for sites' process, indicating it is available. Currently no known legal or land ownership issues are associated with the site preventing development from coming forward.

Achievability

Proposed Use: Housing

Estimated Delivery Timescale (housing): 1-10 years

Potential Number Of Homes: 240

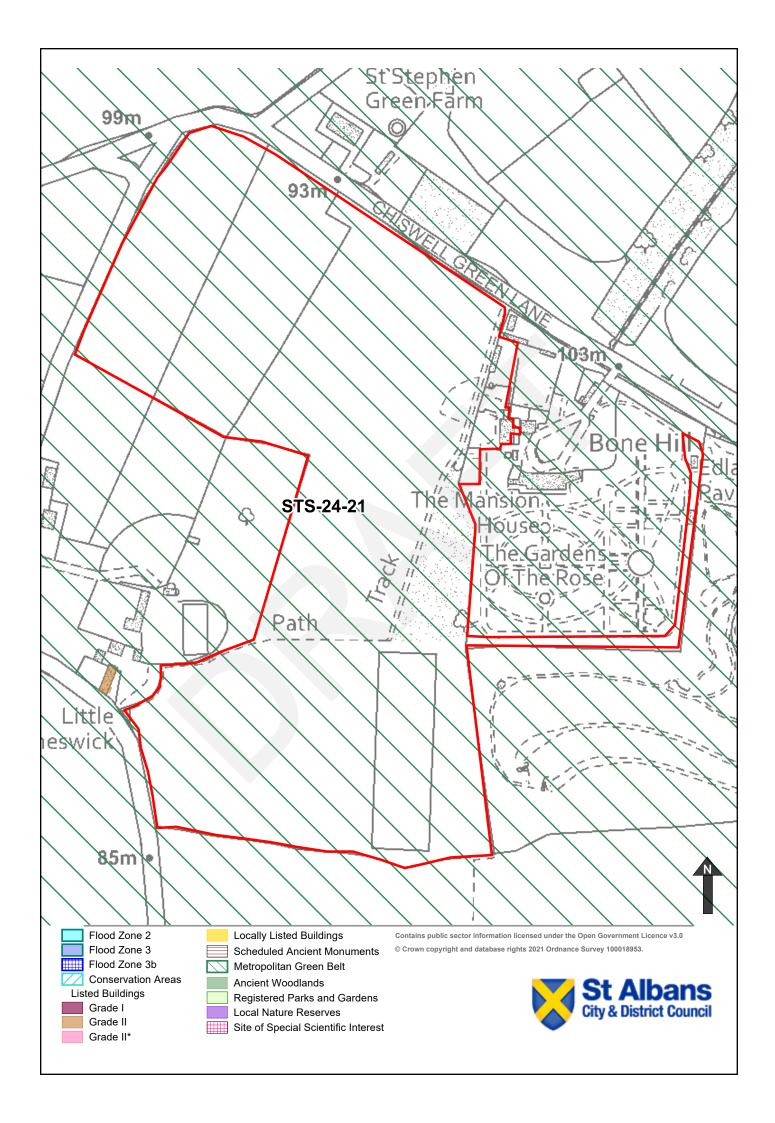
Potential Employment - Land Area (in hectares): N/A

Potential Other Uses - Land Area (in hectares): N/A

Achievability Conclusions:

Yes, at this moment in time there are no known abnormal costs that will affect its viability, such as land contamination. The site is considered to be potentially achievable.

Overall Conclusions



Site Reference: STS-25-21	Site Address: Land on the west side of Radlett
	Road, Colney Street
Parish: St Stephen	Site area (hectares): 22.54
Existing use: Vacant / Agricultural	
-xiomig door vacant, / tigneditard	
<u></u>	
_	ne site is located to the north of Smug Oak Lane. The boundary, with open fields beyond. Open fields are to
the south of the site, with a number of res	sidential dwellings, and Colney Street Employment
Area, located to the east along Radlett R	oad.
Relevant Planning History	
5/2013/0211 Prior Approval - Erection of t 22/02/2013	wo agricultural buildings; Permission not required
-2/02/2010	

	Absolute (Constraints	
Ancient Woodland(s)*	No	Registered Parks & Garden(s)*	No
Air Quality Management Area(s)*	No	Ancient Scheduled Monument(s)*	No
Flood Zone 3B*	Yes	Site of Special Scientific Interest*	No
Local Nature Reserves	No		
	Non-Absolut	e Constraints	
Listed Building(s)*	No	Flood Zone 2*	Yes
Locally Listed Building(s)*	No	Flood Zone 3*	Yes
Conservation Area*	No	Source Protection Inner Zone (SPZ1)	Yes
Archeological Sites Subject to Recording Conditions	Yes	Source Protection Outer Zone (SPZ2)	Yes
Archaeological Sites for Local Preservation	No	Source Protection Total Catchment Zone (SPZ3)	Yes
Metropolitan Green Belt*	Yes	Existing Section 41 NERC Habitat Act 2006 (Cat 1)	No
Tree Preservation Order(s)	No	Existing habitat not currently qualifying under S41 of the NERC Habitat Act 2006 (Cat 2)	Yes
Public Open Space(s)	No	High priority for habitat creation (Cat 3A)	Yes
Local Wildlife Sites	No	Medium priority for habitat creation (Cat 3B)	Yes
Landscape Character Area(s)	Yes	Lower priority for habitat creation (Cat 3C)	No
Minerals Safeguarding Area(s) - Brick	No	Regionally Important Geological and Geomorphological Sites	No
Minerals Safeguarding Area(s) - Sand and Gravel	Yes		

Constraints shown on constraints map

At this initial stage, the site is considered to be potentially suitable subject to absolute and non-absolute constraints being reasonably mitigated. Evidence base work, including a Green Belt Review, is underway and may change the site suitability in the future.

Availability

Landowner: Private

Site Promoter: Weldon Beesly (Jack Panton)

Availability Conclusions:

Yes. The site has been put forward through the 'call for sites' process, indicating it is available. Currently no known legal or land ownership issues are associated with the site preventing development from coming forward.

Achievability

Proposed Use: Housing

Estimated Delivery Timescale (housing): 1-10 years

Potential Number Of Homes: 120

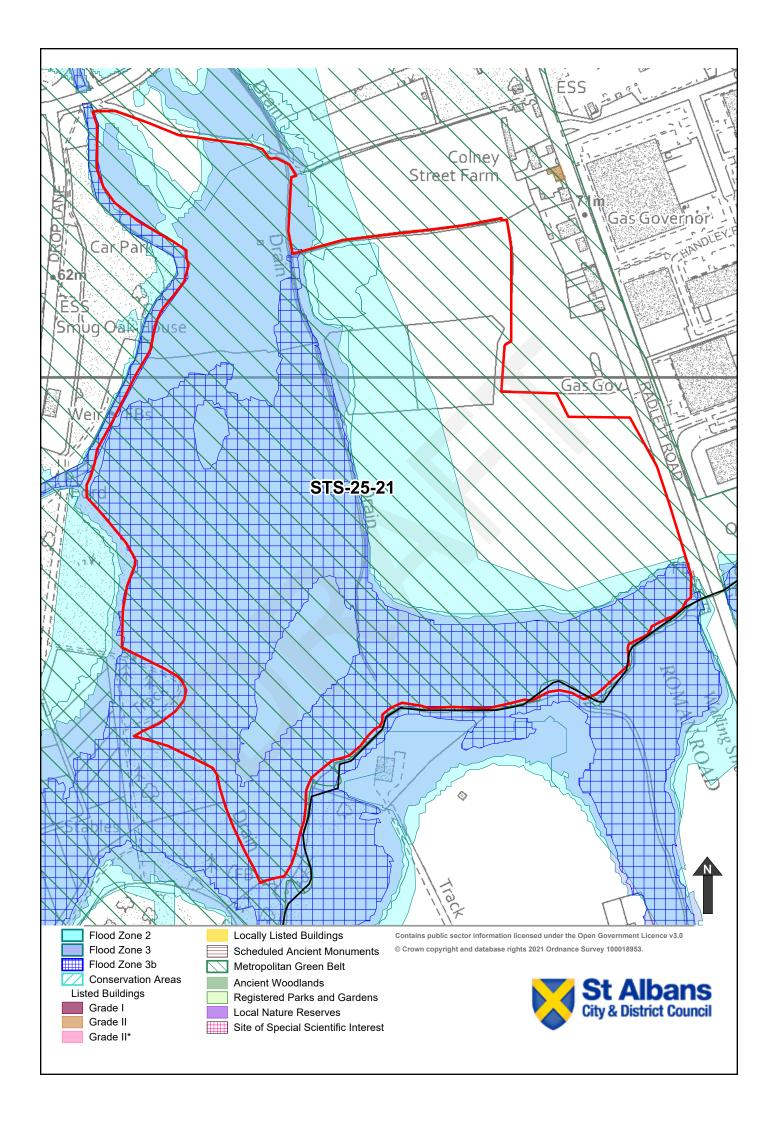
Potential Employment - Land Area (in hectares): N/A

Potential Other Uses - Land Area (in hectares): N/A

Achievability Conclusions:

Yes, at this moment in time there are no known abnormal costs that will affect its viability, such as land contamination. The site is considered to be potentially achievable.

Overall Conclusions



Site Reference: STS-26-21	Site Address: Land at Brinsmead, Frogmore
Parish: St Stephen	Site area (hectares): 1.43
ransii. St Stephen	Site area (fiectares). 1.43
Existing use: Vacant Scrubland	
fronting the west side of Radlett Road and is it	te is situated to the rear of residential properties mmediately to the south of Frogmore Home Park. /er forms the site's southern boundary. Beyond the
Relevant Planning History	
No Relevant Planning History.	

Absolute Constraints				
Ancient Woodland(s)*	No	Registered Parks & Garden(s)*	No	
Air Quality Management Area(s)*	No	Ancient Scheduled Monument(s)*	No	
Flood Zone 3B*	Yes (Not Suitable)	Site of Special Scientific Interest*	No	
Local Nature Reserves	No			
	Non-Absolut	e Constraints		
Listed Building(s)*	No	Flood Zone 2*	Yes	
Locally Listed Building(s)*	No	Flood Zone 3*	Yes	
Conservation Area*	Yes	Source Protection Inner Zone (SPZ1)	No	
Archeological Sites Subject to Recording Conditions	No	Source Protection Outer Zone (SPZ2)	Yes	
Archaeological Sites for Local Preservation	No	Source Protection Total Catchment Zone (SPZ3)	Yes	
Metropolitan Green Belt*	Yes	Existing Section 41 NERC Habitat Act 2006 (Cat 1)	No	
Tree Preservation Order(s)	Yes	Existing habitat not currently qualifying under S41 of the NERC Habitat Act 2006 (Cat 2)	Yes	
Public Open Space(s)	No	High priority for habitat creation (Cat 3A)	Yes	
Local Wildlife Sites	No	Medium priority for habitat creation (Cat 3B)	No	
Landscape Character Area(s)	Yes	Lower priority for habitat creation (Cat 3C)	No	
Minerals Safeguarding Area(s) - Brick	No	Regionally Important Geological and Geomorphological Sites	No	
Minerals Safeguarding Area(s) - Sand and Gravel	Yes			

^{*} Constraints shown on constraints map

This site is not suitable. A majority of the site located within Flood Zone 3B and there is no realistic prospect of development outside this constraint.

Availability

Landowner: Private

Site Promoter: DLA Town Planning (Simon Andrews)

Availability Conclusions:

N/A

Achievability

Proposed Use: Housing

Estimated Delivery Timescale (housing): N/A

Potential Number Of Homes: 4

Potential Employment - Land Area (in hectares): N/A

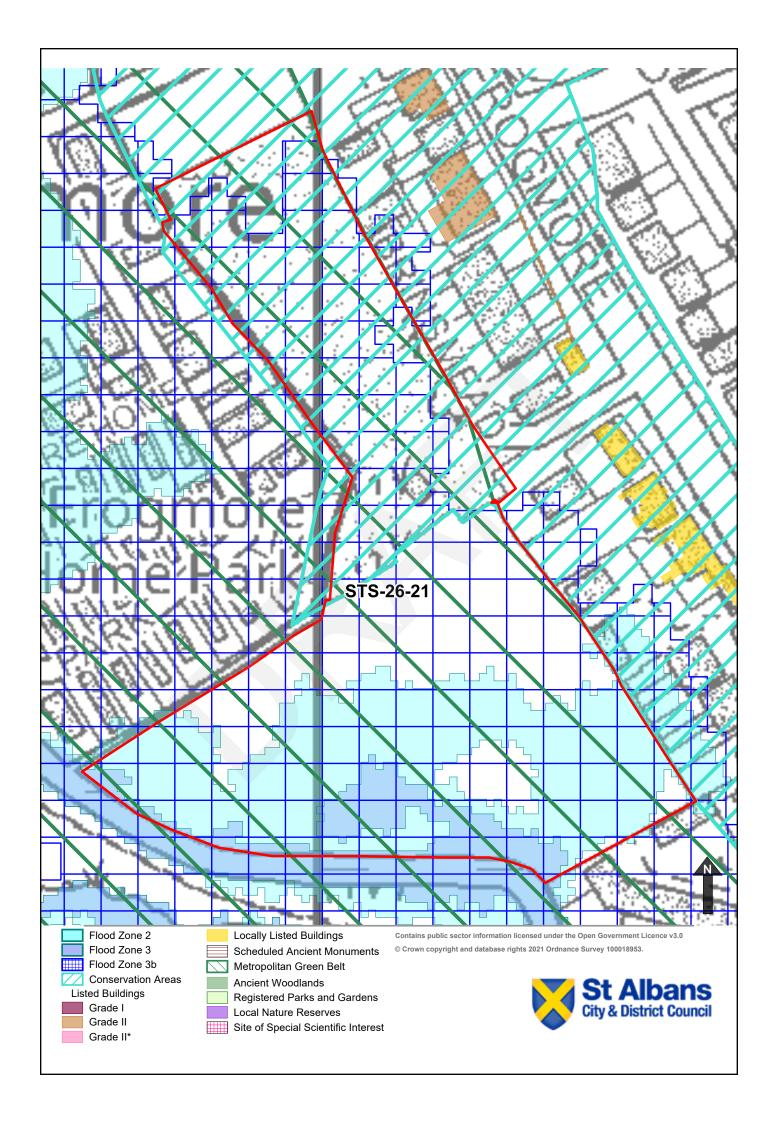
Potential Other Uses - Land Area (in hectares): N/A

Achievability Conclusions:

N/A

Overall Conclusions

The site is not being progressed as it is not considered suitable.



Character of site and surroundings: North Orbital Road is located immediately to the west. Orchard Drive is a residential street which abuts the site's eastern boundary. To the north of the site is a single detached dwelling. A recreation ground and equipped play area are situated to the south of the site. Relevant Planning History 5/2019/2487 Outline application (access only) - Construction of up to 30 dwellings with garages		
Existing use: Vacant Character of site and surroundings: North Orbital Road is located immediately to the west. Orchard Drive is a residential street which abuts the site's eastern boundary. To the north of the site is a single detached dwelling. A recreation ground and equipped play area are situated to the south of the site. Relevant Planning History 5/2019/2487 Outline application (access only) - Construction of up to 30 dwellings with garages and associated parking, landscaping and access works; Decision PENDING.	Site Reference: STS-27-21	Site Address: Land at Orchard Drive
Character of site and surroundings: North Orbital Road is located immediately to the west. Orchard Drive is a residential street which abuts the site's eastern boundary. To the north of the site is a single detached dwelling. A recreation ground and equipped play area are situated to the south of the site. Relevant Planning History 5/2019/2487 Outline application (access only) - Construction of up to 30 dwellings with garages	Parish: St Stephen	Site area (hectares): 0.66
Orchard Drive is a residential street which abuts the site's eastern boundary. To the north of the site is a single detached dwelling. A recreation ground and equipped play area are situated to the south of the site. Relevant Planning History 5/2019/2487 Outline application (access only) - Construction of up to 30 dwellings with garages	Existing use: Vacant	
5/2019/2487 Outline application (access only) - Construction of up to 30 dwellings with garages	Orchard Drive is a residential street which about it is a single detached dwelling. A recreation	uts the site's eastern boundary. To the north of the
5/2019/2487 Outline application (access only) - Construction of up to 30 dwellings with garages		
	Relevant Planning History	

	Absolute (Constraints	
Ancient Woodland(s)*	No	Registered Parks & Garden(s)*	No
Air Quality Management Area(s)*	No	Ancient Scheduled Monument(s)*	No
Flood Zone 3B*	No	Site of Special Scientific Interest*	No
Local Nature Reserves	No		
	Non-Absolut	e Constraints	
Listed Building(s)*	No	Flood Zone 2*	No
Locally Listed Building(s)*	No	Flood Zone 3*	No
Conservation Area*	No	Source Protection Inner Zone (SPZ1)	No
Archeological Sites Subject to Recording Conditions	No	Source Protection Outer Zone (SPZ2)	Yes
Archaeological Sites for Local Preservation	No	Source Protection Total Catchment Zone (SPZ3)	Yes
Metropolitan Green Belt*	Yes	Existing Section 41 NERC Habitat Act 2006 (Cat 1)	No
Tree Preservation Order(s)	No	Existing habitat not currently qualifying under S41 of the NERC Habitat Act 2006 (Cat 2)	Yes
Public Open Space(s)	No	High priority for habitat creation (Cat 3A)	Yes
Local Wildlife Sites	No	Medium priority for habitat creation (Cat 3B)	Yes
Landscape Character Area(s)	No	Lower priority for habitat creation (Cat 3C)	No
Minerals Safeguarding Area(s) - Brick	No	Regionally Important Geological and Geomorphological Sites	No
Minerals Safeguarding Area(s) - Sand and Gravel	Yes		

^{*} Constraints shown on constraints map

At this initial stage, the site is considered to be potentially suitable subject to absolute and non-absolute constraints being reasonably mitigated. Evidence base work, including a Green Belt Review, is underway and may change the site suitability in the future.

<u>Availability</u>

Landowner: Private

Site Promoter: JB Planning Associates (James Delafield)

Availability Conclusions:

Yes. The site has been put forward through the 'call for sites' process, indicating it is available. Currently no known legal or land ownership issues are associated with the site preventing development from coming forward.

Achievability

Proposed Use: Housing

Estimated Delivery Timescale (housing): 1-5 years. (Delivery is subject to the site promoter providing evidence that the site will come forward in the first five years of the Local Plan. This evidence will need to respond to the definition of deliverable and evidence required to prove deliverability as set out in the NPPF and PPG).

Potential Number Of Homes: 25

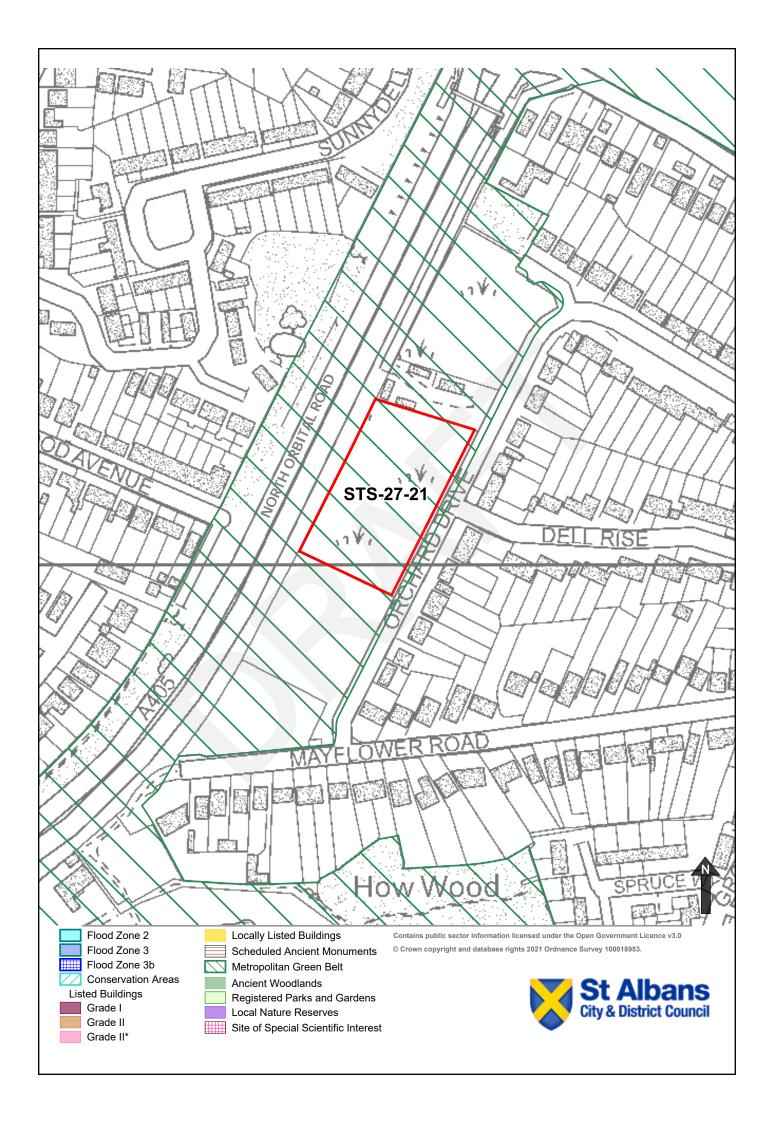
Potential Employment - Land Area (in hectares): N/A

Potential Other Uses - Land Area (in hectares): N/A

Achievability Conclusions:

Yes, at this moment in time there are no known abnormal costs that will affect its viability, such as land contamination. The site is considered to be potentially achievable.

Overall Conclusions



Site Reference: STS-28-21	Site Address: Land at Orchard Drive
Parish: St Stephen	Site area (hectares): 0.49
Existing use: Vacant	
	North Orbital Road is located immediately to the west, Orchard Drive is a residential street which abuts the site's site is a single detached dwelling.
Relevant Planning History	
5/2019/2487 Outline application (access and associated parking, landscaping an	s only) - Construction of up to 30 dwellings with garages nd access works; Decision PENDING.

	Absolute (Constraints	
Ancient Woodland(s)*	No	Registered Parks & Garden(s)*	No
Air Quality Management Area(s)*	No	Ancient Scheduled Monument(s)*	No
Flood Zone 3B*	No	Site of Special Scientific Interest*	No
Local Nature Reserves	No		
	Non-Absolut	e Constraints	
Listed Building(s)*	No	Flood Zone 2*	No
Locally Listed Building(s)*	No	Flood Zone 3*	No
Conservation Area*	No	Source Protection Inner Zone (SPZ1)	No
Archeological Sites Subject to Recording Conditions	No	Source Protection Outer Zone (SPZ2)	Yes
Archaeological Sites for Local Preservation	No	Source Protection Total Catchment Zone (SPZ3)	Yes
Metropolitan Green Belt*	Yes	Existing Section 41 NERC Habitat Act 2006 (Cat 1)	No
Tree Preservation Order(s)	Yes	Existing habitat not currently qualifying under S41 of the NERC Habitat Act 2006 (Cat 2)	No
Public Open Space(s)	No	High priority for habitat creation (Cat 3A)	Yes
Local Wildlife Sites	No	Medium priority for habitat creation (Cat 3B)	Yes
Landscape Character Area(s)	No	Lower priority for habitat creation (Cat 3C)	No
Minerals Safeguarding Area(s) - Brick	No	Regionally Important Geological and Geomorphological Sites	No
Minerals Safeguarding Area(s) - Sand and Gravel	Yes		

Constraints shown on constraints map

At this initial stage, the site is considered to be potentially suitable subject to absolute and non-absolute constraints being reasonably mitigated. Evidence base work, including a Green Belt Review, is underway and may change the site suitability in the future.

<u>Availability</u>

Landowner: Private

Site Promoter: JB Planning Associates (James Delafield)

Availability Conclusions:

Yes. The site has been put forward through the 'call for sites' process, indicating it is available. Currently no known legal or land ownership issues are associated with the site preventing development from coming forward.

Achievability

Proposed Use: Housing

Estimated Delivery Timescale (housing): 1-5 years. (Delivery is subject to the site promoter providing evidence that the site will come forward in the first five years of the Local Plan. This evidence will need to respond to the definition of deliverable and evidence required to prove deliverability as set out in the NPPF and PPG).

Potential Number Of Homes: 20

Potential Employment - Land Area (in hectares): N/A

Potential Other Uses - Land Area (in hectares): N/A

Achievability Conclusions:

Yes, at this moment in time there are no known abnormal costs that will affect its viability, such as land contamination. The site is considered to be potentially achievable.

Overall Conclusions



Parish: St Stephen Site area (hectares): 1.30 Existing use: Scrubland / Grassland Character of site and surroundings: The North Orbital Road is located immediately to the west, with residential properties to the north. Orchard Drive is a residential street which abuts the site's eastern boundary. To the centre of the site is a single detached dwelling. A recreation ground and equipped play area are situated to the south of the site. Relevant Planning History 5/2019/2487 Outline application (access only) - Construction of up to 30 dwellings with garages and associated parking, landscaping and access works; Decision PENDING.	Site Reference: STS-29-21	Site Address: Land at Orchard Drive, How Wood
Character of site and surroundings: The North Orbital Road is located immediately to the west, with residential properties to the north. Orchard Drive is a residential street which abuts the site's eastern boundary. To the centre of the site is a single detached dwelling. A recreation ground and equipped play area are situated to the south of the site. Relevant Planning History 5/2019/2487 Outline application (access only) - Construction of up to 30 dwellings with garages	Parish: St Stephen	Site area (hectares): 1.30
west, with residential properties to the north. Orchard Drive is a residential street which abuts the site's eastern boundary. To the centre of the site is a single detached dwelling. A recreation ground and equipped play area are situated to the south of the site. Relevant Planning History 5/2019/2487 Outline application (access only) - Construction of up to 30 dwellings with garages	Existing use: Scrubland / Grassland	
5/2019/2487 Outline application (access only) - Construction of up to 30 dwellings with garages	west, with residential properties to the no the site's eastern boundary. To the centre	orth. Orchard Drive is a residential street which abuts of the site is a single detached dwelling. A recreation
	Relevant Planning History	

	Absolute (Constraints	
Ancient Woodland(s)*	No	Registered Parks & Garden(s)*	No
Air Quality Management Area(s)*	No	Ancient Scheduled Monument(s)*	No
Flood Zone 3B*	No	Site of Special Scientific Interest*	No
Local Nature Reserves	No		
	Non-Absolut	e Constraints	
Listed Building(s)*	No	Flood Zone 2*	No
Locally Listed Building(s)*	No	Flood Zone 3*	No
Conservation Area*	No	Source Protection Inner Zone (SPZ1)	No
Archeological Sites Subject to Recording Conditions	No	Source Protection Outer Zone (SPZ2)	Yes
Archaeological Sites for Local Preservation	No	Source Protection Total Catchment Zone (SPZ3)	Yes
Metropolitan Green Belt*	Yes	Existing Section 41 NERC Habitat Act 2006 (Cat 1)	No
Tree Preservation Order(s)	Yes	Existing habitat not currently qualifying under S41 of the NERC Habitat Act 2006 (Cat 2)	Yes
Public Open Space(s)	No	High priority for habitat creation (Cat 3A)	Yes
Local Wildlife Sites	No	Medium priority for habitat creation (Cat 3B)	Yes
Landscape Character Area(s)	No	Lower priority for habitat creation (Cat 3C)	No
Minerals Safeguarding Area(s) - Brick	No	Regionally Important Geological and Geomorphological Sites	No
Minerals Safeguarding Area(s) - Sand and Gravel	Yes		

^{*} Constraints shown on constraints map

At this initial stage, the site is considered to be potentially suitable subject to absolute and non-absolute constraints being reasonably mitigated. Evidence base work, including a Green Belt Review, is underway and may change the site suitability in the future.

<u>Availability</u>

Landowner: Private

Site Promoter: JB Planning Associates (James Delafield)

Availability Conclusions:

Yes. The site has been put forward through the 'call for sites' process, indicating it is available. Currently no known legal or land ownership issues are associated with the site preventing development from coming forward.

Achievability

Proposed Use: Housing

Estimated Delivery Timescale (housing): 1-5 years. (Delivery is subject to the site promoter providing evidence that the site will come forward in the first five years of the Local Plan. This evidence will need to respond to the definition of deliverable and evidence required to prove deliverability as set out in the NPPF and PPG).

Potential Number Of Homes: 45

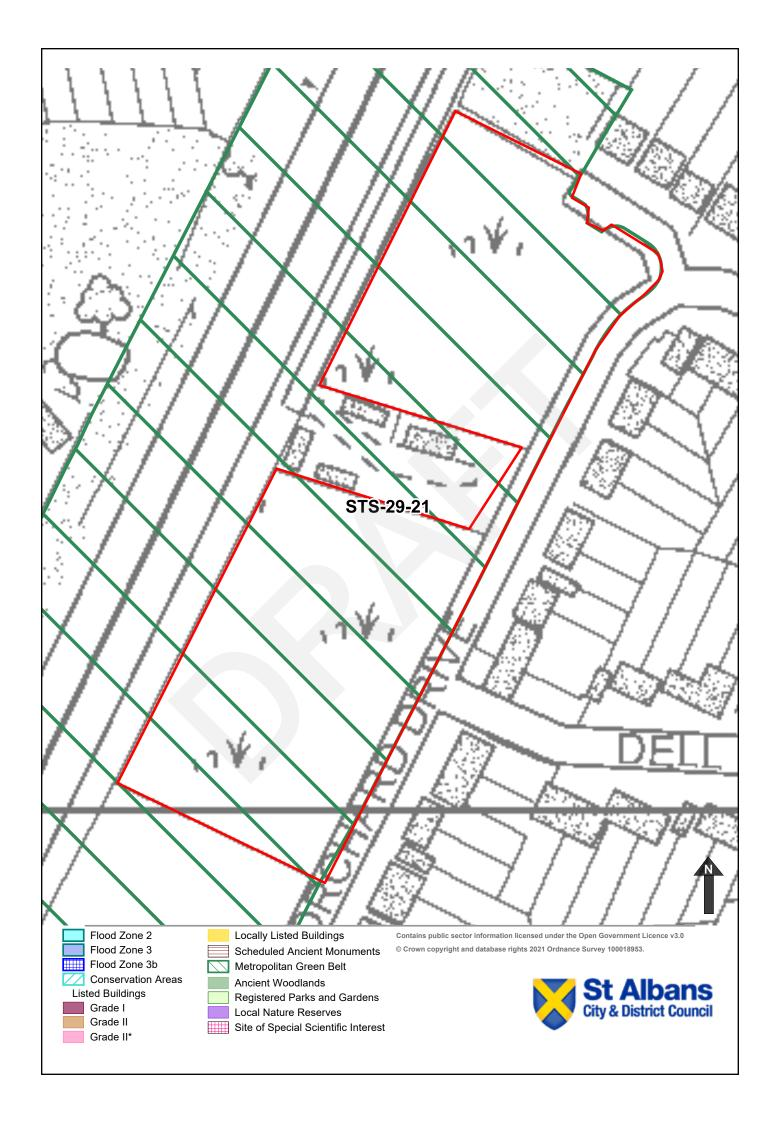
Potential Employment - Land Area (in hectares): N/A

Potential Other Uses - Land Area (in hectares): N/A

Achievability Conclusions:

Yes, at this moment in time there are no known abnormal costs that will affect its viability, such as land contamination. The site is considered to be potentially achievable.

Overall Conclusions



Site Reference: STS-30-21	Site Address: Land North of 5 Acres and South of the M25
Parish: St Stephen	Site area (hectares): 3.07
Existing use: Scrubland	
separated by open space. A405 runs a	M25 runs close to northern boundary of the site, along western boundary of the site. Residential areas and ath. Residential and open field to the east.
Relevant Planning History	
No Relevant Planning History.	

Absolute Constraints				
Ancient Woodland(s)*	No	Registered Parks & Garden(s)*	No	
Air Quality Management Area(s)*	No	Ancient Scheduled Monument(s)*	No	
Flood Zone 3B*	No	Site of Special Scientific Interest*	No	
Local Nature Reserves	No			
	Non-Absolut	e Constraints		
Listed Building(s)*	No	Flood Zone 2*	No	
Locally Listed Building(s)*	No	Flood Zone 3*	No	
Conservation Area*	No	Source Protection Inner Zone (SPZ1)	No	
Archeological Sites Subject to Recording Conditions	No	Source Protection Outer Zone (SPZ2)	Yes	
Archaeological Sites for Local Preservation	No	Source Protection Total Catchment Zone (SPZ3)	Yes	
Metropolitan Green Belt*	Yes	Existing Section 41 NERC Habitat Act 2006 (Cat 1)	No	
Tree Preservation Order(s)	Yes	Existing habitat not currently qualifying under S41 of the NERC Habitat Act 2006 (Cat 2)	No	
Public Open Space(s)	No	High priority for habitat creation (Cat 3A)	Yes	
Local Wildlife Sites	No	Medium priority for habitat creation (Cat 3B)	Yes	
Landscape Character Area(s)	Yes	Lower priority for habitat creation (Cat 3C)	No	
Minerals Safeguarding Area(s) - Brick	No	Regionally Important Geological and Geomorphological Sites	No	
Minerals Safeguarding Area(s) - Sand and Gravel	Yes			

Constraints shown on constraints map

At this initial stage, the site is considered to be potentially suitable subject to absolute and non-absolute constraints being reasonably mitigated. Evidence base work, including a Green Belt Review, is underway and may change the site suitability in the future.

Availability

Landowner: Private

Site Promoter: Asbri Planning (Matthew Gray)

Availability Conclusions:

Yes. The site has been put forward through the 'call for sites' process, indicating it is available. Currently no known legal or land ownership issues are associated with the site preventing development from coming forward.

Achievability

Proposed Use: Other Uses: Road user Services, Hotel and Community Uses

Estimated Delivery Timescale (housing): 1-10 years

Potential Number Of Homes: N/A

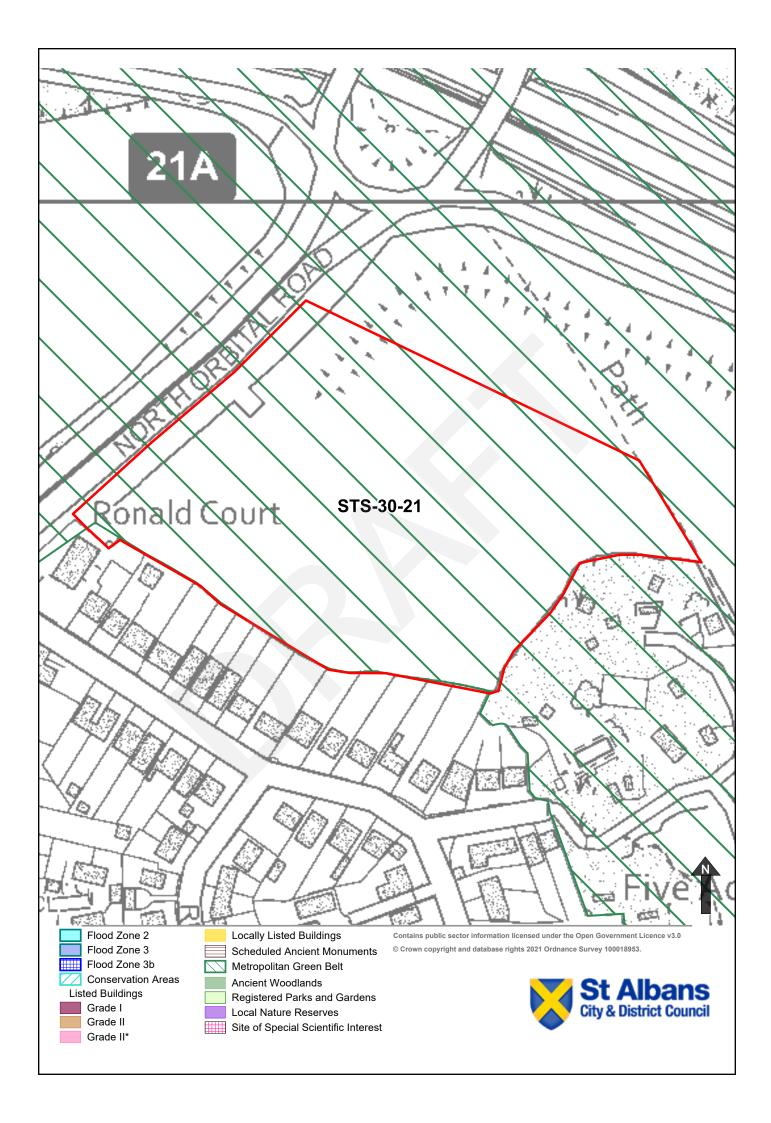
Potential Employment - Land Area (in hectares): N/A

Potential Other Uses - Land Area (in hectares): 3.07

Achievability Conclusions:

Yes, at this moment in time there are no known abnormal costs that will affect its viability, such as land contamination. The site is considered to be potentially achievable.

Overall Conclusions



Site Reference: STS-31-16	Site Address: North of Five Acres, south of the M25, Bricket Wood
Parish: St Stephen	Site area (hectares): 9.34
Existing use: Fallow	
	M25 runs along northern boundary of the site. A405 e. Residential areas and Five Acres wood and naturist d open field to the east.
Relevant Planning History	
No Relevant Planning History.	

Absolute Constraints				
Ancient Woodland(s)*	No	Registered Parks & Garden(s)*	No	
Air Quality Management Area(s)*	No	Ancient Scheduled Monument(s)*	No	
Flood Zone 3B*	No	Site of Special Scientific Interest*	No	
Local Nature Reserves	No			
	Non-Absolut	e Constraints		
Listed Building(s)*	No	Flood Zone 2*	No	
Locally Listed Building(s)*	No	Flood Zone 3*	No	
Conservation Area*	No	Source Protection Inner Zone (SPZ1)	No	
Archeological Sites Subject to Recording Conditions	No	Source Protection Outer Zone (SPZ2)	Yes	
Archaeological Sites for Local Preservation	No	Source Protection Total Catchment Zone (SPZ3)	Yes	
Metropolitan Green Belt*	Yes	Existing Section 41 NERC Habitat Act 2006 (Cat 1)	Yes	
Tree Preservation Order(s)	Yes	Existing habitat not currently qualifying under S41 of the NERC Habitat Act 2006 (Cat 2)	Yes	
Public Open Space(s)	No	High priority for habitat creation (Cat 3A)	Yes	
Local Wildlife Sites	No	Medium priority for habitat creation (Cat 3B)	Yes	
Landscape Character Area(s)	Yes	Lower priority for habitat creation (Cat 3C)	No	
Minerals Safeguarding Area(s) - Brick	No	Regionally Important Geological and Geomorphological Sites	No	
Minerals Safeguarding Area(s) - Sand and Gravel	Yes			

Constraints shown on constraints map

At this initial stage, the site is considered to be potentially suitable subject to absolute and non-absolute constraints being reasonably mitigated. Evidence base work, including a Green Belt Review, is underway and may change the site suitability in the future.

Availability

Landowner: Unknown

Site Promoter: Bidwells (Derek Bromley)

Availability Conclusions:

Yes. The site has been put forward through the 'call for sites' process, indicating it is available. Currently no known legal or land ownership issues are associated with the site preventing development from coming forward.

Achievability

Proposed Use: Housing

Estimated Delivery Timescale (housing): 1-10 years

Potential Number Of Homes: 225

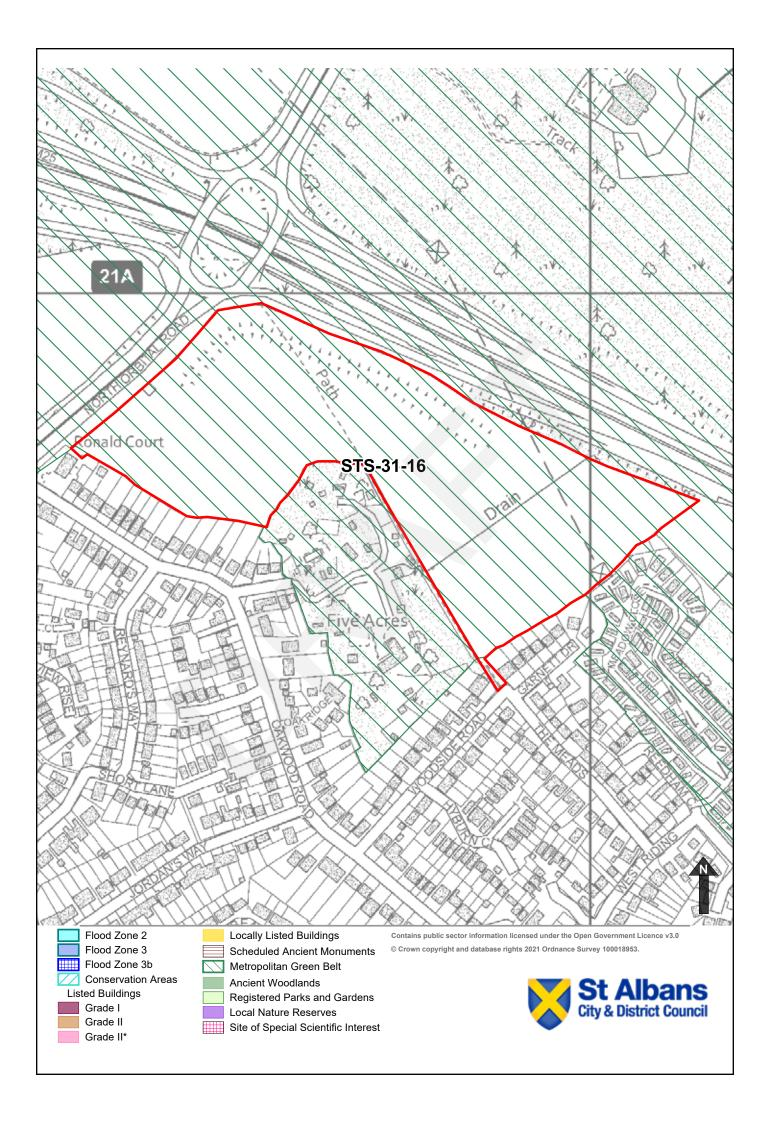
Potential Employment - Land Area (in hectares): N/A

Potential Other Uses - Land Area (in hectares): N/A

Achievability Conclusions:

Yes, at this moment in time there are no known abnormal costs that will affect its viability, such as land contamination. The site is considered to be potentially achievable.

Overall Conclusions



Site Reference: STS-31-21	Site Address: Land to the N Bricket Wood, bounded by the M25 and A405 North Orbital
Parish: St Stephen	Site area (hectares): 5.85
Existing use: Vacant	
	M25 runs along northern boundary of the site. Five Acres uth. Residential and open field to the east.
Relevant Planning History	
No Relevant Planning History.	

Absolute Constraints				
Ancient Woodland(s)*	No	Registered Parks & Garden(s)*	No	
Air Quality Management Area(s)*	No	Ancient Scheduled Monument(s)*	No	
Flood Zone 3B*	No	Site of Special Scientific Interest*	No	
Local Nature Reserves	No			
	Non-Absolut	e Constraints		
Listed Building(s)*	No	Flood Zone 2*	No	
Locally Listed Building(s)*	No	Flood Zone 3*	No	
Conservation Area*	No	Source Protection Inner Zone (SPZ1)	No	
Archeological Sites Subject to Recording Conditions	No	Source Protection Outer Zone (SPZ2)	Yes	
Archaeological Sites for Local Preservation	No	Source Protection Total Catchment Zone (SPZ3)	Yes	
Metropolitan Green Belt*	Yes	Existing Section 41 NERC Habitat Act 2006 (Cat 1)	Yes	
Tree Preservation Order(s)	No	Existing habitat not currently qualifying under S41 of the NERC Habitat Act 2006 (Cat 2)	No	
Public Open Space(s)	No	High priority for habitat creation (Cat 3A)	Yes	
Local Wildlife Sites	No	Medium priority for habitat creation (Cat 3B)	Yes	
Landscape Character Area(s)	Yes	Lower priority for habitat creation (Cat 3C)	No	
Minerals Safeguarding Area(s) - Brick	No	Regionally Important Geological and Geomorphological Sites	No	
Minerals Safeguarding Area(s) - Sand and Gravel	Yes			

^{*} Constraints shown on constraints map

At this initial stage, the site is considered to be potentially suitable subject to absolute and non-absolute constraints being reasonably mitigated. Evidence base work, including a Green Belt Review, is underway and may change the site suitability in the future.

Availability

Landowner: Private

Site Promoter: AD Practice Ltd (David Parry)

Availability Conclusions:

Yes. The site has been put forward through the 'call for sites' process, indicating it is available. Currently no known legal or land ownership issues are associated with the site preventing development from coming forward.

Achievability

Proposed Use: Other Uses: Community Use

Estimated Delivery Timescale (housing): 1-15 years

Potential Number Of Homes: N/A

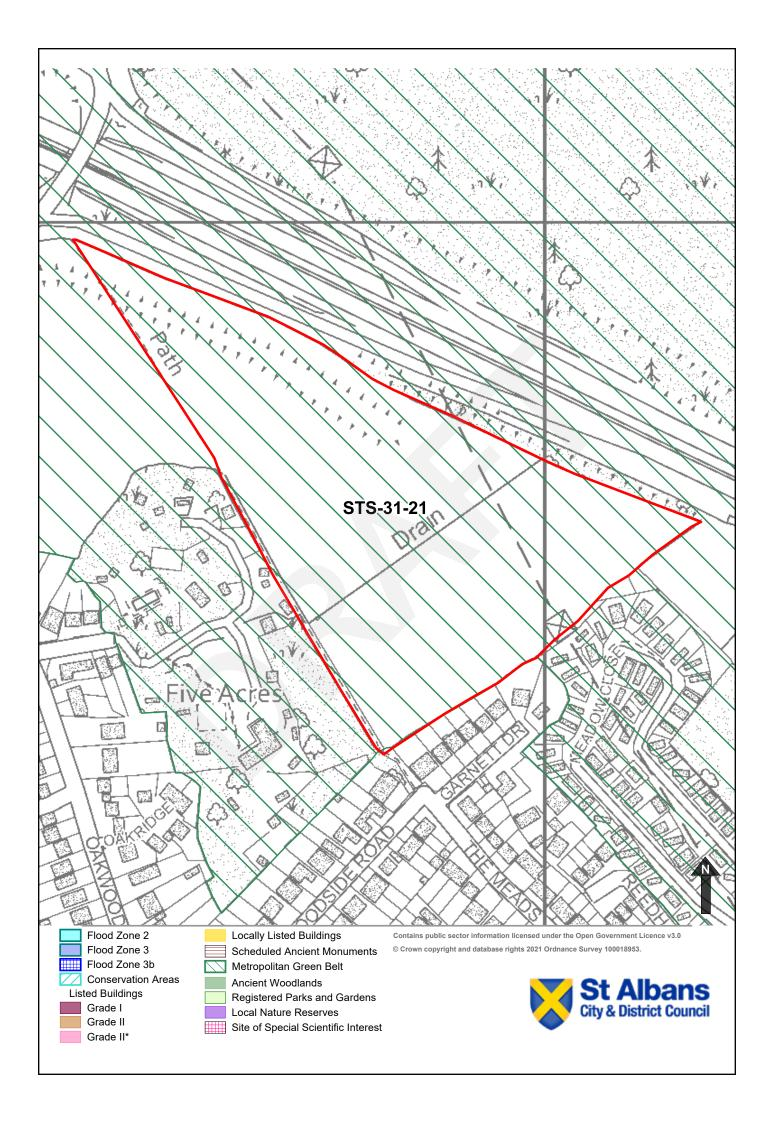
Potential Employment - Land Area (in hectares): N/A

Potential Other Uses - Land Area (in hectares): 5.85

Achievability Conclusions:

Yes, at this moment in time there are no known abnormal costs that will affect its viability, such as land contamination. The site is considered to be potentially achievable.

Overall Conclusions



Site Reference: STS-32-18	Site Address: Between Tippendell Lane and Orchard Drive, How Wood
Parish: St Stephen	Site area (hectares): 2.32
Existing use: Vacant / Church	
Drive to the south and Penn Road to the	Site is bounded by Tippendell Lane to the north, Orchard ne east. Residential properties lie to the south and west of the north of Tippendell Lane. Park Street Baptist Church ne site with access from Penn Road
Relevant Planning History	
No Relevant Planning History.	

Absolute Constraints			
Ancient Woodland(s)*	No	Registered Parks & Garden(s)*	No
Air Quality Management Area(s)*	No	Ancient Scheduled Monument(s)*	No
Flood Zone 3B*	No	Site of Special Scientific Interest*	No
Local Nature Reserves	No		
	Non-Absolut	e Constraints	
Listed Building(s)*	No	Flood Zone 2*	No
Locally Listed Building(s)*	No	Flood Zone 3*	No
Conservation Area*	No	Source Protection Inner Zone (SPZ1)	No
Archeological Sites Subject to Recording Conditions	No	Source Protection Outer Zone (SPZ2)	Yes
Archaeological Sites for Local Preservation	No	Source Protection Total Catchment Zone (SPZ3)	Yes
Metropolitan Green Belt*	Yes	Existing Section 41 NERC Habitat Act 2006 (Cat 1)	No
Tree Preservation Order(s)	No	Existing habitat not currently qualifying under S41 of the NERC Habitat Act 2006 (Cat 2)	No
Public Open Space(s)	No	High priority for habitat creation (Cat 3A)	No
Local Wildlife Sites	No	Medium priority for habitat creation (Cat 3B)	Yes
Landscape Character Area(s)	Yes	Lower priority for habitat creation (Cat 3C)	No
Minerals Safeguarding Area(s) - Brick	No	Regionally Important Geological and Geomorphological Sites	No
Minerals Safeguarding Area(s) - Sand and Gravel	Yes		

Constraints shown on constraints map

At this initial stage, the site is considered to be potentially suitable subject to absolute and non-absolute constraints being reasonably mitigated. Evidence base work, including a Green Belt Review, is underway and may change the site suitability in the future.

Availability

Landowner: Unknown

Site Promoter: DLA Town Planning (Simon Andrews)

Availability Conclusions:

Yes. The site has been put forward through the 'call for sites' process, indicating it is available. Currently no known legal or land ownership issues are associated with the site preventing development from coming forward.

Achievability

Proposed Use: Housing

Estimated Delivery Timescale (housing): 1-10 years

Potential Number Of Homes: 60

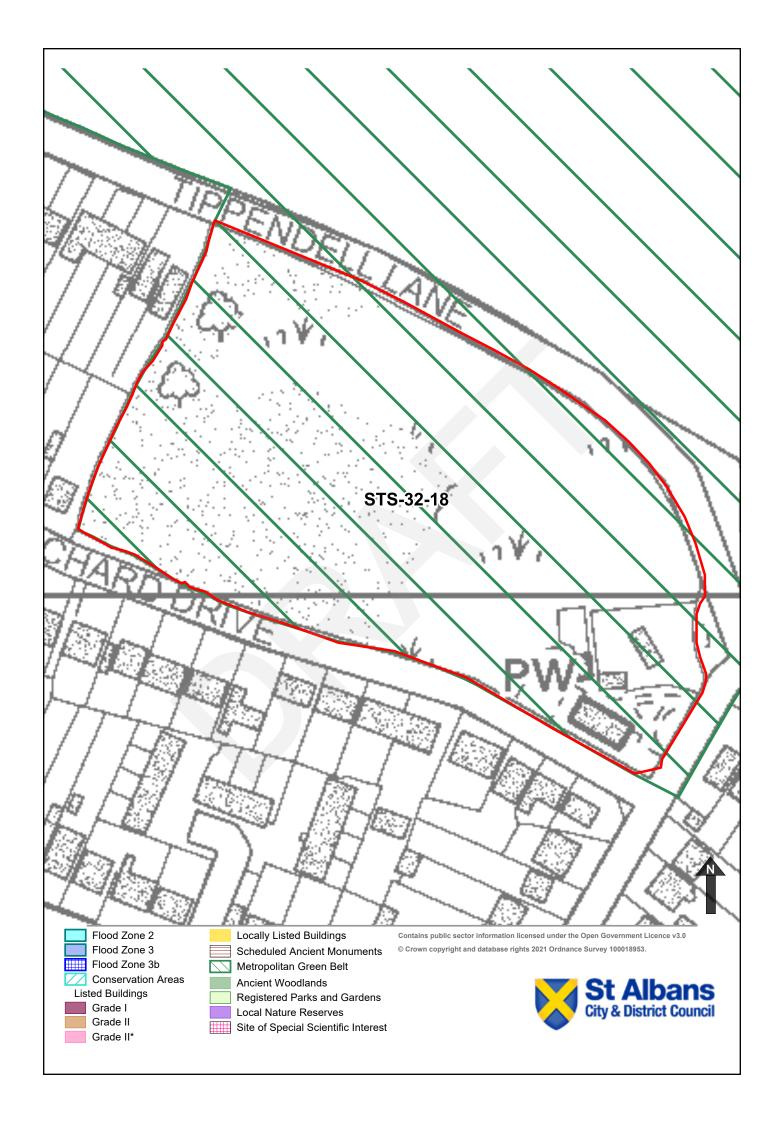
Potential Employment - Land Area (in hectares): N/A

Potential Other Uses - Land Area (in hectares): N/A

Achievability Conclusions:

Yes, at this moment in time there are no known abnormal costs that will affect its viability, such as land contamination. The site is considered to be potentially achievable.

Overall Conclusions



Site Reference: STS-33-17	Site Address: Harperbury Hospital, Harper Lane, London Colney
Parish: St Stephen	Site area (hectares): 46.02
Existing use: Redundant hospital buildings	
Character of site and surroundings: Open of wooded areas, to the east, south and west. Ha	Green Belt, predominantly arable fields, with some arper Lane and some housing to the north.
Dala and Diana a	
Relevant Planning History	
5/2015/0990, Comprehensive redevelopment i buildings, structures and hardstanding and ere	

	Absolute (Constraints	
Ancient Woodland(s)*	No	Registered Parks & Garden(s)*	No
Air Quality Management Area(s)*	No	Ancient Scheduled Monument(s)*	No
Flood Zone 3B*	No	Site of Special Scientific Interest*	No
Local Nature Reserves	No		
	Non-Absolut	e Constraints	
Listed Building(s)*	No	Flood Zone 2*	No
Locally Listed Building(s)*	No	Flood Zone 3*	No
Conservation Area*	No	Source Protection Inner Zone (SPZ1)	No
Archeological Sites Subject to Recording Conditions	No	Source Protection Outer Zone (SPZ2)	No
Archaeological Sites for Local Preservation	No	Source Protection Total Catchment Zone (SPZ3)	Yes
Metropolitan Green Belt*	Yes	Existing Section 41 NERC Habitat Act 2006 (Cat 1)	Yes
Tree Preservation Order(s)	Yes	Existing habitat not currently qualifying under S41 of the NERC Habitat Act 2006 (Cat 2)	Yes
Public Open Space(s)	No	High priority for habitat creation (Cat 3A)	Yes
Local Wildlife Sites	Yes	Medium priority for habitat creation (Cat 3B)	Yes
Landscape Character Area(s)	Yes	Lower priority for habitat creation (Cat 3C)	No
Minerals Safeguarding Area(s) - Brick	No	Regionally Important Geological and Geomorphological Sites	No
Minerals Safeguarding Area(s) - Sand and Gravel	Yes		

^{*} Constraints shown on constraints map

At this initial stage, the site is considered to be potentially suitable subject to absolute and non-absolute constraints being reasonably mitigated. Evidence base work, including a Green Belt Review, is underway and may change the site suitability in the future.

<u>Availability</u>

Landowner: Public/Private

Site Promoter: Bloor Homes (Emily Hale)

Availability Conclusions:

Yes. The site has been put forward through the 'call for sites' process, indicating it is available. Currently no known legal or land ownership issues are associated with the site preventing development from coming forward.

Achievability

Proposed Use: Housing

Estimated Delivery Timescale (housing): 6-20 years

Potential Number Of Homes: 695

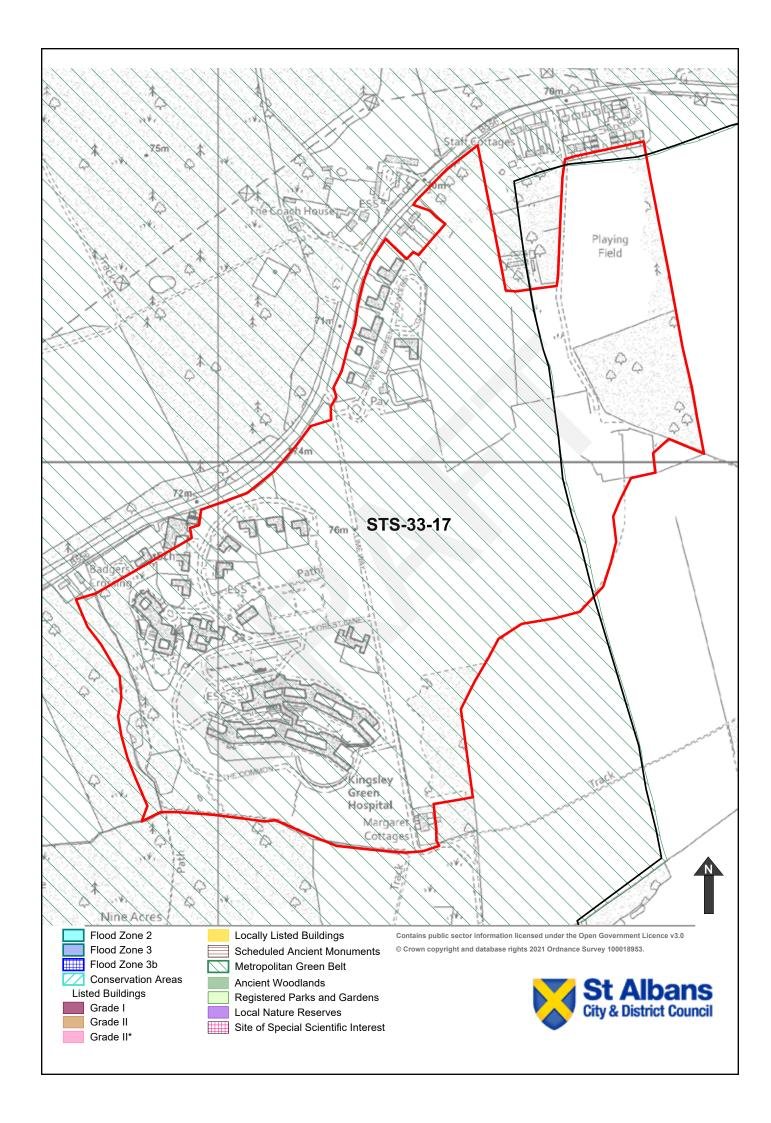
Potential Employment - Land Area (in hectares): N/A

Potential Other Uses - Land Area (in hectares): N/A

Achievability Conclusions:

Yes, at this moment in time there are no known abnormal costs that will affect its viability, such as land contamination. The site is considered to be potentially achievable.

Overall Conclusions



Site Reference: STS-33-18	Site Address: Land at Harperbury Hospital,
Site Reference. 313-33-16	Harper Lane, Shenley
	Tranper Lane, orientey
Parish: St Stephen	Site area (hectares): 10.57
Turism. Of Otophen	one area (nectares): 10.07
Existing use: Vacant Hospital / Agricultu	ure
	arper Lane with open field to the north. Harperbury
	viously approved housing built directly to the hospital
site directly to the east.	
Relevant Planning History	
	nent including demolition and removal of existing
buildings, structures and nardstanding an	d erection of 206 dwellings; Approved 26/05/2017

Absolute Constraints			
Ancient Woodland(s)*	No	Registered Parks & Garden(s)*	No
Air Quality Management Area(s)*	No	Ancient Scheduled Monument(s)*	No
Flood Zone 3B*	No	Site of Special Scientific Interest*	No
Local Nature Reserves	No		
	Non-Absolut	e Constraints	
Listed Building(s)*	No	Flood Zone 2*	No
Locally Listed Building(s)*	No	Flood Zone 3*	No
Conservation Area*	No	Source Protection Inner Zone (SPZ1)	No
Archeological Sites Subject to Recording Conditions	No	Source Protection Outer Zone (SPZ2)	No
Archaeological Sites for Local Preservation	No	Source Protection Total Catchment Zone (SPZ3)	Yes
Metropolitan Green Belt*	Yes	Existing Section 41 NERC Habitat Act 2006 (Cat 1)	No
Tree Preservation Order(s)	Yes	Existing habitat not currently qualifying under S41 of the NERC Habitat Act 2006 (Cat 2)	No
Public Open Space(s)	No	High priority for habitat creation (Cat 3A)	Yes
Local Wildlife Sites	No	Medium priority for habitat creation (Cat 3B)	Yes
Landscape Character Area(s)	Yes	Lower priority for habitat creation (Cat 3C)	No
Minerals Safeguarding Area(s) - Brick	No	Regionally Important Geological and Geomorphological Sites	No
Minerals Safeguarding Area(s) - Sand and Gravel	Yes		

Constraints shown on constraints map

At this initial stage, the site is considered to be potentially suitable subject to absolute and non-absolute constraints being reasonably mitigated. Evidence base work, including a Green Belt Review, is underway and may change the site suitability in the future.

Availability

Landowner:

Site Promoter: Pegasus Group (Sarah Hamilton-Foyn)

Availability Conclusions:

Yes. The site has been put forward through the 'call for sites' process, indicating it is available. Currently no known legal or land ownership issues are associated with the site preventing development from coming forward.

Achievability

Proposed Use: Housing

Estimated Delivery Timescale (housing): 1-10 years

Potential Number Of Homes: 50

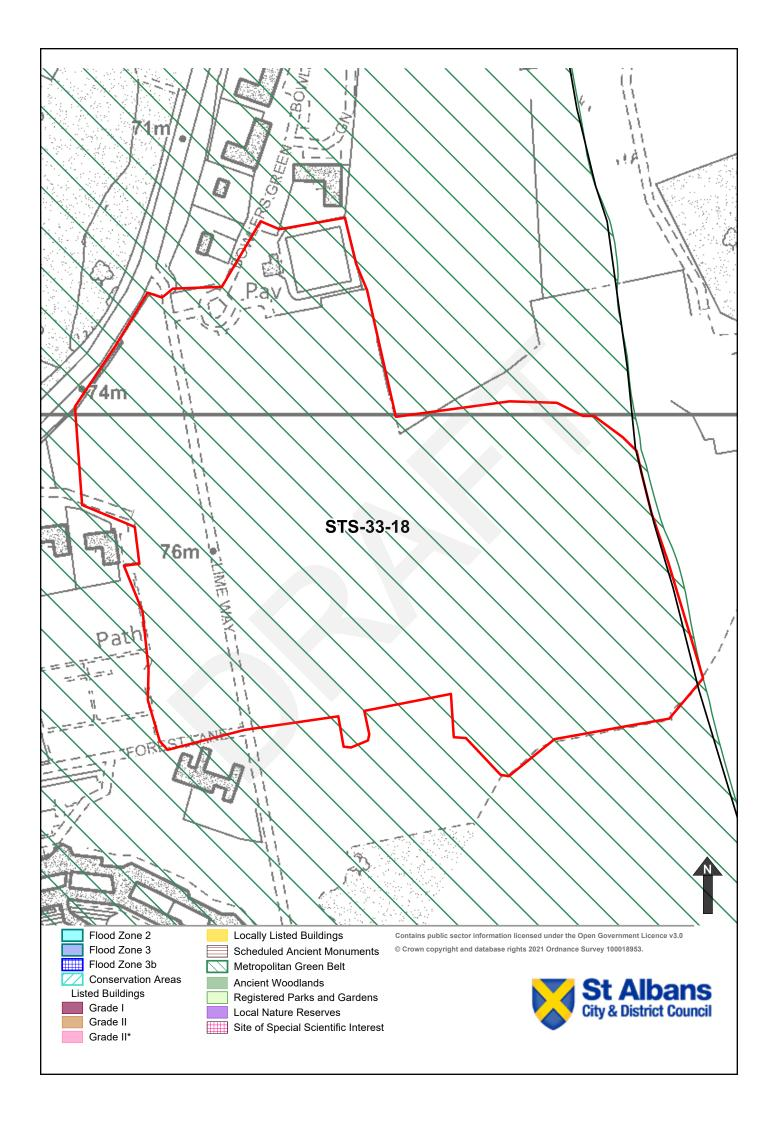
Potential Employment - Land Area (in hectares): N/A

Potential Other Uses - Land Area (in hectares): N/A

Achievability Conclusions:

Yes, at this moment in time there are no known abnormal costs that will affect its viability, such as land contamination. The site is considered to be potentially achievable.

Overall Conclusions



Site Reference: STS-34-18	Site Address: Harper Green Garden Village
Parish: St Stephen	Site area (hectares): 140.70
Existing use: Redundant hospital / Farn	mland / woodland
wooded areas, to the east, south and we	Open Green Belt, predominantly arable fields, with some est. Part of Harperbury Hospital site, Harper Lane and undary with Hertsmere, with Shenleybury located along
Relevant Planning History	
	ment including demolition and removal of existing and erection of 206 dwellings; Approved 26/05/2017

Absolute Constraints			
Ancient Woodland(s)*	No	Registered Parks & Garden(s)*	No
Air Quality Management Area(s)*	No	Ancient Scheduled Monument(s)*	No
Flood Zone 3B*	No	Site of Special Scientific Interest*	No
Local Nature Reserves	No		
	Non-Absolut	e Constraints	
Listed Building(s)*	No	Flood Zone 2*	No
Locally Listed Building(s)*	No	Flood Zone 3*	No
Conservation Area*	No	Source Protection Inner Zone (SPZ1)	Yes
Archeological Sites Subject to Recording Conditions	Yes	Source Protection Outer Zone (SPZ2)	Yes
Archaeological Sites for Local Preservation	No	Source Protection Total Catchment Zone (SPZ3)	Yes
Metropolitan Green Belt*	Yes	Existing Section 41 NERC Habitat Act 2006 (Cat 1)	Yes
Tree Preservation Order(s)	Yes	Existing habitat not currently qualifying under S41 of the NERC Habitat Act 2006 (Cat 2)	Yes
Public Open Space(s)	No	High priority for habitat creation (Cat 3A)	Yes
Local Wildlife Sites	Yes	Medium priority for habitat creation (Cat 3B)	Yes
Landscape Character Area(s)	Yes	Lower priority for habitat creation (Cat 3C)	No
Minerals Safeguarding Area(s) - Brick	No	Regionally Important Geological and Geomorphological Sites	No
Minerals Safeguarding Area(s) - Sand and Gravel	Yes		

^{*} Constraints shown on constraints map

At this initial stage, the site is considered to be potentially suitable subject to absolute and non-absolute constraints being reasonably mitigated. Evidence base work, including a Green Belt Review, is underway and may change the site suitability in the future.

Availability

Landowner: Private

Site Promoter: Pegasus Group (Sarah Hamilton-Foyn)

Availability Conclusions:

Yes. The site has been put forward through the 'call for sites' process, indicating it is available. Currently no known legal or land ownership issues are associated with the site preventing development from coming forward.

Achievability

Proposed Use: Housing

Estimated Delivery Timescale (housing): 6-20 years

Potential Number Of Homes: 995

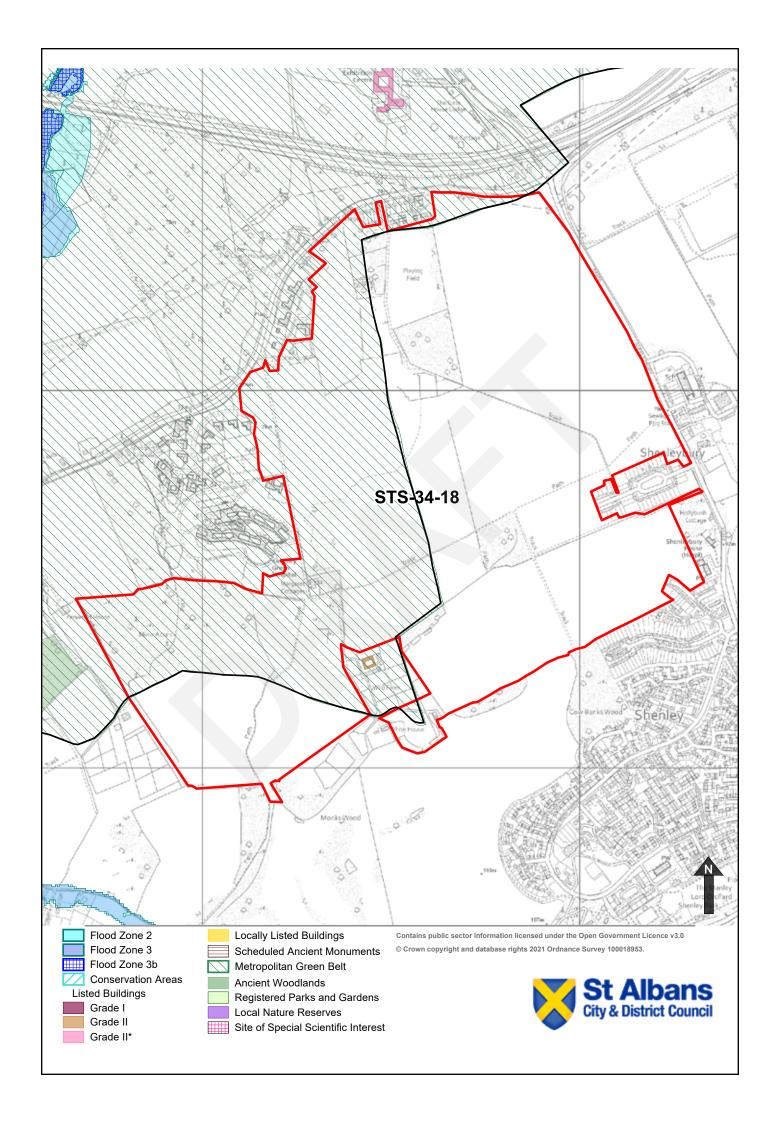
Potential Employment - Land Area (in hectares): N/A

Potential Other Uses - Land Area (in hectares): N/A

Achievability Conclusions:

Yes, at this moment in time there are no known abnormal costs that will affect its viability, such as land contamination. The site is considered to be potentially achievable.

Overall Conclusions



Cita Deference: CTC 24 24	Cite Address I and at Harmarhum I legnital
Site Reference: STS-34-21	Site Address: Land at Harperbury Hospital,
	Harper Lane
Bowleto Ot Otanikan	0:45 avec (handows), 00 00
Parish: St Stephen	Site area (hectares): 92.89
Existing use: Vacant Hospital	
Existing use. Vacant Hospital	
Character of site and surroundings: O	pen Green Belt, predominantly arable fields, with some
	st. Part of Harperbury Hospital site, Harper Lane and
	ndary with Hertsmere, with Shenleybury located along
the eastern boundary.	
•	
Relevant Planning History	
E/201E/0000 Comprehensive redevelopm	cont including domelition and removal of existing
	nent including demolition and removal of existing derection of 206 dwellings; Approved 26/05/2017
buildings, structures and hardstanding and	a election of 200 dwellings, Approved 20/03/2017

Absolute Constraints			
Ancient Woodland(s)*	No	Registered Parks & Garden(s)*	No
Air Quality Management Area(s)*	No	Ancient Scheduled Monument(s)*	No
Flood Zone 3B*	No	Site of Special Scientific Interest*	No
Local Nature Reserves	No		
	Non-Absolut	e Constraints	
Listed Building(s)*	No	Flood Zone 2*	No
Locally Listed Building(s)*	No	Flood Zone 3*	No
Conservation Area*	No	Source Protection Inner Zone (SPZ1)	Yes
Archeological Sites Subject to Recording Conditions	Yes	Source Protection Outer Zone (SPZ2)	Yes
Archaeological Sites for Local Preservation	No	Source Protection Total Catchment Zone (SPZ3)	Yes
Metropolitan Green Belt*	Yes	Existing Section 41 NERC Habitat Act 2006 (Cat 1)	Yes
Tree Preservation Order(s)	Yes	Existing habitat not currently qualifying under S41 of the NERC Habitat Act 2006 (Cat 2)	Yes
Public Open Space(s)	No	High priority for habitat creation (Cat 3A)	Yes
Local Wildlife Sites	Yes	Medium priority for habitat creation (Cat 3B)	Yes
Landscape Character Area(s)	Yes	Lower priority for habitat creation (Cat 3C)	No
Minerals Safeguarding Area(s) - Brick	No	Regionally Important Geological and Geomorphological Sites	No
Minerals Safeguarding Area(s) - Sand and Gravel	Yes		

^{*} Constraints shown on constraints map

At this initial stage, the site is considered to be potentially suitable subject to absolute and non-absolute constraints being reasonably mitigated. Evidence base work, including a Green Belt Review, is underway and may change the site suitability in the future.

<u>Availability</u>

Landowner: Private

Site Promoter: Pegasus Group (Sarah Hamilton-Foyn)

Availability Conclusions:

Yes. The site has been put forward through the 'call for sites' process, indicating it is available. Currently no known legal or land ownership issues are associated with the site preventing development from coming forward.

Achievability

Proposed Use: Housing, Education: Primary School; Local Centre, Medical Centre

Estimated Delivery Timescale (housing): 6-20 years

Potential Number Of Homes: 965

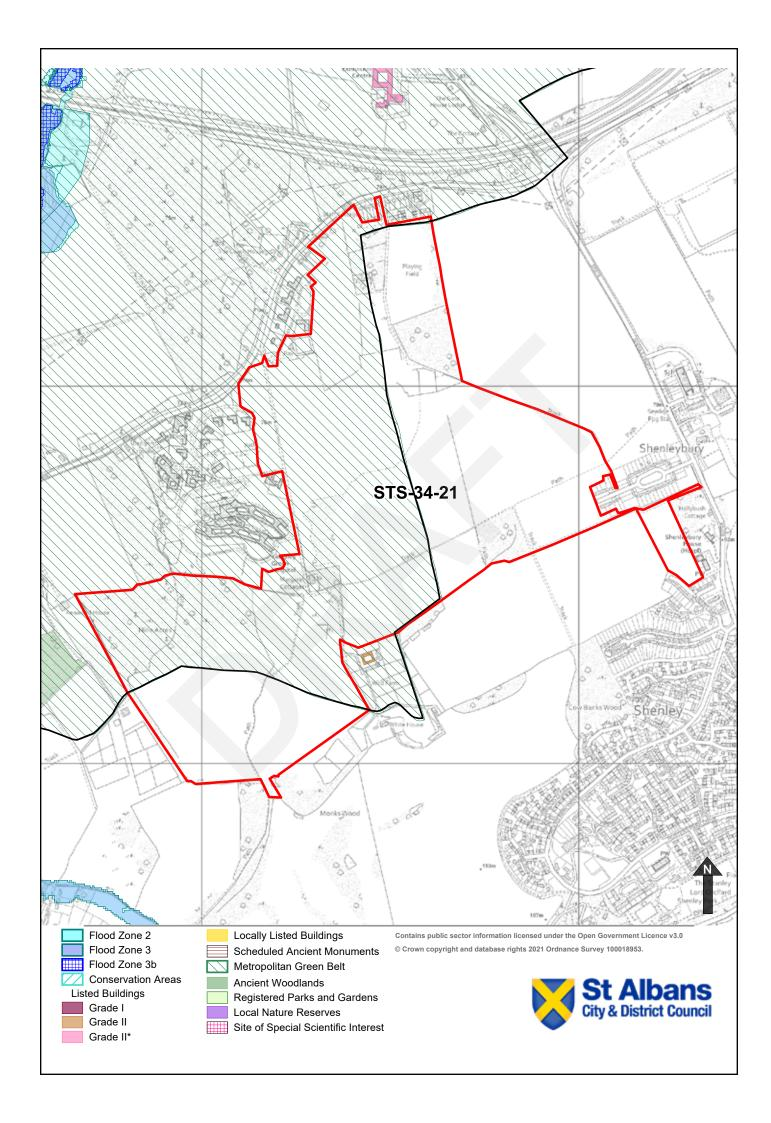
Potential Employment - Land Area (in hectares): N/A

Potential Other Uses - Land Area (in hectares): Not specified

Achievability Conclusions:

Yes, at this moment in time there are no known abnormal costs that will affect its viability, such as land contamination. The site is considered to be potentially achievable.

Overall Conclusions



Site Reference: STS-35-16	Site Address: South of Burydell Lane, east of the River Ver
Parish: St Stephen	Site area (hectares): 2.00
Existing use: Vacant	
which are allotments. The river Ver follow	urydell Lane is located to the north of the site, beyond vs the western boundary of the site, with residential estate is located to the rear, with open fields to the
Relevant Planning History	
No Relevant Planning History.	

Absolute Constraints			
Ancient Woodland(s)*	No	Registered Parks & Garden(s)*	No
Air Quality Management Area(s)*	No	Ancient Scheduled Monument(s)*	No
Flood Zone 3B*	Yes	Site of Special Scientific Interest*	No
Local Nature Reserves	No		
	Non-Absolut	e Constraints	
Listed Building(s)*	No	Flood Zone 2*	Yes
Locally Listed Building(s)*	Yes	Flood Zone 3*	Yes
Conservation Area*	Yes	Source Protection Inner Zone (SPZ1)	No
Archeological Sites Subject to Recording Conditions	No	Source Protection Outer Zone (SPZ2)	Yes
Archaeological Sites for Local Preservation	No	Source Protection Total Catchment Zone (SPZ3)	Yes
Metropolitan Green Belt*	Yes	Existing Section 41 NERC Habitat Act 2006 (Cat 1)	Yes
Tree Preservation Order(s)	Yes	Existing habitat not currently qualifying under S41 of the NERC Habitat Act 2006 (Cat 2)	Yes
Public Open Space(s)	No	High priority for habitat creation (Cat 3A)	Yes
Local Wildlife Sites	Yes	Medium priority for habitat creation (Cat 3B)	No
Landscape Character Area(s)	Yes	Lower priority for habitat creation (Cat 3C)	No
Minerals Safeguarding Area(s) - Brick	No	Regionally Important Geological and Geomorphological Sites	No
Minerals Safeguarding Area(s) - Sand and Gravel	Yes		

Constraints shown on constraints map

At this initial stage, the site is considered to be potentially suitable subject to absolute and non-absolute constraints being reasonably mitigated. Evidence base work, including a Green Belt Review, is underway and may change the site suitability in the future.

<u>Availability</u>

Landowner: Private

Site Promoter: DLA Town Planning

Availability Conclusions:

Yes. The site has been put forward through the 'call for sites' process, indicating it is available. Currently no known legal or land ownership issues are associated with the site preventing development from coming forward.

Achievability

Proposed Use: Housing

Estimated Delivery Timescale (housing): 1-10 years

Potential Number Of Homes: 65

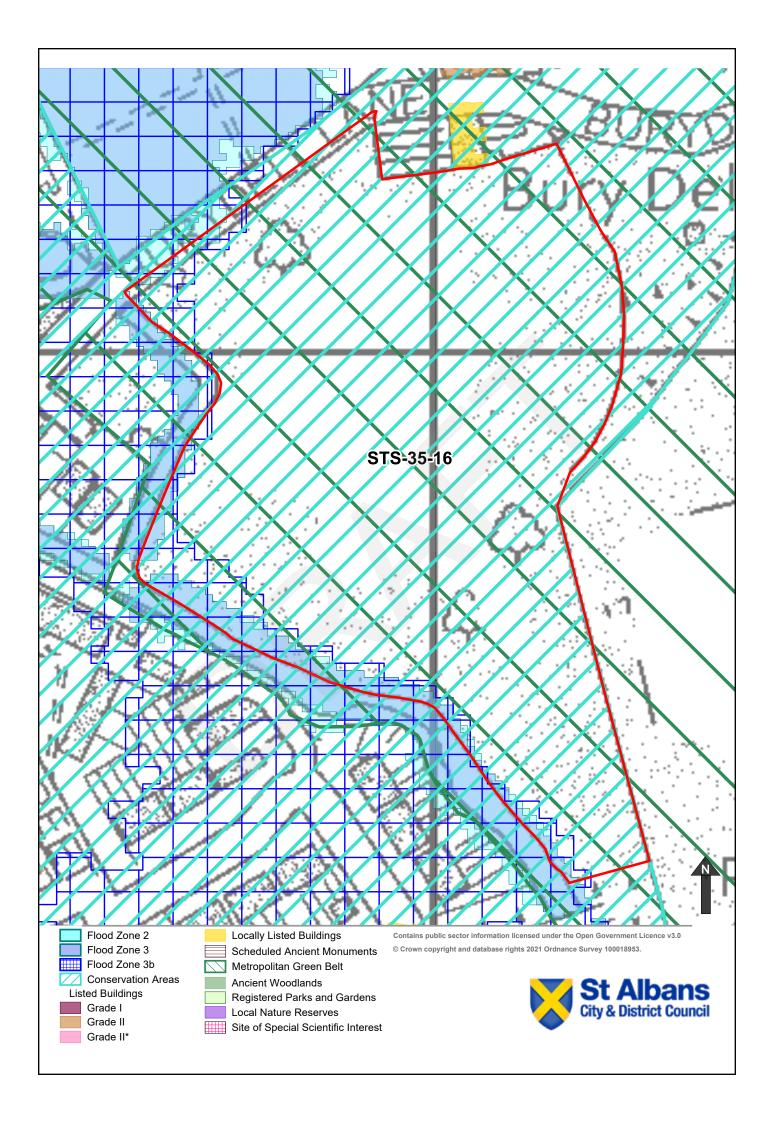
Potential Employment - Land Area (in hectares): N/A

Potential Other Uses - Land Area (in hectares): N/A

Achievability Conclusions:

Yes, at this moment in time there are no known abnormal costs that will affect its viability, such as land contamination. The site is considered to be potentially achievable.

Overall Conclusions



Site Reference: STS-35-21	Site Address: Land South of Burydell Lane, Park Street
Parish: St Stephen	Site area (hectares): 2.06
Existing use: Grassland / Scrubland	
which are allotments. The river Ver follow	Burydell Lane is located to the north of the site, beyond ows the western boundary of the site, with residential all estate is located to the rear, with open fields to the
Relevant Planning History	
No Relevant Planning History.	

Absolute Constraints			
Ancient Woodland(s)*	No	Registered Parks & Garden(s)*	No
Air Quality Management Area(s)*	No	Ancient Scheduled Monument(s)*	No
Flood Zone 3B*	Yes	Site of Special Scientific Interest*	No
Local Nature Reserves	No		
	Non-Absolut	e Constraints	
Listed Building(s)*	No	Flood Zone 2*	Yes
Locally Listed Building(s)*	Yes	Flood Zone 3*	Yes
Conservation Area*	Yes	Source Protection Inner Zone (SPZ1)	No
Archeological Sites Subject to Recording Conditions	No	Source Protection Outer Zone (SPZ2)	Yes
Archaeological Sites for Local Preservation	No	Source Protection Total Catchment Zone (SPZ3)	Yes
Metropolitan Green Belt*	Yes	Existing Section 41 NERC Habitat Act 2006 (Cat 1)	Yes
Tree Preservation Order(s)	Yes	Existing habitat not currently qualifying under S41 of the NERC Habitat Act 2006 (Cat 2)	Yes
Public Open Space(s)	No	High priority for habitat creation (Cat 3A)	Yes
Local Wildlife Sites	Yes	Medium priority for habitat creation (Cat 3B)	No
Landscape Character Area(s)	Yes	Lower priority for habitat creation (Cat 3C)	No
Minerals Safeguarding Area(s) - Brick	No	Regionally Important Geological and Geomorphological Sites	No
Minerals Safeguarding Area(s) - Sand and Gravel	Yes		

Constraints shown on constraints map

At this initial stage, the site is considered to be potentially suitable subject to absolute and non-absolute constraints being reasonably mitigated. Evidence base work, including a Green Belt Review, is underway and may change the site suitability in the future.

Availability

Landowner: Unknown

Site Promoter: NL Jones Planning (Neil Jones)

Availability Conclusions:

Yes. The site has been put forward through the 'call for sites' process, indicating it is available. Currently no known legal or land ownership issues are associated with the site preventing development from coming forward.

Achievability

Proposed Use: Housing

Estimated Delivery Timescale (housing): 1-10 years

Potential Number Of Homes: 65

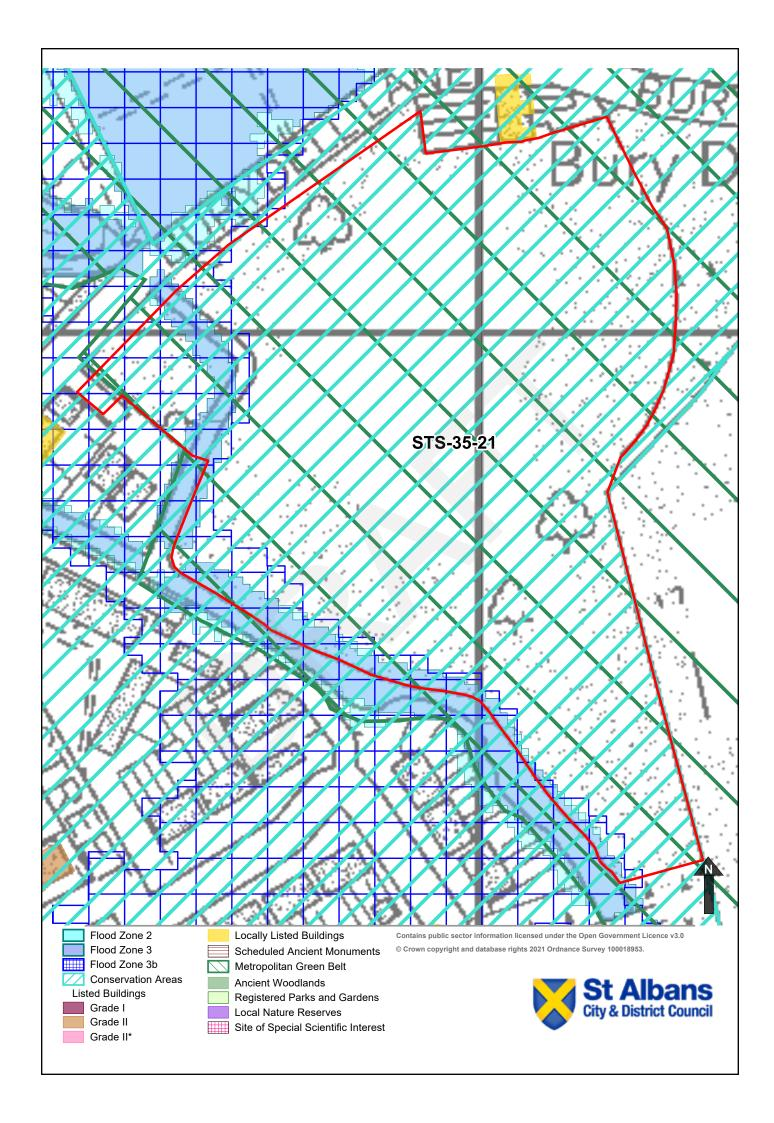
Potential Employment - Land Area (in hectares): N/A

Potential Other Uses - Land Area (in hectares): N/A

Achievability Conclusions:

Yes, at this moment in time there are no known abnormal costs that will affect its viability, such as land contamination. The site is considered to be potentially achievable.

Overall Conclusions



Character of site and surroundings: The site is located to the north of the M25. The river Colne is located along the north and west boundary, beyond which are open fields, with also adjoining the eastern boundary. Relevant Planning History 5/2009/0708 Outline planning application for the development of Strategic Rail Freight Interchange comprising intermodal area, distribution buildings and other related floorspace up to	Site Reference: STS-36-18	Site Address: Land Adjacent All Saints Pastoral Centre and Barley Mo Farm
	Parish: St Stephen	Site area (hectares): 28.40
Colne is located along the north and west boundary, beyond which are open fields, with also adjoining the eastern boundary. Relevant Planning History 5/2009/0708 Outline planning application for the development of Strategic Rail Freight Interchange comprising intermodal area, distribution buildings and other related floorspace up to	Existing use: Former Restored Quarry site v	with landfilling
5/2009/0708 Outline planning application for the development of Strategic Rail Freight Interchange comprising intermodal area, distribution buildings and other related floorspace up to	Colne is located along the north and west bo	
nterchange comprising intermodal area, distribution buildings and other related floorspace up to	Relevant Planning History	
	nterchange comprising intermodal area, distr	

Absolute Constraints			
Ancient Woodland(s)*	No	Registered Parks & Garden(s)*	No
Air Quality Management Area(s)*	No	Ancient Scheduled Monument(s)*	No
Flood Zone 3B*	Yes	Site of Special Scientific Interest*	No
Local Nature Reserves	No		
	Non-Absolut	e Constraints	
Listed Building(s)*	No	Flood Zone 2*	Yes
Locally Listed Building(s)*	No	Flood Zone 3*	Yes
Conservation Area*	No	Source Protection Inner Zone (SPZ1)	No
Archeological Sites Subject to Recording Conditions	Yes	Source Protection Outer Zone (SPZ2)	Yes
Archaeological Sites for Local Preservation	No	Source Protection Total Catchment Zone (SPZ3)	Yes
Metropolitan Green Belt*	Yes	Existing Section 41 NERC Habitat Act 2006 (Cat 1)	Yes
Tree Preservation Order(s)	No	Existing habitat not currently qualifying under S41 of the NERC Habitat Act 2006 (Cat 2)	Yes
Public Open Space(s)	No	High priority for habitat creation (Cat 3A)	Yes
Local Wildlife Sites	No	Medium priority for habitat creation (Cat 3B)	Yes
Landscape Character Area(s)	Yes	Lower priority for habitat creation (Cat 3C)	Yes
Minerals Safeguarding Area(s) - Brick	No	Regionally Important Geological and Geomorphological Sites	No
Minerals Safeguarding Area(s) - Sand and Gravel	Yes		

Constraints shown on constraints map

At this initial stage, the site is considered to be potentially suitable subject to absolute and non-absolute constraints being reasonably mitigated. Evidence base work, including a Green Belt Review, is underway and may change the site suitability in the future.

Availability

Landowner:

Site Promoter: Turley (Steven Kosky)

Availability Conclusions:

Yes. The site has been put forward through the 'call for sites' process, indicating it is available. Currently no known legal or land ownership issues are associated with the site preventing development from coming forward.

Achievability

Proposed Use: Housing

Estimated Delivery Timescale (housing): 6-20 years

Potential Number Of Homes: 540

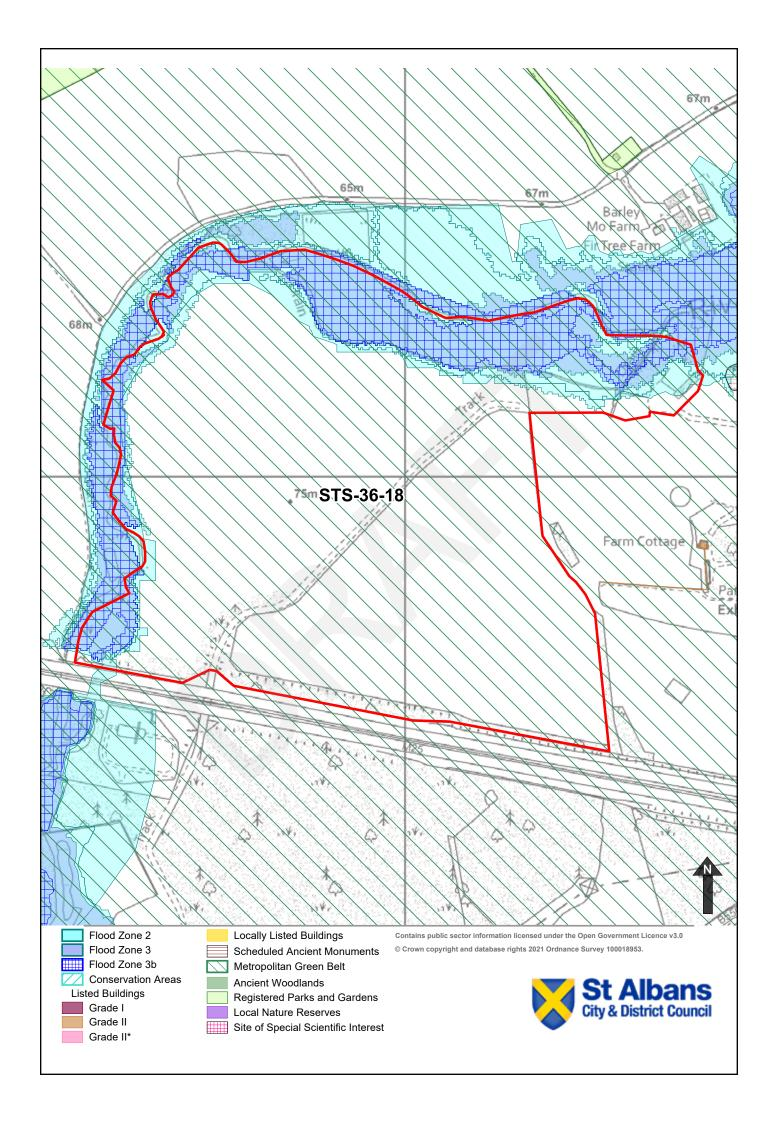
Potential Employment - Land Area (in hectares): N/A

Potential Other Uses - Land Area (in hectares): N/A

Achievability Conclusions:

Yes, at this moment in time there are no known abnormal costs that will affect its viability, such as land contamination. The site is considered to be potentially achievable.

Overall Conclusions



Site Reference: STS-37-17	Site Address: Land Adjacent to the Noke Hotel,
	Chiswell Green
Parish: St Stephen	Site area (hectares): 2.11
Existing use: Open Space	
	The site is located on a corner plot adjoined by the A404, fields beyond. To the east of the site is a Hotel, with
Relevant Planning History	
No Relevant Planning History.	
g ,	

Absolute Constraints			
Ancient Woodland(s)*	No	Registered Parks & Garden(s)*	No
Air Quality Management Area(s)*	No	Ancient Scheduled Monument(s)*	No
Flood Zone 3B*	No	Site of Special Scientific Interest*	No
Local Nature Reserves	No		
	Non-Absolut	e Constraints	
Listed Building(s)*	No	Flood Zone 2*	No
Locally Listed Building(s)*	No	Flood Zone 3*	No
Conservation Area*	No	Source Protection Inner Zone (SPZ1)	No
Archeological Sites Subject to Recording Conditions	No	Source Protection Outer Zone (SPZ2)	Yes
Archaeological Sites for Local Preservation	No	Source Protection Total Catchment Zone (SPZ3)	Yes
Metropolitan Green Belt*	Yes	Existing Section 41 NERC Habitat Act 2006 (Cat 1)	No
Tree Preservation Order(s)	Yes	Existing habitat not currently qualifying under S41 of the NERC Habitat Act 2006 (Cat 2)	Yes
Public Open Space(s)	No	High priority for habitat creation (Cat 3A)	Yes
Local Wildlife Sites	No	Medium priority for habitat creation (Cat 3B)	Yes
Landscape Character Area(s)	Yes	Lower priority for habitat creation (Cat 3C)	No
Minerals Safeguarding Area(s) - Brick	No	Regionally Important Geological and Geomorphological Sites	No
Minerals Safeguarding Area(s) - Sand and Gravel	Yes		

^{*} Constraints shown on constraints map

At this initial stage, the site is considered to be potentially suitable subject to absolute and non-absolute constraints being reasonably mitigated. Evidence base work, including a Green Belt Review, is underway and may change the site suitability in the future.

Availability

Landowner: Unknown

Site Promoter: Orchestra Land Ltd (Bassil Aslam)

Availability Conclusions:

Yes. The site has been put forward through the 'call for sites' process, indicating it is available. Currently no known legal or land ownership issues are associated with the site preventing development from coming forward.

Achievability

Proposed Use: Housing

Estimated Delivery Timescale (housing): 1-10 years

Potential Number Of Homes: 55

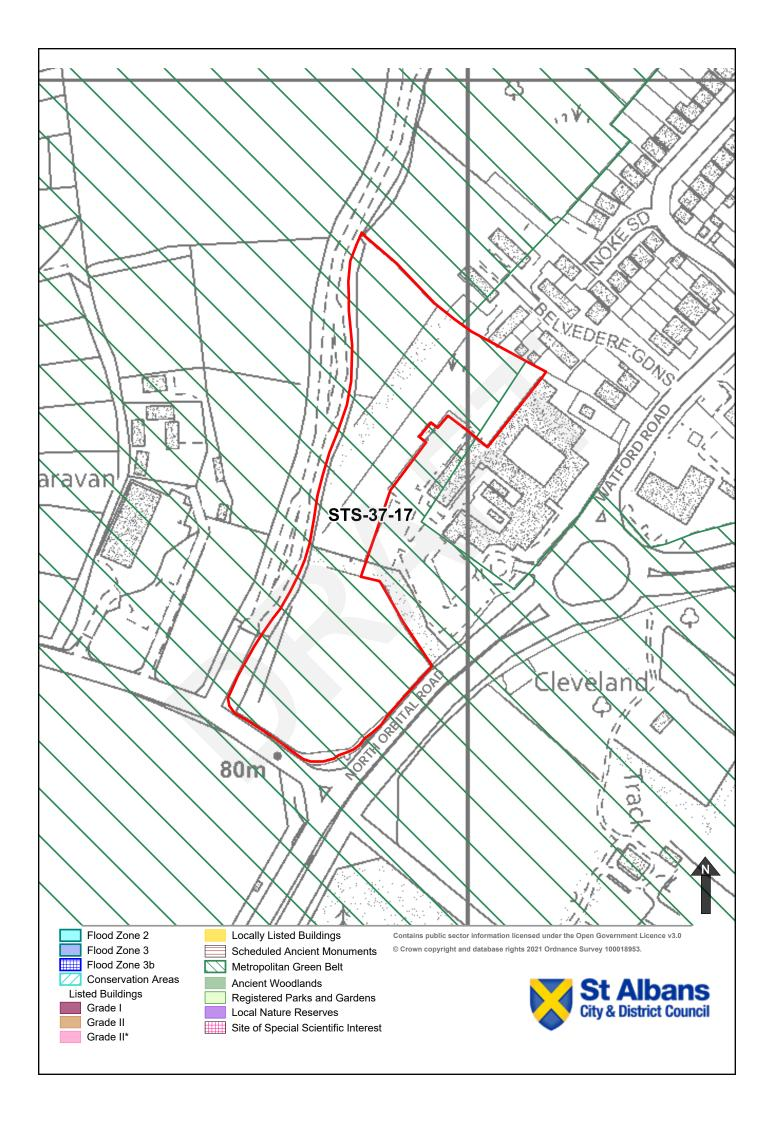
Potential Employment - Land Area (in hectares): N/A

Potential Other Uses - Land Area (in hectares): N/A

Achievability Conclusions:

Yes, at this moment in time there are no known abnormal costs that will affect its viability, such as land contamination. The site is considered to be potentially achievable.

Overall Conclusions



Site Reference: STS-38-18	Site Address: Land North of Noke Lane and East and West of Miriam Lane
Parish: St Stephen	Site area (hectares): 4.08
Existing use: Open Space	_
and Noke, with open fields beyond. Miral	he site is located on a corner plot adjoined by the A404 lm land runs through the centre of the site. To the east of ell Green to the north, as well open fields. A commercial
Relevant Planning History	
No Relevant Planning History.	

Absolute Constraints			
Ancient Woodland(s)*	No	Registered Parks & Garden(s)*	No
Air Quality Management Area(s)*	No	Ancient Scheduled Monument(s)*	No
Flood Zone 3B*	No	Site of Special Scientific Interest*	No
Local Nature Reserves	No		
	Non-Absolut	e Constraints	
Listed Building(s)*	No	Flood Zone 2*	No
Locally Listed Building(s)*	No	Flood Zone 3*	No
Conservation Area*	No	Source Protection Inner Zone (SPZ1)	No
Archeological Sites Subject to Recording Conditions	No	Source Protection Outer Zone (SPZ2)	Yes
Archaeological Sites for Local Preservation	No	Source Protection Total Catchment Zone (SPZ3)	Yes
Metropolitan Green Belt*	Yes	Existing Section 41 NERC Habitat Act 2006 (Cat 1)	No
Tree Preservation Order(s)	Yes	Existing habitat not currently qualifying under S41 of the NERC Habitat Act 2006 (Cat 2)	Yes
Public Open Space(s)	No	High priority for habitat creation (Cat 3A)	Yes
Local Wildlife Sites	No	Medium priority for habitat creation (Cat 3B)	Yes
Landscape Character Area(s)	Yes	Lower priority for habitat creation (Cat 3C)	No
Minerals Safeguarding Area(s) - Brick	No	Regionally Important Geological and Geomorphological Sites	No
Minerals Safeguarding Area(s) - Sand and Gravel	Yes		

^{*} Constraints shown on constraints map

At this initial stage, the site is considered to be potentially suitable subject to absolute and non-absolute constraints being reasonably mitigated. Evidence base work, including a Green Belt Review, is underway and may change the site suitability in the future.

Availability

Landowner:

Site Promoter: Shanly Homes Limited (Steve Mellor)

Availability Conclusions:

Yes. The site has been put forward through the 'call for sites' process, indicating it is available. Currently no known legal or land ownership issues are associated with the site preventing development from coming forward.

Achievability

Proposed Use: Housing

Estimated Delivery Timescale (housing): 1-10 years

Potential Number Of Homes: 100

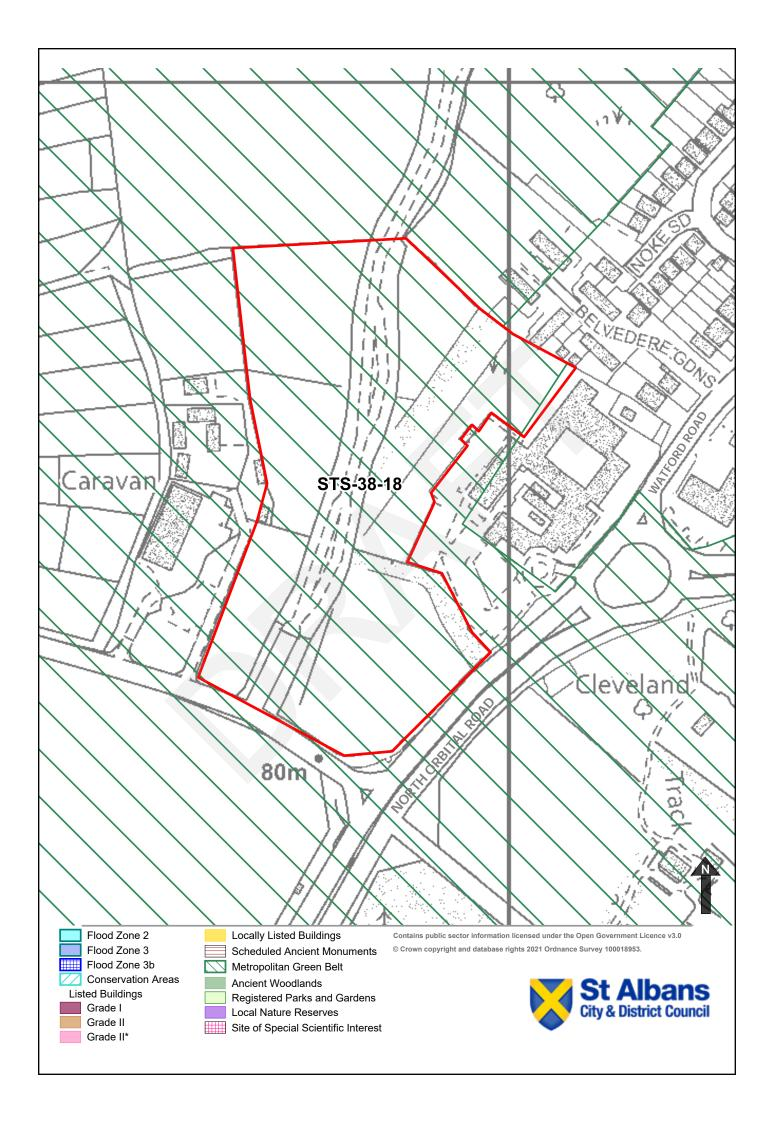
Potential Employment - Land Area (in hectares): N/A

Potential Other Uses - Land Area (in hectares): N/A

Achievability Conclusions:

Yes, at this moment in time there are no known abnormal costs that will affect its viability, such as land contamination. The site is considered to be potentially achievable.

Overall Conclusions



Site Reference: STS-39-18	Site Address: Moor Mill South, Bricket Wood
Parish: St Stephen	Site area (hectares): 0.36
Existing use: Restored Quarry site with	լ landfilling
	The site is located on a corner plot to the north of Smug with Open fields beyond. A small number of dwellings, and
Relevant Planning History	
No Relevant Planning History.	

Absolute Constraints			
Ancient Woodland(s)*	No	Registered Parks & Garden(s)*	No
Air Quality Management Area(s)*	No	Ancient Scheduled Monument(s)*	No
Flood Zone 3B*	No	Site of Special Scientific Interest*	No
Local Nature Reserves	No		
	Non-Absolut	e Constraints	
Listed Building(s)*	No	Flood Zone 2*	Yes
Locally Listed Building(s)*	No	Flood Zone 3*	No
Conservation Area*	No	Source Protection Inner Zone (SPZ1)	Yes
Archeological Sites Subject to Recording Conditions	No	Source Protection Outer Zone (SPZ2)	Yes
Archaeological Sites for Local Preservation	No	Source Protection Total Catchment Zone (SPZ3)	Yes
Metropolitan Green Belt*	Yes	Existing Section 41 NERC Habitat Act 2006 (Cat 1)	No
Tree Preservation Order(s)	No	Existing habitat not currently qualifying under S41 of the NERC Habitat Act 2006 (Cat 2)	Yes
Public Open Space(s)	No	High priority for habitat creation (Cat 3A)	Yes
Local Wildlife Sites	No	Medium priority for habitat creation (Cat 3B)	No
Landscape Character Area(s)	Yes	Lower priority for habitat creation (Cat 3C)	No
Minerals Safeguarding Area(s) - Brick	No	Regionally Important Geological and Geomorphological Sites	No
Minerals Safeguarding Area(s) - Sand and Gravel	Yes		

Constraints shown on constraints map

The site is not suitable. The site is of insufficient size to provide a capacity for five or more dwellings.

Availability

Landowner:

Site Promoter: SLR Consulting (Elle Cass)

Availability Conclusions:

N/A

Achievability

Proposed Use: Housing

Estimated Delivery Timescale (housing): N/A

Potential Number Of Homes: 4

Potential Employment - Land Area (in hectares): N/A

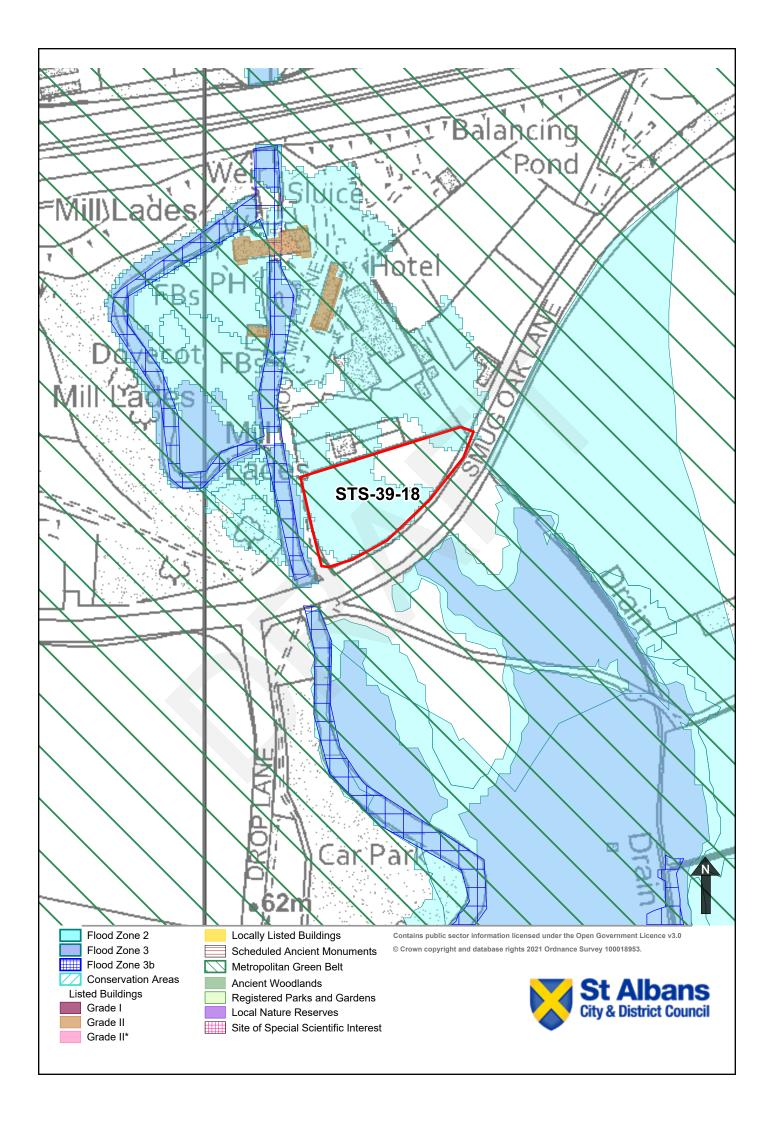
Potential Other Uses - Land Area (in hectares): N/A

Achievability Conclusions:

N/A

Overall Conclusions

The site is not being progressed as it is not considered suitable.



Site Reference: STS-40-18	Site Address: Moor Mill South, Bricket Wood
Parish: St Stephen	Site area (hectares): 16.71
Existing use: Restored Quarry site wit	h landfilling
fields and stables located to the west, a	The Site is located to the south of the M25, with open and a small number of dwellings and a hotel to the east. mug Oak Lane runs through the centre of the site.
Relevant Planning History	
	on for the development of Strategic Rail Freight a, distribution buildings and other related floorspace up to

Absolute Constraints			
Ancient Woodland(s)*	No	Registered Parks & Garden(s)*	No
Air Quality Management Area(s)*	No	Ancient Scheduled Monument(s)*	No
Flood Zone 3B*	Yes	Site of Special Scientific Interest*	No
Local Nature Reserves	No		
	Non-Absolut	e Constraints	
Listed Building(s)*	No	Flood Zone 2*	Yes
Locally Listed Building(s)*	No	Flood Zone 3*	Yes
Conservation Area*	No	Source Protection Inner Zone (SPZ1)	Yes
Archeological Sites Subject to Recording Conditions	Yes	Source Protection Outer Zone (SPZ2)	Yes
Archaeological Sites for Local Preservation	No	Source Protection Total Catchment Zone (SPZ3)	Yes
Metropolitan Green Belt*	Yes	Existing Section 41 NERC Habitat Act 2006 (Cat 1)	Yes
Tree Preservation Order(s)	Yes	Existing habitat not currently qualifying under S41 of the NERC Habitat Act 2006 (Cat 2)	Yes
Public Open Space(s)	No	High priority for habitat creation (Cat 3A)	Yes
Local Wildlife Sites	Yes	Medium priority for habitat creation (Cat 3B)	No
Landscape Character Area(s)	Yes	Lower priority for habitat creation (Cat 3C)	No
Minerals Safeguarding Area(s) - Brick	No	Regionally Important Geological and Geomorphological Sites	No
Minerals Safeguarding Area(s) - Sand and Gravel	Yes		

Constraints shown on constraints map

At this initial stage, the site is considered to be potentially suitable subject to absolute and non-absolute constraints being reasonably mitigated. The site is also subject to an existing consent for a Strategic Rail Freight Interchange. Evidence base work, including a Green Belt Review, is underway and may change the site suitability in the future.

Availability

Landowner:

Site Promoter: SLR Consulting (Elle Cass)

Availability Conclusions:

Yes. The site has been put forward through the 'call for sites' process, indicating it is available. Currently no known legal or land ownership issues are associated with the site preventing development from coming forward.

Achievability

Proposed Use: Housing

Estimated Delivery Timescale (housing): 1-15 years

Potential Number Of Homes: 395

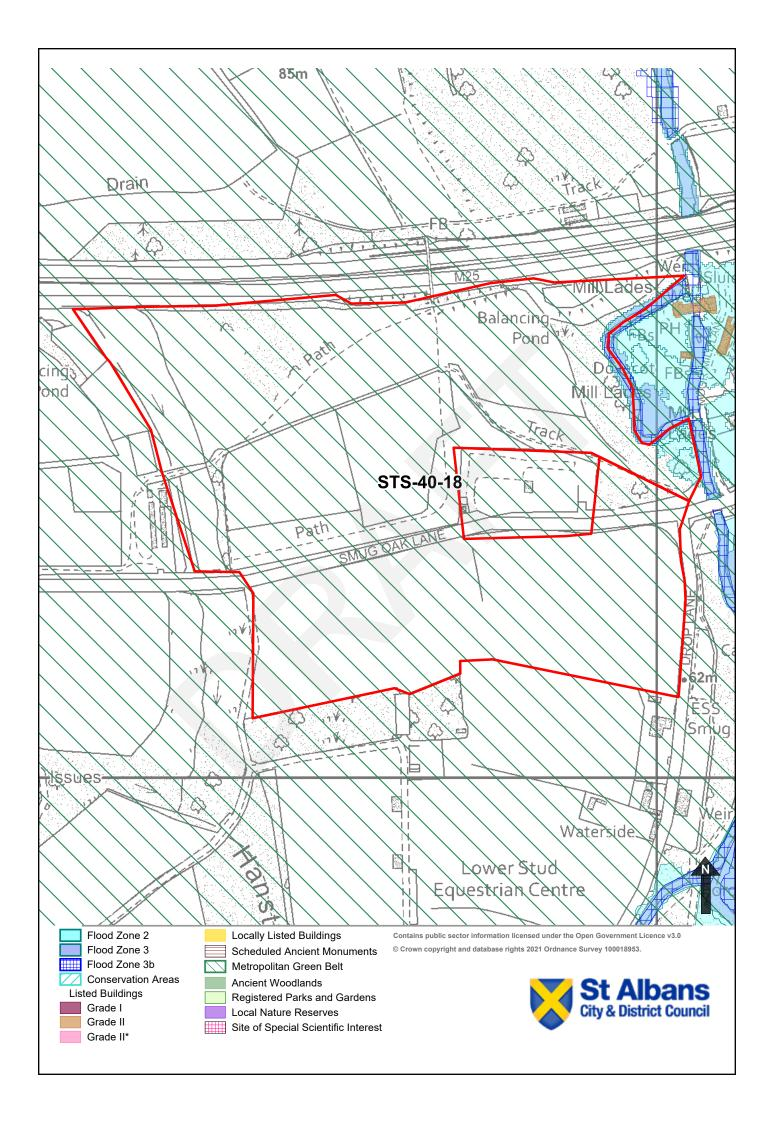
Potential Employment - Land Area (in hectares): N/A

Potential Other Uses - Land Area (in hectares): N/A

Achievability Conclusions:

Yes, at this moment in time there are no known abnormal costs that will affect its viability, such as land contamination. The site is considered to be potentially achievable.

Overall Conclusions



Site Reference: STS-41-16	Site Address: Land to the rear of 4A Frogmore,
	Park Street
Pariah: Ct Ctarker	Cita and (hastenes): 0.00
Parish: St Stephen	Site area (hectares): 0.23
Existing use: storage	
Existing doc. Storage	
Character of site and surroundings: Ti	he site is located to the west of Frogmore Road. To the
	which is the River Ver. To the south is the access to
	ntial properties beyond. Frogmore Mobile Home part is
located to the west of the site.	
Relevant Planning History	
	ners and construction of eight, two bedroom dwellings
with associated parking and landscaping;	Approved 14/12/2020

Absolute Constraints			
Ancient Woodland(s)*	No	Registered Parks & Garden(s)*	No
Air Quality Management Area(s)*	No	Ancient Scheduled Monument(s)*	No
Flood Zone 3B*	Yes	Site of Special Scientific Interest*	No
Local Nature Reserves	No		
	Non-Absolut	e Constraints	
Listed Building(s)*	No	Flood Zone 2*	Yes
Locally Listed Building(s)*	Yes	Flood Zone 3*	Yes
Conservation Area*	Yes	Source Protection Inner Zone (SPZ1)	No
Archeological Sites Subject to Recording Conditions	No	Source Protection Outer Zone (SPZ2)	Yes
Archaeological Sites for Local Preservation	No	Source Protection Total Catchment Zone (SPZ3)	Yes
Metropolitan Green Belt*	Yes	Existing Section 41 NERC Habitat Act 2006 (Cat 1)	No
Tree Preservation Order(s)	No	Existing habitat not currently qualifying under S41 of the NERC Habitat Act 2006 (Cat 2)	No
Public Open Space(s)	No	High priority for habitat creation (Cat 3A)	Yes
Local Wildlife Sites	No	Medium priority for habitat creation (Cat 3B)	No
Landscape Character Area(s)	Yes	Lower priority for habitat creation (Cat 3C)	No
Minerals Safeguarding Area(s) - Brick	No	Regionally Important Geological and Geomorphological Sites	No
Minerals Safeguarding Area(s) - Sand and Gravel	Yes		

^{*} Constraints shown on constraints map

At this initial stage, the site is considered to be potentially suitable subject to absolute and non-absolute constraints being reasonably mitigated. Evidence base work, including a Green Belt Review, is underway and may change the site suitability in the future.

Availability

Landowner: Private

Site Promoter: AD Practice Ltd (David Parry)

Availability Conclusions:

Yes. The site has been put forward through the 'call for sites' process, indicating it is available. Currently no known legal or land ownership issues are associated with the site preventing development from coming forward.

Achievability

Proposed Use: Housing

Estimated Delivery Timescale (housing): 1-5 years. (Delivery is subject to the site promoter providing evidence that the site will come forward in the first five years of the Local Plan. This evidence will need to respond to the definition of deliverable and evidence required to prove deliverability as set out in the NPPF and PPG).

Potential Number Of Homes: 10

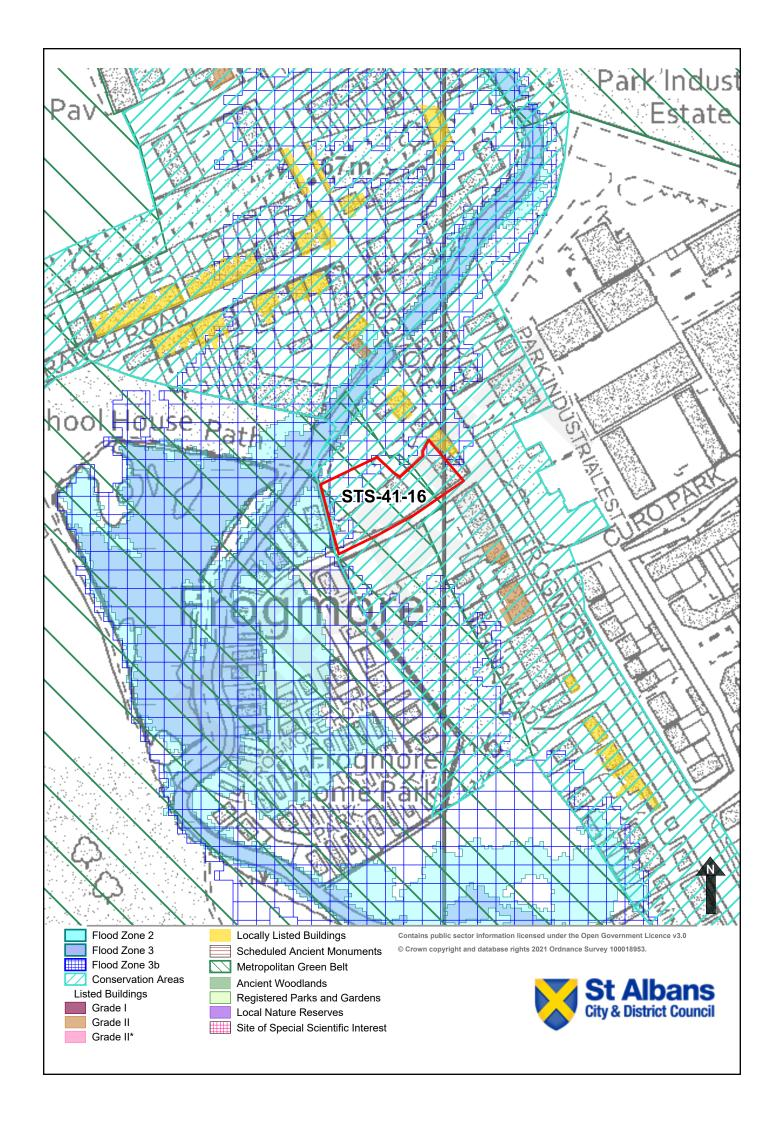
Potential Employment - Land Area (in hectares): N/A

Potential Other Uses - Land Area (in hectares): N/A

Achievability Conclusions:

Yes, at this moment in time there are no known abnormal costs that will affect its viability, such as land contamination. The site is considered to be potentially achievable.

Overall Conclusions



Site Reference: STS-42-18	Site Address: Land South of Harper Lane, Radlett
Parish: St Stephen	Site area (hectares): 3.23
Existing use: Golf Centre	
_	re is located to the south of Harper Lane. To the use. Woodland and a carehome is located to the
Relevant Planning History	
5/2000/2475, Erection of clubhouse (resubmiss Approved 20/03/2001	sion following withdrawal of 5/2000/1380);
5/1988/2269, Nine hole pitch and putt golf cour and bar; Approved 18/01/1989	rse, access, car park, greenkeepers' hut, rest area

	Absolute (Constraints	
Ancient Woodland(s)*	Yes	Registered Parks & Garden(s)*	No
Air Quality Management Area(s)*	No	Ancient Scheduled Monument(s)*	No
Flood Zone 3B*	No	Site of Special Scientific Interest*	No
Local Nature Reserves	No		
	Non-Absolut	e Constraints	
Listed Building(s)*	No	Flood Zone 2*	No
Locally Listed Building(s)*	No	Flood Zone 3*	No
Conservation Area*	No	Source Protection Inner Zone (SPZ1)	Yes
Archeological Sites Subject to Recording Conditions	Yes	Source Protection Outer Zone (SPZ2)	Yes
Archaeological Sites for Local Preservation	No	Source Protection Total Catchment Zone (SPZ3)	Yes
Metropolitan Green Belt*	Yes	Existing Section 41 NERC Habitat Act 2006 (Cat 1)	Yes
Tree Preservation Order(s)	Yes	Existing habitat not currently qualifying under S41 of the NERC Habitat Act 2006 (Cat 2)	Yes
Public Open Space(s)	No	High priority for habitat creation (Cat 3A)	Yes
Local Wildlife Sites	Yes	Medium priority for habitat creation (Cat 3B)	No
Landscape Character Area(s)	Yes	Lower priority for habitat creation (Cat 3C)	No
Minerals Safeguarding Area(s) - Brick	No	Regionally Important Geological and Geomorphological Sites	No
Minerals Safeguarding Area(s) - Sand and Gravel	No		

^{*} Constraints shown on constraints map

At this initial stage, the site is considered to be potentially suitable subject to absolute and non-absolute constraints being reasonably mitigated. Evidence base work, including a Green Belt Review, is underway and may change the site suitability in the future.

<u>Availability</u>

Landowner: Private

Site Promoter: Bidwells (Richard Butler)

Availability Conclusions:

Yes. The site has been put forward through the 'call for sites' process, indicating it is available. Currently no known legal or land ownership issues are associated with the site preventing development from coming forward.

Achievability

Proposed Use: Housing

Estimated Delivery Timescale (housing): 1-10 years

Potential Number Of Homes: 80

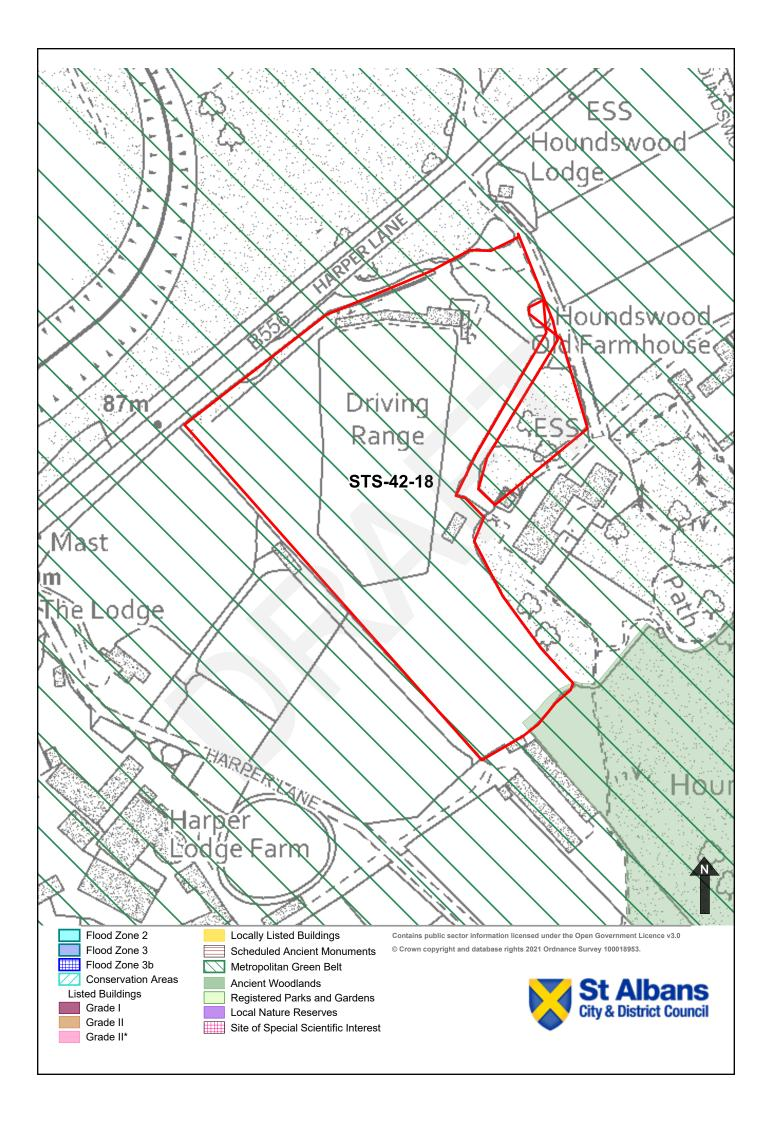
Potential Employment - Land Area (in hectares): N/A

Potential Other Uses - Land Area (in hectares): N/A

Achievability Conclusions:

Yes, at this moment in time there are no known abnormal costs that will affect its viability, such as land contamination. The site is considered to be potentially achievable.

Overall Conclusions



Site Reference: STS-43-21	Site Address: Land adjacent to Winslo House, 200 Radlett Road
Parish: St Stephen	Site area (hectares): 0.60
Existing use: Part Vacant / Dog Groomi	ng / Storage
_	he site is located to the west of Radlett Road, opposite north and south of the site are residential dwelling, with
Relevant Planning History	
5/2021/0346, Outline application (access PENDING.	sought) - Erection of eight dwellings; Decision
5/2021/0402 Outline application (access s PENDING.	sought) - Erection of seven dwellings; Decision

Absolute Constraints			
Ancient Woodland(s)*	No	Registered Parks & Garden(s)*	No
Air Quality Management Area(s)*	No	Ancient Scheduled Monument(s)*	No
Flood Zone 3B*	No	Site of Special Scientific Interest*	No
Local Nature Reserves	No		
	Non-Absolut	e Constraints	
Listed Building(s)*	No	Flood Zone 2*	No
Locally Listed Building(s)*	No	Flood Zone 3*	No
Conservation Area*	No	Source Protection Inner Zone (SPZ1)	Yes
Archeological Sites Subject to Recording Conditions	No	Source Protection Outer Zone (SPZ2)	Yes
Archaeological Sites for Local Preservation	No	Source Protection Total Catchment Zone (SPZ3)	Yes
Metropolitan Green Belt*	Yes	Existing Section 41 NERC Habitat Act 2006 (Cat 1)	Yes
Tree Preservation Order(s)	No	Existing habitat not currently qualifying under S41 of the NERC Habitat Act 2006 (Cat 2)	No
Public Open Space(s)	No	High priority for habitat creation (Cat 3A)	Yes
Local Wildlife Sites	No	Medium priority for habitat creation (Cat 3B)	No
Landscape Character Area(s)	Yes	Lower priority for habitat creation (Cat 3C)	No
Minerals Safeguarding Area(s) - Brick	No	Regionally Important Geological and Geomorphological Sites	No
Minerals Safeguarding Area(s) - Sand and Gravel	Yes		

^{*} Constraints shown on constraints map

At this initial stage, the site is considered to be potentially suitable subject to absolute and non-absolute constraints being reasonably mitigated. Evidence base work, including a Green Belt Review, is underway and may change the site suitability in the future.

Availability

Landowner: Private

Site Promoter: Arrow Planning (Robert Harrison)

Availability Conclusions:

Yes. The site has been put forward through the 'call for sites' process, indicating it is available. Currently no known legal or land ownership issues are associated with the site preventing development from coming forward.

Achievability

Proposed Use: Housing

Estimated Delivery Timescale (housing): 1-5 years. (Delivery is subject to the site promoter providing evidence that the site will come forward in the first five years of the Local Plan. This evidence will need to respond to the definition of deliverable and evidence required to prove deliverability as set out in the NPPF and PPG).

Potential Number Of Homes: 25

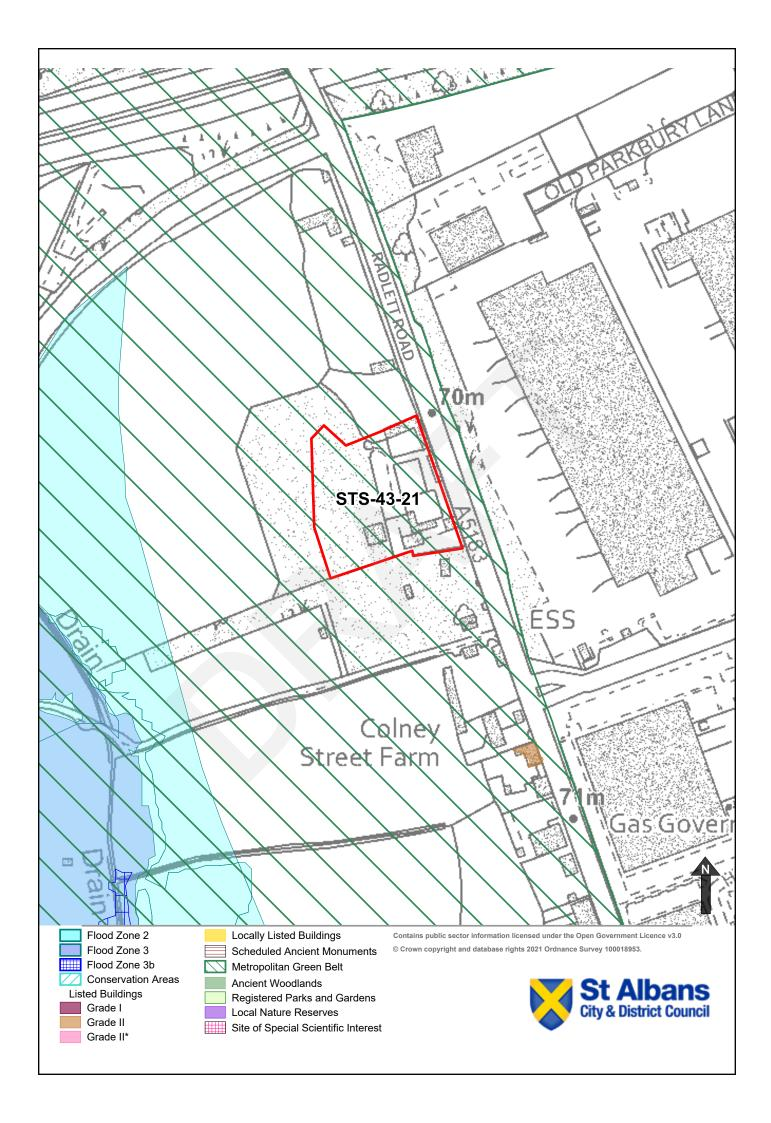
Potential Employment - Land Area (in hectares): N/A

Potential Other Uses - Land Area (in hectares): N/A

Achievability Conclusions:

Yes, at this moment in time there are no known abnormal costs that will affect its viability, such as land contamination. The site is considered to be potentially achievable.

Overall Conclusions



Site Reference: STS-44-18	Site Address: 12 Mount Plesant Lane, Bricket Wood
Parish: St Stephen	Site area (hectares): 0.32
Existing use: Residential / Builders Yar	rd / Motor Vehicle Repair
between Mount Pleasant Lane, and the	The site is located on a corner plot on the junction e M1 Slip Road. The site is located on the southern edge es to the North, and open fields to the south and east.
Relevant Planning History	
5/2021/2160 Use of building as an office	
or outline application (access oungalows with associated parking and a	and layout sought) - Redevelopment of site with three amenity space; Decision PENDING.

Absolute Constraints				
Ancient Woodland(s)*	No	Registered Parks & Garden(s)*	No	
Air Quality Management Area(s)*	No	Ancient Scheduled Monument(s)*	No	
Flood Zone 3B*	No	Site of Special Scientific Interest*	No	
Local Nature Reserves	No			
	Non-Absolut	e Constraints		
Listed Building(s)*	No	Flood Zone 2*	No	
Locally Listed Building(s)*	No	Flood Zone 3*	No	
Conservation Area*	No	Source Protection Inner Zone (SPZ1)	No	
Archeological Sites Subject to Recording Conditions	No	Source Protection Outer Zone (SPZ2)	Yes	
Archaeological Sites for Local Preservation	No	Source Protection Total Catchment Zone (SPZ3)	Yes	
Metropolitan Green Belt*	Yes	Existing Section 41 NERC Habitat Act 2006 (Cat 1)	No	
Tree Preservation Order(s)	No	Existing habitat not currently qualifying under S41 of the NERC Habitat Act 2006 (Cat 2)	No	
Public Open Space(s)	No	High priority for habitat creation (Cat 3A)	Yes	
Local Wildlife Sites	No	Medium priority for habitat creation (Cat 3B)	No	
Landscape Character Area(s)	Yes	Lower priority for habitat creation (Cat 3C)	No	
Minerals Safeguarding Area(s) - Brick	No	Regionally Important Geological and Geomorphological Sites	No	
Minerals Safeguarding Area(s) - Sand and Gravel	Yes			

^{*} Constraints shown on constraints map

At this initial stage, the site is considered to be potentially suitable subject to absolute and non-absolute constraints being reasonably mitigated. Evidence base work, including a Green Belt Review, is underway and may change the site suitability in the future.

Availability

Landowner: Private

Site Promoter: Waterdale Properties (Gavin Saunders)

Availability Conclusions:

Yes. The site has been put forward by the landowner through the 'call for sites' process, indicating it is available. Currently no known legal or land ownership issues are associated with the site preventing development from coming forward.

Achievability

Proposed Use: Housing

Estimated Delivery Timescale (housing): 1-5 years. (Delivery is subject to the site promoter providing evidence that the site will come forward in the first five years of the Local Plan. This evidence will need to respond to the definition of deliverable and evidence required to prove deliverability as set out in the NPPF and PPG).

Potential Number Of Homes: 15

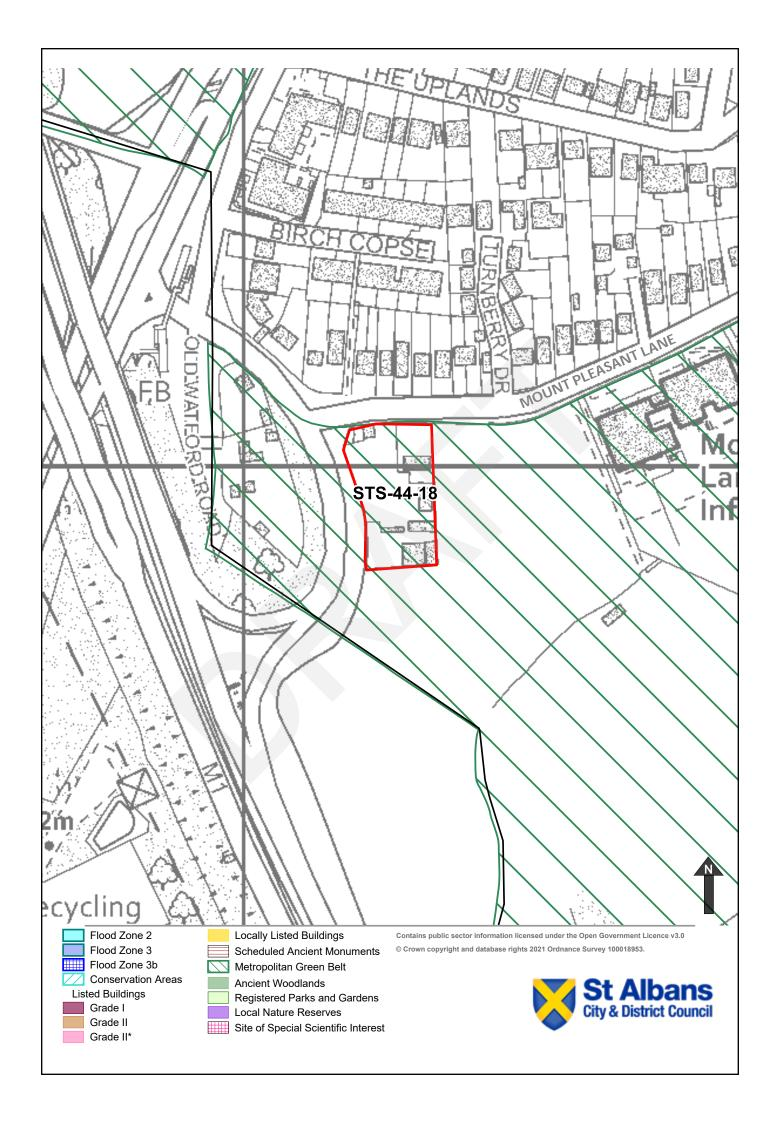
Potential Employment - Land Area (in hectares): N/A

Potential Other Uses - Land Area (in hectares): N/A

Achievability Conclusions:

Yes, at this moment in time there are no known abnormal costs that will affect its viability, such as land contamination. The site is considered to be potentially achievable.

Overall Conclusions



Site Reference: STS-45-21	Site Address: Bricket Wood Scout Hut HQ
Parish: St Stephen	Site area (hectares): 0.16
Existing use: Scout HQ	
	The site is located to the rear of residential flats, located ack Boy Wood. A woodland is located to the north of the
Relevant Planning History	
No Relevant Planning History.	

Absolute Constraints				
Ancient Woodland(s)*	No	Registered Parks & Garden(s)*	No	
Air Quality Management Area(s)*	No	Ancient Scheduled Monument(s)*	No	
Flood Zone 3B*	No	Site of Special Scientific Interest*	No	
Local Nature Reserves	No			
	Non-Absolut	e Constraints		
Listed Building(s)*	No	Flood Zone 2*	No	
Locally Listed Building(s)*	No	Flood Zone 3*	No	
Conservation Area*	No	Source Protection Inner Zone (SPZ1)	Yes	
Archeological Sites Subject to Recording Conditions	No	Source Protection Outer Zone (SPZ2)	Yes	
Archaeological Sites for Local Preservation	No	Source Protection Total Catchment Zone (SPZ3)	Yes	
Metropolitan Green Belt*	Yes	Existing Section 41 NERC Habitat Act 2006 (Cat 1)	No	
Tree Preservation Order(s)	No	Existing habitat not currently qualifying under S41 of the NERC Habitat Act 2006 (Cat 2)	No	
Public Open Space(s)	No	High priority for habitat creation (Cat 3A)	Yes	
Local Wildlife Sites	No	Medium priority for habitat creation (Cat 3B)	No	
Landscape Character Area(s)	Yes	Lower priority for habitat creation (Cat 3C)	No	
Minerals Safeguarding Area(s) - Brick	No	Regionally Important Geological and Geomorphological Sites	No	
Minerals Safeguarding Area(s) - Sand and Gravel	Yes			

Constraints shown on constraints map

At this initial stage, the site is considered to be potentially suitable subject to absolute and non-absolute constraints being reasonably mitigated. Evidence base work, including a Green Belt Review, is underway and may change the site suitability in the future.

<u>Availability</u>

Landowner: Private

Site Promoter: AD Practice Ltd (David Parry)

Availability Conclusions:

No. The site is not available as indicated by the landowner.

Achievability

Proposed Use: Housing

Estimated Delivery Timescale (housing): N/A

Potential Number Of Homes: 10

Potential Employment - Land Area (in hectares): N/A

Potential Other Uses - Land Area (in hectares): N/A

Achievability Conclusions:

N/A

Overall Conclusions

The site is not considered available and will not be taken forward to next stage, site selection.



Site Reference: STS-46-18	Site Address: Moor Mill North, Park Street
D 11 0101 1	0.4
Parish: St Stephen	Site area (hectares): 92.40
Existing use: Restored Quarry with Land	ıdfill
the residential areas of How Wood and F	The site is part of a openfield wedge, located between Frogmore. A school is located to the north of the site, dary. The River Ver runs through the site.
Relevant Planning History	
	for the development of Strategic Rail Freight distribution buildings and other related floorspace up to

Absolute Constraints				
Ancient Woodland(s)*	No	Registered Parks & Garden(s)*	No	
Air Quality Management Area(s)*	Yes	Ancient Scheduled Monument(s)*	No	
Flood Zone 3B*	Yes	Site of Special Scientific Interest*	Yes	
Local Nature Reserves	No			
	Non-Absolut	e Constraints		
Listed Building(s)*	No	Flood Zone 2*	Yes	
Locally Listed Building(s)*	No	Flood Zone 3*	Yes	
Conservation Area*	Yes	Source Protection Inner Zone (SPZ1)	Yes	
Archeological Sites Subject to Recording Conditions	No	Source Protection Outer Zone (SPZ2)	Yes	
Archaeological Sites for Local Preservation	No	Source Protection Total Catchment Zone (SPZ3)	Yes	
Metropolitan Green Belt*	Yes	Existing Section 41 NERC Habitat Act 2006 (Cat 1)	Yes	
Tree Preservation Order(s)	No	Existing habitat not currently qualifying under S41 of the NERC Habitat Act 2006 (Cat 2)	Yes	
Public Open Space(s)	No	High priority for habitat creation (Cat 3A)	Yes	
Local Wildlife Sites	Yes	Medium priority for habitat creation (Cat 3B)	No	
Landscape Character Area(s)	Yes	Lower priority for habitat creation (Cat 3C)	No	
Minerals Safeguarding Area(s) - Brick	No	Regionally Important Geological and Geomorphological Sites	No	
Minerals Safeguarding Area(s) - Sand and Gravel	Yes			

^{*} Constraints shown on constraints map

At this initial stage, the site is considered to be potentially suitable subject to absolute and non-absolute constraints being reasonably mitigated. Evidence base work, including a Green Belt Review, is underway and may change the site suitability in the future.

Availability

Landowner: Private

Site Promoter: SLR Consulting (Elle Cass)

Availability Conclusions:

Yes. The site has been put forward through the 'call for sites' process, indicating it is available. Currently no known legal or land ownership issues are associated with the site preventing development from coming forward.

Achievability

Proposed Use: Housing

Estimated Delivery Timescale (housing): 6-25 years

Potential Number Of Homes: 1880

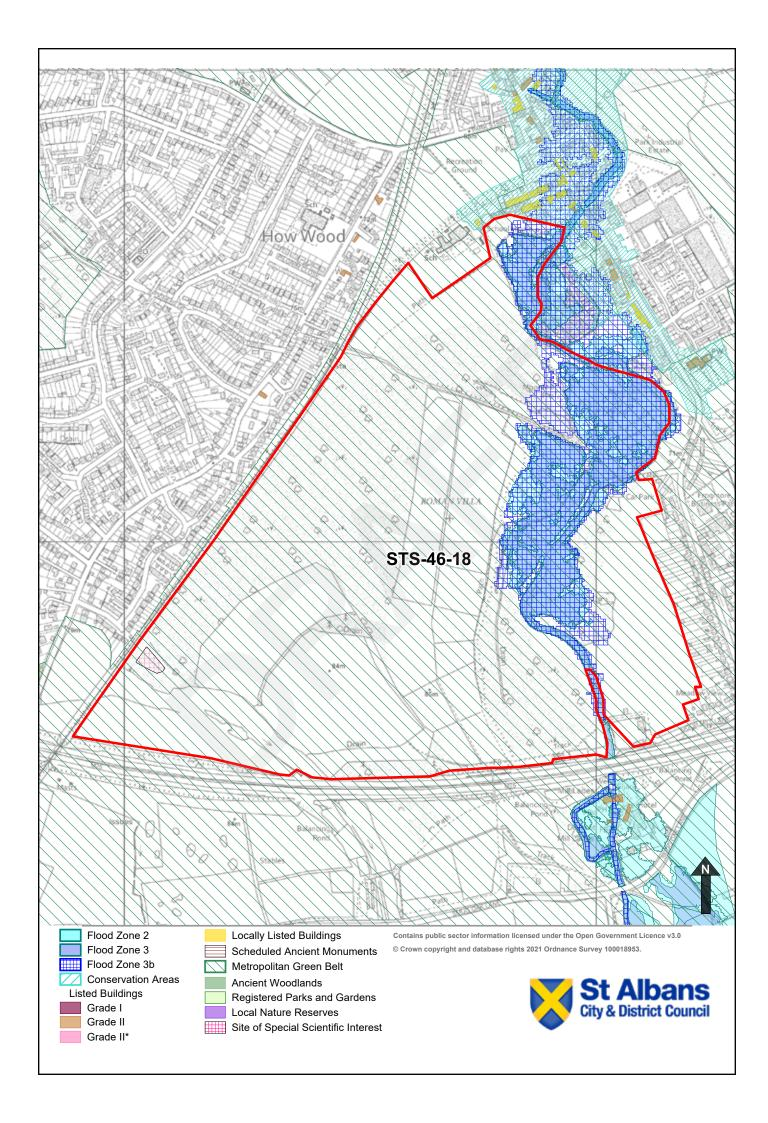
Potential Employment - Land Area (in hectares): N/A

Potential Other Uses - Land Area (in hectares): N/A

Achievability Conclusions:

Yes, at this moment in time there are no known abnormal costs that will affect its viability, such as land contamination. The site is considered to be potentially achievable.

Overall Conclusions



Site Reference: STS-47-21	Site Address: Land east of Lye Lane
Parish: St Stephen	Site area (hectares): 6.58
Existing use: Nightclub & Bar (Vacant) / Pai	ntball Centre / Residential
	ite is located to the east of Lye Lane and north of d, with a residential dwelling adjoining the boundary
Relevant Planning History	
5/2017/2801, Certificate of Lawfulness (existinguildings; Appeal Allowed In part On 26/06/20	ng) - Use as paintballing centre with ancillary 020

Absolute Constraints			
Ancient Woodland(s)*	Yes	Registered Parks & Garden(s)*	No
Air Quality Management Area(s)*	No	Ancient Scheduled Monument(s)*	No
Flood Zone 3B*	No	Site of Special Scientific Interest*	No
Local Nature Reserves	No		
	Non-Absolut	e Constraints	
Listed Building(s)*	No	Flood Zone 2*	No
Locally Listed Building(s)*	No	Flood Zone 3*	No
Conservation Area*	No	Source Protection Inner Zone (SPZ1)	No
Archeological Sites Subject to Recording Conditions	No	Source Protection Outer Zone (SPZ2)	Yes
Archaeological Sites for Local Preservation	No	Source Protection Total Catchment Zone (SPZ3)	Yes
Metropolitan Green Belt*	Yes	Existing Section 41 NERC Habitat Act 2006 (Cat 1)	Yes
Tree Preservation Order(s)	Yes	Existing habitat not currently qualifying under S41 of the NERC Habitat Act 2006 (Cat 2)	No
Public Open Space(s)	No	High priority for habitat creation (Cat 3A)	Yes
Local Wildlife Sites	Yes	Medium priority for habitat creation (Cat 3B)	No
Landscape Character Area(s)	Yes	Lower priority for habitat creation (Cat 3C)	No
Minerals Safeguarding Area(s) - Brick	No	Regionally Important Geological and Geomorphological Sites	No
Minerals Safeguarding Area(s) - Sand and Gravel	Yes		

Constraints shown on constraints map

At this initial stage, the site is considered to be potentially suitable subject to absolute and non-absolute constraints being reasonably mitigated. Evidence base work, including a Green Belt Review, is underway and may change the site suitability in the future.

<u>Availability</u>

Landowner: Private

Site Promoter: AD Practice Ltd (David Parry)

Availability Conclusions:

Yes. The site has been put forward through the 'call for sites' process, indicating it is available. Currently no known legal or land ownership issues are associated with the site preventing development from coming forward.

Achievability

Proposed Use: Housing

Estimated Delivery Timescale (housing): 1-10 years

Potential Number Of Homes: 85

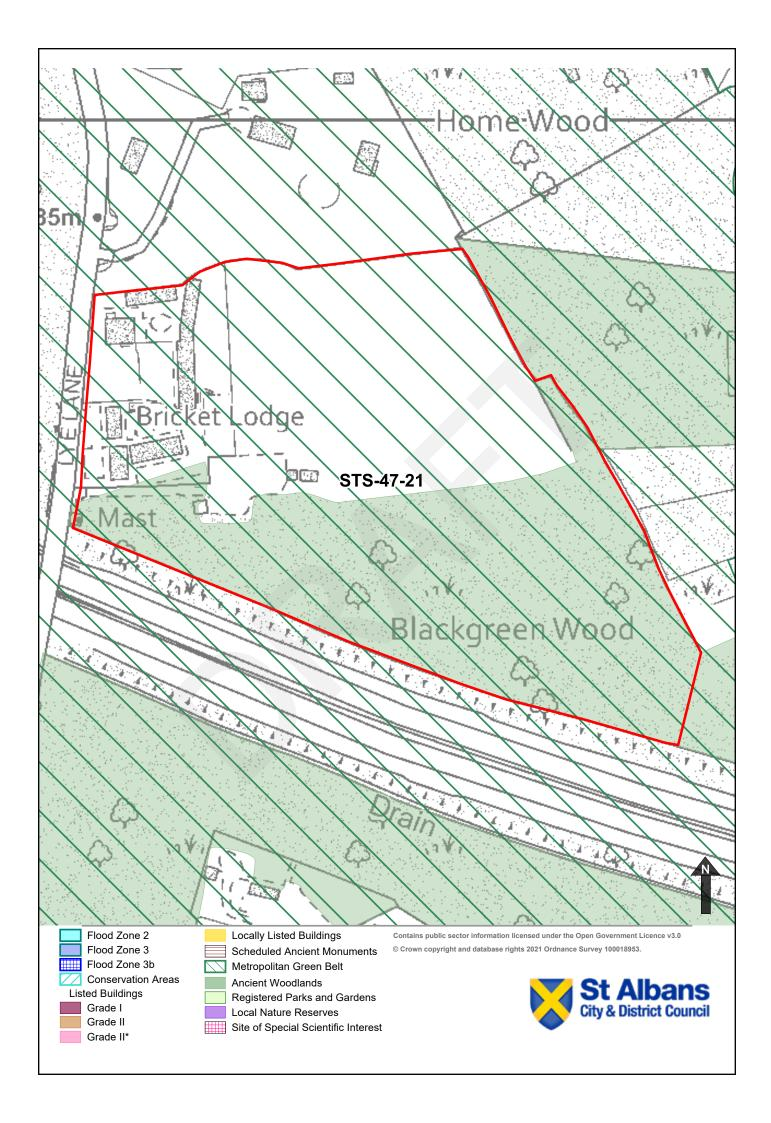
Potential Employment - Land Area (in hectares): N/A

Potential Other Uses - Land Area (in hectares): N/A

Achievability Conclusions:

Yes, at this moment in time there are no known abnormal costs that will affect its viability, such as land contamination. The site is considered to be potentially achievable.

Overall Conclusions



Site Reference: STS-48-21	Site Address: Land at Park Street Lane
Parish: St Stephen	Site area (hectares): 2.26
Existing use: Vacant	
are located on the opposite side of Park Stree	e is flanked by Park Street Lane on the west undary. A small number of residential dwellings t Lane, with woodland beyond. Open are located the site is the residential area of How Wood. The
Relevant Planning History	
Relevant Flaming History	
No Relevant Planning History.	
Ç ,	

Absolute Constraints				
Ancient Woodland(s)*	No	Registered Parks & Garden(s)*	No	
Air Quality Management Area(s)*	No	Ancient Scheduled Monument(s)*	No	
Flood Zone 3B*	No	Site of Special Scientific Interest*	No	
Local Nature Reserves	No			
	Non-Absolut	e Constraints		
Listed Building(s)*	No	Flood Zone 2*	No	
Locally Listed Building(s)*	No	Flood Zone 3*	No	
Conservation Area*	No	Source Protection Inner Zone (SPZ1)	Yes	
Archeological Sites Subject to Recording Conditions	No	Source Protection Outer Zone (SPZ2)	Yes	
Archaeological Sites for Local Preservation	No	Source Protection Total Catchment Zone (SPZ3)	Yes	
Metropolitan Green Belt*	Yes	Existing Section 41 NERC Habitat Act 2006 (Cat 1)	Yes	
Tree Preservation Order(s)	No	Existing habitat not currently qualifying under S41 of the NERC Habitat Act 2006 (Cat 2)	Yes	
Public Open Space(s)	No	High priority for habitat creation (Cat 3A)	Yes	
Local Wildlife Sites	No	Medium priority for habitat creation (Cat 3B)	No	
Landscape Character Area(s)	Yes	Lower priority for habitat creation (Cat 3C)	No	
Minerals Safeguarding Area(s) - Brick	No	Regionally Important Geological and Geomorphological Sites	No	
Minerals Safeguarding Area(s) - Sand and Gravel	Yes			

^{*} Constraints shown on constraints map

At this initial stage, the site is considered to be potentially suitable subject to absolute and non-absolute constraints being reasonably mitigated. Evidence base work, including a Green Belt Review, is underway and may change the site suitability in the future.

Availability

Landowner: Private

Site Promoter: Bidwells (Derek Bromley)

Availability Conclusions:

Yes. The site has been put forward through the 'call for sites' process, indicating it is available. Currently no known legal or land ownership issues are associated with the site preventing development from coming forward.

Achievability

Proposed Use: Housing

Estimated Delivery Timescale (housing): 1-10 years

Potential Number Of Homes: 55

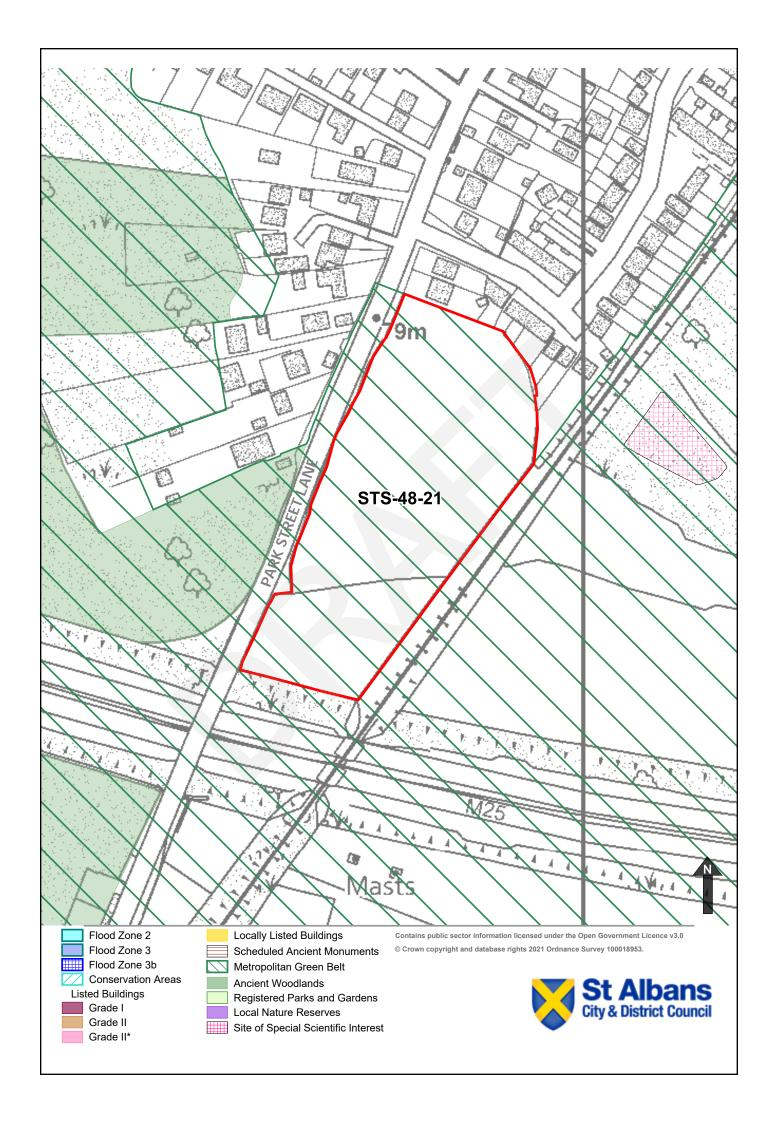
Potential Employment - Land Area (in hectares): N/A

Potential Other Uses - Land Area (in hectares): N/A

Achievability Conclusions:

Yes, at this moment in time there are no known abnormal costs that will affect its viability, such as land contamination. The site is considered to be potentially achievable.

Overall Conclusions



Site Reference: STS-49-17	Site Address: Former Butterfly World, Miriam Lane, Chiswell Green, St Albans
Parish: St Stephen	Site area (hectares): 12.67
Existing use: Vacant	

Character of site and surroundings: The site is located to the south of Chiswell Green Lane, beyond which are open fields. To the south and east are open fields, with a Farm located to the west. The site boundary includes Miriam Lane, which is accessible from Noke Lane to the south.

Relevant Planning History

5/2008/2878, Erection of twelve temporary buildings to provide catering and retail facilities and butterfly exhibition; Approved 06/03/20099

5/2008/2877 Erection of toilet block, display space and services buildings ancillary to Butterfly World Biome; Approved 06/02/2009

5/2003/1343, Erection of building for the exhibition of butterflies and plants in association with the Gardens of The Rose with related horticultural training and research complex, visitors centre, cafeteria, coach/car parking and access drive; Approved 16/02/2005

5/1999/0055, Erection of horticultural training and research complex, visitor centre, cafeteria, ancillary buildings and new access drive; Appeal Allowed 25/10/2000

Absolute Constraints			
Ancient Woodland(s)*	No	Registered Parks & Garden(s)*	No
Air Quality Management Area(s)*	No	Ancient Scheduled Monument(s)*	No
Flood Zone 3B*	No	Site of Special Scientific Interest*	No
Local Nature Reserves	No		
	Non-Absolut	e Constraints	
Listed Building(s)*	No	Flood Zone 2*	No
Locally Listed Building(s)*	No	Flood Zone 3*	No
Conservation Area*	No	Source Protection Inner Zone (SPZ1)	No
Archeological Sites Subject to Recording Conditions	No	Source Protection Outer Zone (SPZ2)	Yes
Archaeological Sites for Local Preservation	No	Source Protection Total Catchment Zone (SPZ3)	Yes
Metropolitan Green Belt*	Yes	Existing Section 41 NERC Habitat Act 2006 (Cat 1)	Yes
Tree Preservation Order(s)	Yes	Existing habitat not currently qualifying under S41 of the NERC Habitat Act 2006 (Cat 2)	Yes
Public Open Space(s)	No	High priority for habitat creation (Cat 3A)	Yes
Local Wildlife Sites	No	Medium priority for habitat creation (Cat 3B)	Yes
Landscape Character Area(s)	Yes	Lower priority for habitat creation (Cat 3C)	No
Minerals Safeguarding Area(s) - Brick	No	Regionally Important Geological and Geomorphological Sites	No
Minerals Safeguarding Area(s) - Sand and Gravel	Yes		

Constraints shown on constraints map

At this initial stage, the site is considered to be potentially suitable subject to absolute and non-absolute constraints being reasonably mitigated. Evidence base work, including a Green Belt Review, is underway and may change the site suitability in the future.

Availability

Landowner: Private

Site Promoter: Bidwells (Derek Bromley)

Availability Conclusions:

Yes. The site has been put forward through the 'call for sites' process, indicating it is available. Currently no known legal or land ownership issues are associated with the site preventing development from coming forward.

Achievability

Proposed Use: Housing

Estimated Delivery Timescale (housing): 1-10 years

Potential Number Of Homes: 305

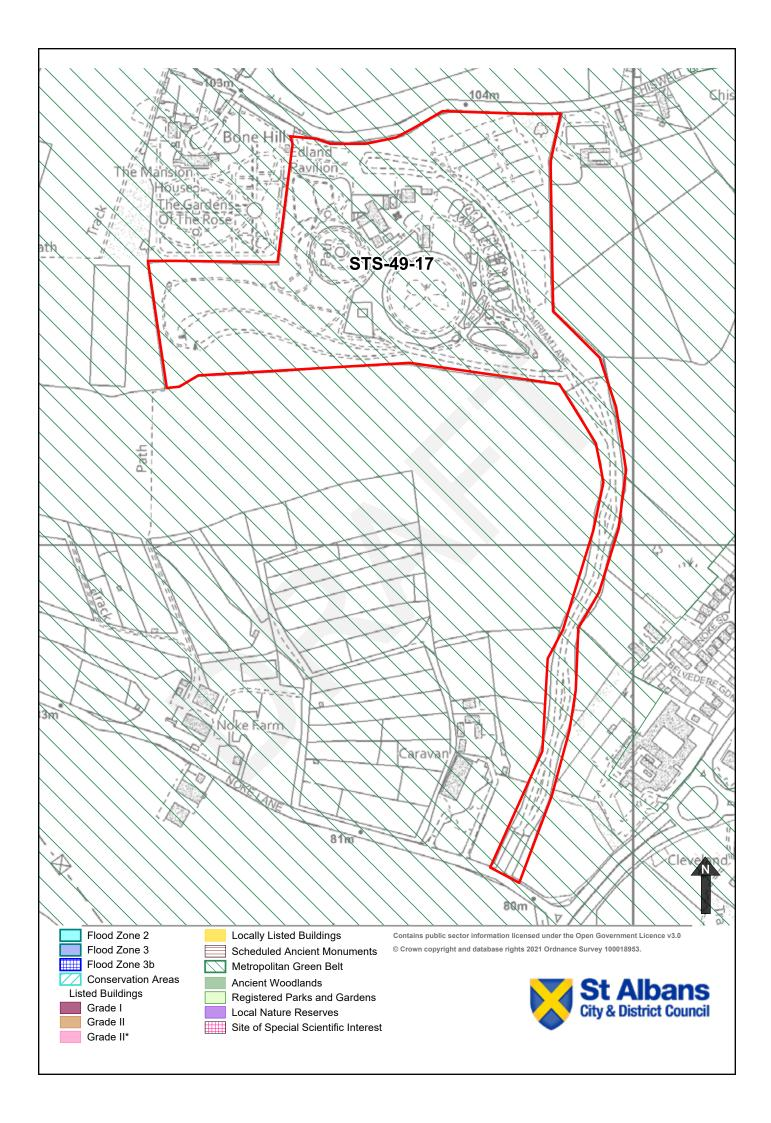
Potential Employment - Land Area (in hectares): N/A

Potential Other Uses - Land Area (in hectares): N/A

Achievability Conclusions:

Yes, at this moment in time there are no known abnormal costs that will affect its viability, such as land contamination. The site is considered to be potentially achievable.

Overall Conclusions



Site Reference: STS-49-21	Site Address: Former Butterfly World, Miriam Lane
Parish: St Stephen	Site area (hectares): 10.93
Existing use: Vacant	

Character of site and surroundings: The site is located to the south of Chiswell Green Lane, beyond which are open fields. To the south and east are open fields, with a Farm located to the west. The site is also accessible from Miriam Lane, which leads to Noke Lane to the south.

Relevant Planning History

5/2008/2878, Erection of twelve temporary buildings to provide catering and retail facilities and butterfly exhibition; Approved 06/03/20099

5/2008/2877 Erection of toilet block, display space and services buildings ancillary to Butterfly World Biome; Approved 06/02/2009

5/2003/1343, Erection of building for the exhibition of butterflies and plants in association with the Gardens of The Rose with related horticultural training and research complex, visitors centre, cafeteria, coach/car parking and access drive; Approved 16/02/2005

5/1999/0055, Erection of horticultural training and research complex, visitor centre, cafeteria, ancillary buildings and new access drive; Appeal Allowed 25/10/2000

Absolute Constraints				
Ancient Woodland(s)*	No	Registered Parks & Garden(s)*	No	
Air Quality Management Area(s)*	No	Ancient Scheduled Monument(s)*	No	
Flood Zone 3B*	No	Site of Special Scientific Interest*	No	
Local Nature Reserves	No			
	Non-Absolut	e Constraints		
Listed Building(s)*	No	Flood Zone 2*	No	
Locally Listed Building(s)*	No	Flood Zone 3*	No	
Conservation Area*	No	Source Protection Inner Zone (SPZ1)	No	
Archeological Sites Subject to Recording Conditions	No	Source Protection Outer Zone (SPZ2)	Yes	
Archaeological Sites for Local Preservation	No	Source Protection Total Catchment Zone (SPZ3)	Yes	
Metropolitan Green Belt*	Yes	Existing Section 41 NERC Habitat Act 2006 (Cat 1)	Yes	
Tree Preservation Order(s)	No	Existing habitat not currently qualifying under S41 of the NERC Habitat Act 2006 (Cat 2)	Yes	
Public Open Space(s)	No	High priority for habitat creation (Cat 3A)	Yes	
Local Wildlife Sites	No	Medium priority for habitat creation (Cat 3B)	Yes	
Landscape Character Area(s)	Yes	Lower priority for habitat creation (Cat 3C)	No	
Minerals Safeguarding Area(s) - Brick	No	Regionally Important Geological and Geomorphological Sites	No	
Minerals Safeguarding Area(s) - Sand and Gravel	Yes			

^{*} Constraints shown on constraints map

At this initial stage, the site is considered to be potentially suitable subject to absolute and non-absolute constraints being reasonably mitigated. Evidence base work, including a Green Belt Review, is underway and may change the site suitability in the future.

Availability

Landowner: Private

Site Promoter: DLA Town Planning (Simon Andrews)

Availability Conclusions:

Yes. The site has been put forward through the 'call for sites' process, indicating it is available. Currently no known legal or land ownership issues are associated with the site preventing development from coming forward.

Achievability

Proposed Use: Housing

Estimated Delivery Timescale (housing): 1-10 years

Potential Number Of Homes: 265

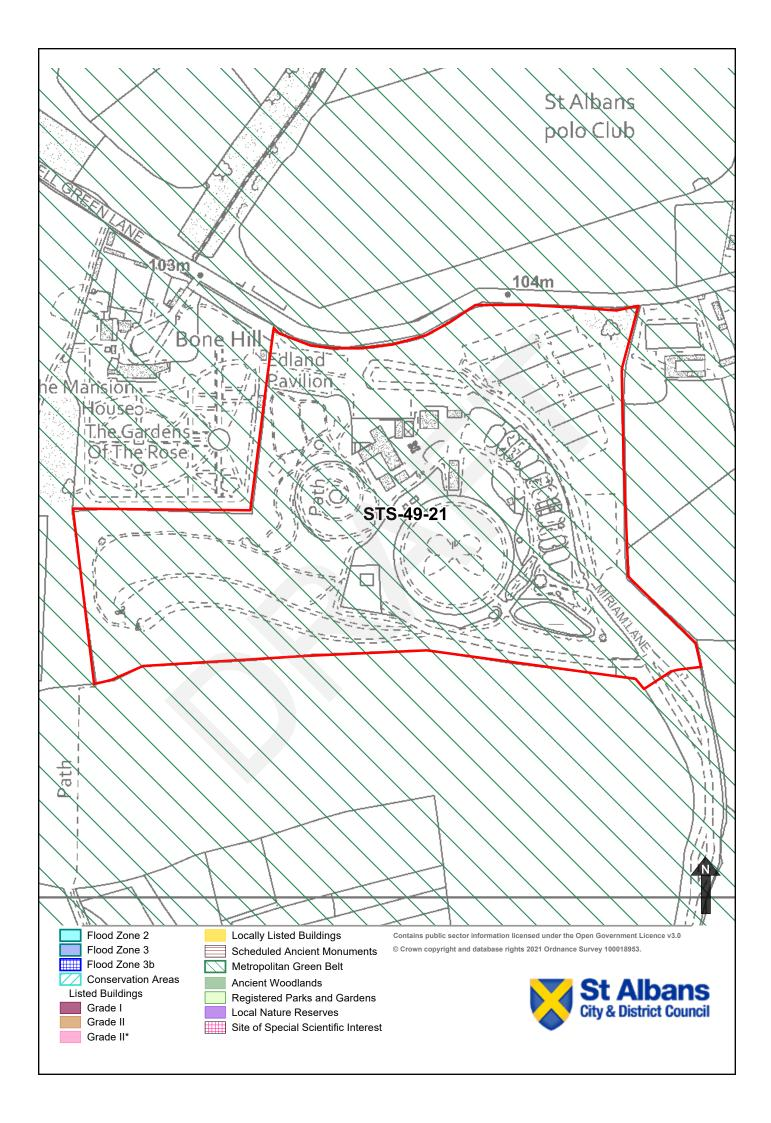
Potential Employment - Land Area (in hectares): N/A

Potential Other Uses - Land Area (in hectares): N/A

Achievability Conclusions:

Yes, at this moment in time there are no known abnormal costs that will affect its viability, such as land contamination. The site is considered to be potentially achievable.

Overall Conclusions



Site Reference: STS-50-16	Site Address: Harper Lodge Farm, Harper Lane, Radlett
Parish: St Stephen	Site area (hectares): 4.29
Existing use: Employment	
=	Mainline railway line and Watling Street to the west, with ee belt beyond, to the north. Open fields / paddocks to ce. Open fields / paddocks to the south.
Relevant Planning History	
5/2017/0419 Change of use of waste tra and machinery and storage equipment; A	nsfer station to the storage and parking of vehicles, plant Approved 11/04/2017

Absolute Constraints			
Ancient Woodland(s)*	No	Registered Parks & Garden(s)*	No
Air Quality Management Area(s)*	No	Ancient Scheduled Monument(s)*	No
Flood Zone 3B*	No	Site of Special Scientific Interest*	No
Local Nature Reserves	No		
	Non-Absolut	e Constraints	
Listed Building(s)*	No	Flood Zone 2*	No
Locally Listed Building(s)*	No	Flood Zone 3*	No
Conservation Area*	No	Source Protection Inner Zone (SPZ1)	Yes
Archeological Sites Subject to Recording Conditions	No	Source Protection Outer Zone (SPZ2)	Yes
Archaeological Sites for Local Preservation	No	Source Protection Total Catchment Zone (SPZ3)	Yes
Metropolitan Green Belt*	Yes	Existing Section 41 NERC Habitat Act 2006 (Cat 1)	Yes
Tree Preservation Order(s)	No	Existing habitat not currently qualifying under S41 of the NERC Habitat Act 2006 (Cat 2)	Yes
Public Open Space(s)	No	High priority for habitat creation (Cat 3A)	Yes
Local Wildlife Sites	No	Medium priority for habitat creation (Cat 3B)	No
Landscape Character Area(s)	Yes	Lower priority for habitat creation (Cat 3C)	No
Minerals Safeguarding Area(s) - Brick	No	Regionally Important Geological and Geomorphological Sites	No
Minerals Safeguarding Area(s) - Sand and Gravel	No		

Constraints shown on constraints map

At this initial stage, the site is considered to be potentially suitable subject to absolute and non-absolute constraints being reasonably mitigated. Evidence base work, including a Green Belt Review, is underway and may change the site suitability in the future.

Availability

Landowner: Private

Site Promoter: Bidwells (Derek Bromley)

Availability Conclusions:

Yes. The site has been put forward through the 'call for sites' process, indicating it is available. Currently no known legal or land ownership issues are associated with the site preventing development from coming forward.

Achievability

Proposed Use: Housing

Estimated Delivery Timescale (housing): 1-10 years

Potential Number Of Homes: 105

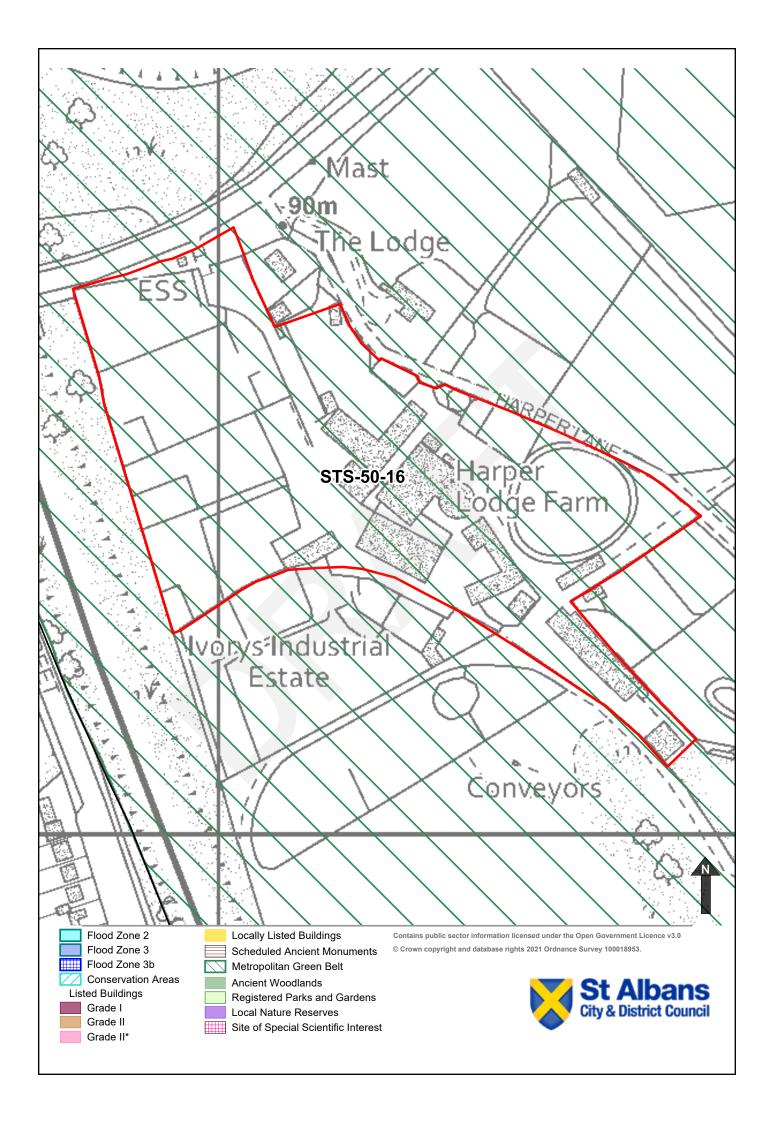
Potential Employment - Land Area (in hectares): N/A

Potential Other Uses - Land Area (in hectares): N/A

Achievability Conclusions:

Yes, at this moment in time there are no known abnormal costs that will affect its viability, such as land contamination. The site is considered to be potentially achievable.

Overall Conclusions



Site Reference: STS-50-18	Site Address: Harper Lodge Industrial Estate, Harper Lane, Radlett
Parish: St Stephen	Site area (hectares): 7.41
Existing use: Industrial Storage / Waste	transfer / Soil Screening / Equestrian
_	Mainline railway line and Watling Street to the west, with see belt beyond, to the north. Open fields / paddocks to se. Open fields / paddocks to the south.
Relevant Planning History	
5/2017/0419 Change of use of waste trar and machinery and storage equipment; A	nsfer station to the storage and parking of vehicles, plant Approved 11/04/2017

Absolute Constraints			
Ancient Woodland(s)*	Yes	Registered Parks & Garden(s)*	No
Air Quality Management Area(s)*	No	Ancient Scheduled Monument(s)*	No
Flood Zone 3B*	No	Site of Special Scientific Interest*	No
Local Nature Reserves	No		
	Non-Absolut	e Constraints	
Listed Building(s)*	Yes	Flood Zone 2*	No
Locally Listed Building(s)*	No	Flood Zone 3*	No
Conservation Area*	No	Source Protection Inner Zone (SPZ1)	Yes
Archeological Sites Subject to Recording Conditions	No	Source Protection Outer Zone (SPZ2)	Yes
Archaeological Sites for Local Preservation	No	Source Protection Total Catchment Zone (SPZ3)	Yes
Metropolitan Green Belt*	Yes	Existing Section 41 NERC Habitat Act 2006 (Cat 1)	Yes
Tree Preservation Order(s)	No	Existing habitat not currently qualifying under S41 of the NERC Habitat Act 2006 (Cat 2)	Yes
Public Open Space(s)	No	High priority for habitat creation (Cat 3A)	Yes
Local Wildlife Sites	Yes	Medium priority for habitat creation (Cat 3B)	Yes
Landscape Character Area(s)	Yes	Lower priority for habitat creation (Cat 3C)	No
Minerals Safeguarding Area(s) - Brick	No	Regionally Important Geological and Geomorphological Sites	No
Minerals Safeguarding Area(s) - Sand and Gravel	Yes		

^{*} Constraints shown on constraints map

At this initial stage, the site is considered to be potentially suitable subject to absolute and non-absolute constraints being reasonably mitigated. Evidence base work, including a Green Belt Review, is underway and may change the site suitability in the future.

Availability

Landowner: Private

Site Promoter: Bidwells (Derek Bromley)

Availability Conclusions:

Yes. The site has been put forward through the 'call for sites' process, indicating it is available. Currently no known legal or land ownership issues are associated with the site preventing development from coming forward.

Achievability

Proposed Use: Housing

Estimated Delivery Timescale (housing): 1-10 years

Potential Number Of Homes: 175

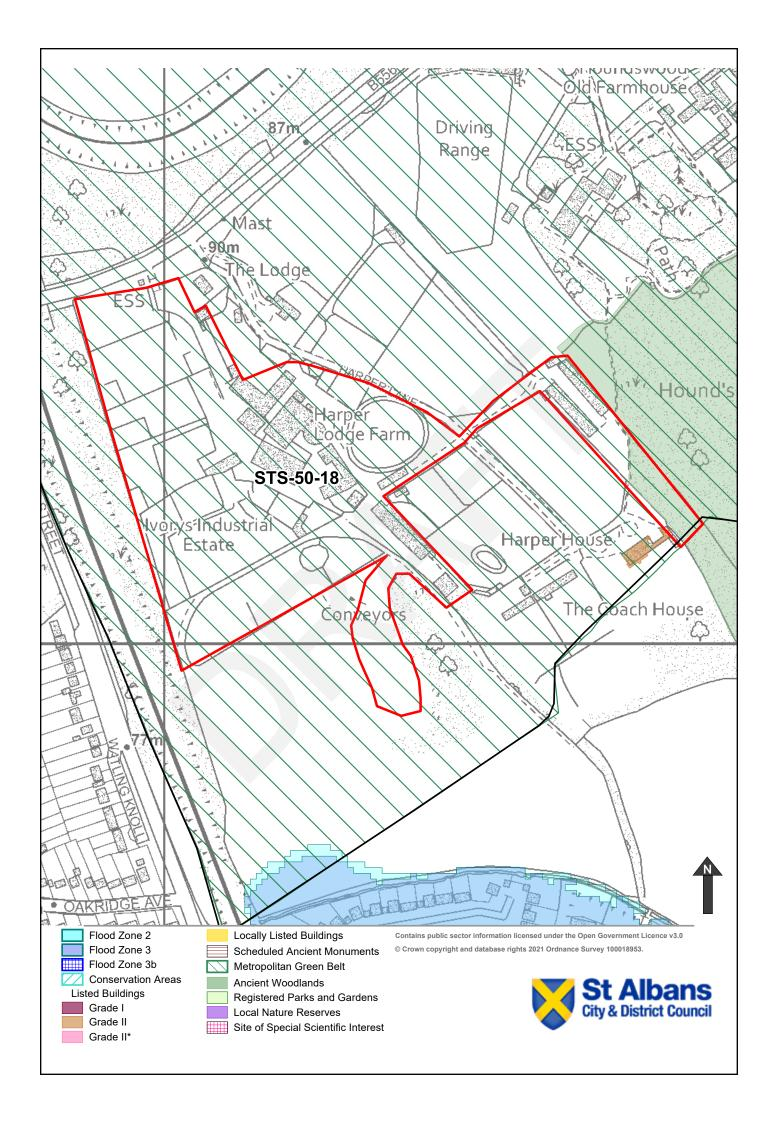
Potential Employment - Land Area (in hectares): N/A

Potential Other Uses - Land Area (in hectares): N/A

Achievability Conclusions:

Yes, at this moment in time there are no known abnormal costs that will affect its viability, such as land contamination. The site is considered to be potentially achievable.

Overall Conclusions



OV D 6 OTO 50 04	
Site Reference: STS-50-21	Site Address: Harper Lane Industrial Site and
	Racing Stables, Harper Lane
Parish: St Stephen	Site area (hectares): 5.25
Existing use: Employment / Equestrian	
	Mainline railway line and Watling Street to the west, with
	ee belt beyond, to the north. Open fields / paddocks to
the east, containing an isolated residence	e. Open helds / paddocks to the south.
Relevant Planning History	
Nelevant Flamming History	
5/2017/0419 Change of use of waste trar	nsfer station to the storage and parking of vehicles, plant
and machinery and storage equipment; A	

Absolute Constraints				
Ancient Woodland(s)*	No	Registered Parks & Garden(s)*	No	
Air Quality Management Area(s)*	No	Ancient Scheduled Monument(s)*	No	
Flood Zone 3B*	No	Site of Special Scientific Interest*	No	
Local Nature Reserves	No			
	Non-Absolut	e Constraints		
Listed Building(s)*	No	Flood Zone 2*	No	
Locally Listed Building(s)*	No	Flood Zone 3*	No	
Conservation Area*	No	Source Protection Inner Zone (SPZ1)	Yes	
Archeological Sites Subject to Recording Conditions	No	Source Protection Outer Zone (SPZ2)	Yes	
Archaeological Sites for Local Preservation	No	Source Protection Total Catchment Zone (SPZ3)	Yes	
Metropolitan Green Belt*	Yes	Existing Section 41 NERC Habitat Act 2006 (Cat 1)	Yes	
Tree Preservation Order(s)	No	Existing habitat not currently qualifying under S41 of the NERC Habitat Act 2006 (Cat 2)	Yes	
Public Open Space(s)	No	High priority for habitat creation (Cat 3A)	Yes	
Local Wildlife Sites	No	Medium priority for habitat creation (Cat 3B)	Yes	
Landscape Character Area(s)	Yes	Lower priority for habitat creation (Cat 3C)	No	
Minerals Safeguarding Area(s) - Brick	No	Regionally Important Geological and Geomorphological Sites	No	
Minerals Safeguarding Area(s) - Sand and Gravel	No			

^{*} Constraints shown on constraints map

At this initial stage, the site is considered to be potentially suitable subject to absolute and non-absolute constraints being reasonably mitigated. Evidence base work, including a Green Belt Review, is underway and may change the site suitability in the future.

<u>Availability</u>

Landowner: Private

Site Promoter: Bidwells (Derek Bromley)

Availability Conclusions:

Yes. The site has been put forward through the 'call for sites' process, indicating it is available. Currently no known legal or land ownership issues are associated with the site preventing development from coming forward.

Achievability

Proposed Use: Housing

Estimated Delivery Timescale (housing): 1-10 years

Potential Number Of Homes: 130

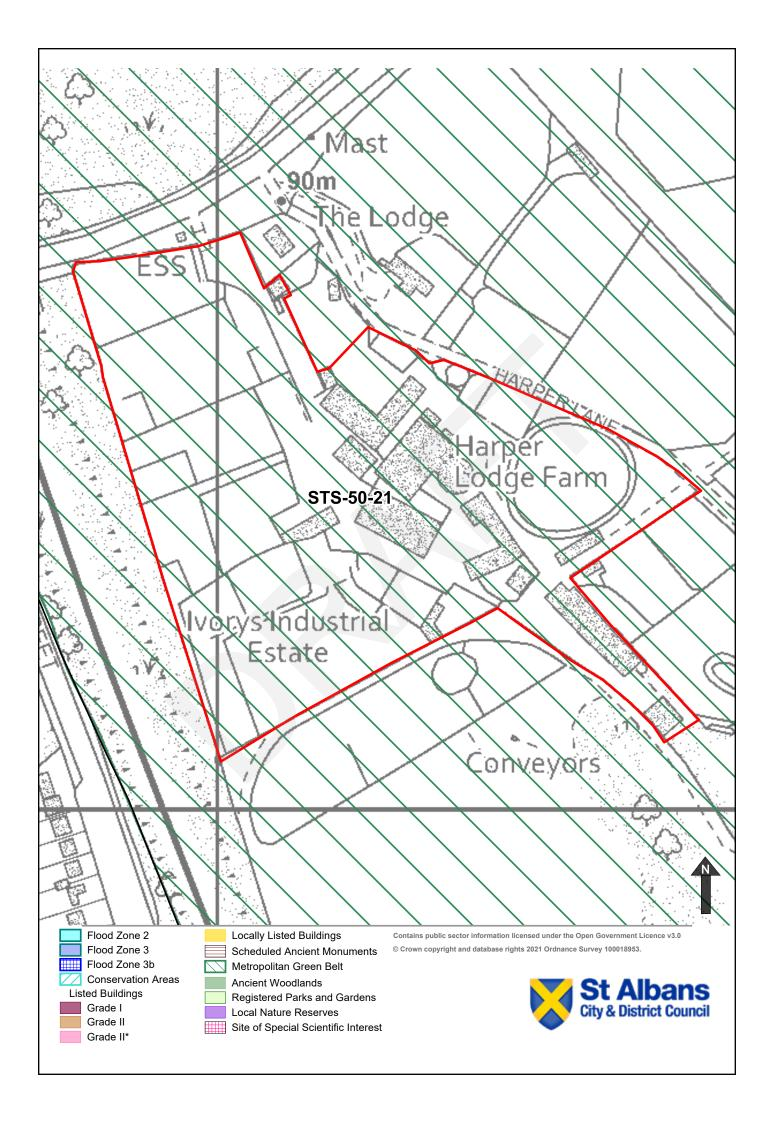
Potential Employment - Land Area (in hectares): N/A

Potential Other Uses - Land Area (in hectares): N/A

Achievability Conclusions:

Yes, at this moment in time there are no known abnormal costs that will affect its viability, such as land contamination. The site is considered to be potentially achievable.

Overall Conclusions



Site Reference: STS-51-21	Site Address: Harper Lane Industrial Site, Harper Lane
Parish: St Stephen	Site area (hectares): 20.11
Existing use: Employment	
	Mainline railway line and Watling Street to the west, with tree belt beyond, to the north. Golf Driving Range / ddocks to the south.
Relevant Planning History	
5/2021/2446 livestock feed and agricult	tural farm equipment; Decision PENDING.
5/2017/0419 Change of use of waste tra and machinery and storage equipment;	ansfer station to the storage and parking of vehicles, plant Approved 11/04/2017

Absolute Constraints				
Ancient Woodland(s)*	Yes	Registered Parks & Garden(s)*	No	
Air Quality Management Area(s)*	No	Ancient Scheduled Monument(s)*	No	
Flood Zone 3B*	No	Site of Special Scientific Interest*	No	
Local Nature Reserves	No			
	Non-Absolut	e Constraints		
Listed Building(s)*	Yes	Flood Zone 2*	Yes	
Locally Listed Building(s)*	No	Flood Zone 3*	Yes	
Conservation Area*	No	Source Protection Inner Zone (SPZ1)	Yes	
Archeological Sites Subject to Recording Conditions	Yes	Source Protection Outer Zone (SPZ2)	Yes	
Archaeological Sites for Local Preservation	No	Source Protection Total Catchment Zone (SPZ3)	Yes	
Metropolitan Green Belt*	Yes	Existing Section 41 NERC Habitat Act 2006 (Cat 1)	Yes	
Tree Preservation Order(s)	No	Existing habitat not currently qualifying under S41 of the NERC Habitat Act 2006 (Cat 2)	Yes	
Public Open Space(s)	No	High priority for habitat creation (Cat 3A)	Yes	
Local Wildlife Sites	Yes	Medium priority for habitat creation (Cat 3B)	Yes	
Landscape Character Area(s)	Yes	Lower priority for habitat creation (Cat 3C)	No	
Minerals Safeguarding Area(s) - Brick	No	Regionally Important Geological and Geomorphological Sites	No	
Minerals Safeguarding Area(s) - Sand and Gravel	Yes			

^{*} Constraints shown on constraints map

At this initial stage, the site is considered to be potentially suitable subject to absolute and non-absolute constraints being reasonably mitigated. Evidence base work, including a Green Belt Review, is underway and may change the site suitability in the future.

<u>Availability</u>

Landowner: Private

Site Promoter: Bidwells (Derek Bromley)

Availability Conclusions:

Yes. The site has been put forward through the 'call for sites' process, indicating it is available. Currently no known legal or land ownership issues are associated with the site preventing development from coming forward.

Achievability

Proposed Use: Housing

Estimated Delivery Timescale (housing): 1-15 years

Potential Number Of Homes: 455

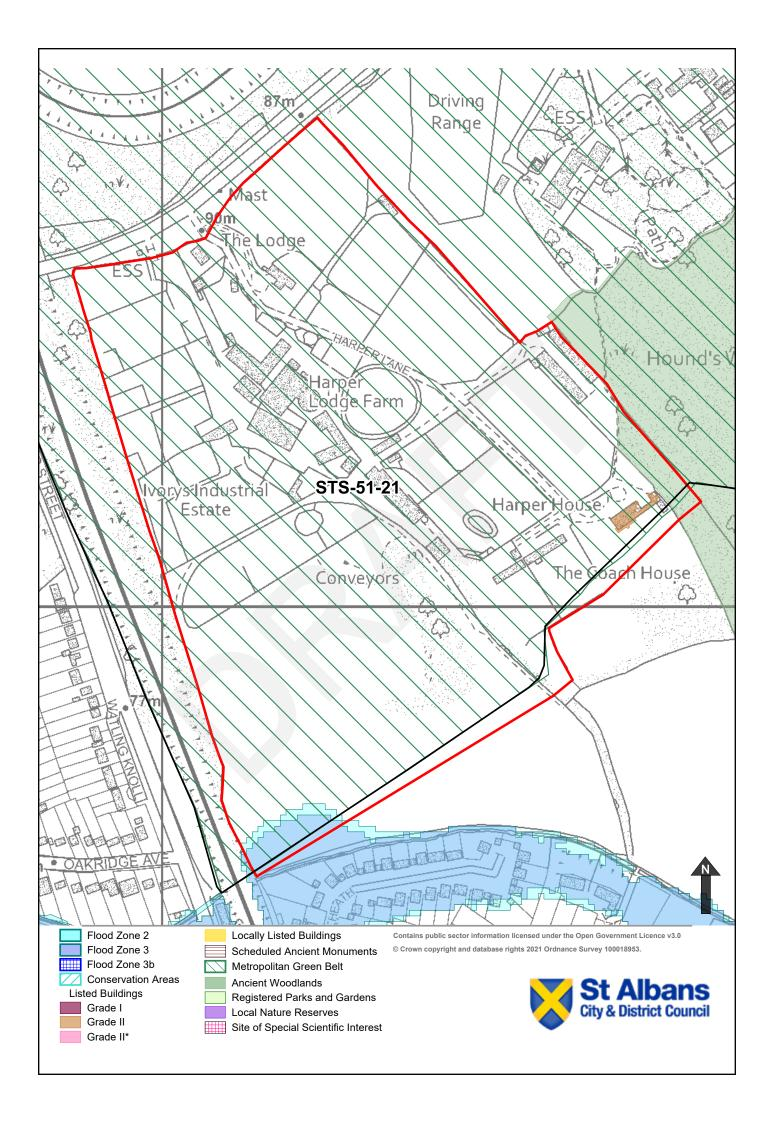
Potential Employment - Land Area (in hectares): N/A

Potential Other Uses - Land Area (in hectares): N/A

Achievability Conclusions:

Yes, at this moment in time there are no known abnormal costs that will affect its viability, such as land contamination. The site is considered to be potentially achievable.

Overall Conclusions



Site Reference: STS-52-16	Site Address: South of Burydell Lane, west of River Ver, Park Street
Parish: St Stephen	Site area (hectares): 0.11
Existing use: Vacant	
	Green space / scrub / vacant land to the east and partly the west and partly to the south. Allotments over Burydell
Relevant Planning History	
No Relevant Planning History.	

Absolute Constraints			
Ancient Woodland(s)*	No	Registered Parks & Garden(s)*	No
Air Quality Management Area(s)*	No	Ancient Scheduled Monument(s)*	No
Flood Zone 3B*	Yes (Not Suitable)	Site of Special Scientific Interest*	No
Local Nature Reserves	No		
	Non-Absolut	e Constraints	
Listed Building(s)*	No	Flood Zone 2*	Yes
Locally Listed Building(s)*	No	Flood Zone 3*	Yes
Conservation Area*	Yes	Source Protection Inner Zone (SPZ1)	No
Archeological Sites Subject to Recording Conditions	No	Source Protection Outer Zone (SPZ2)	Yes
Archaeological Sites for Local Preservation	No	Source Protection Total Catchment Zone (SPZ3)	Yes
Metropolitan Green Belt*	Yes	Existing Section 41 NERC Habitat Act 2006 (Cat 1)	Yes
Tree Preservation Order(s)	No	Existing habitat not currently qualifying under S41 of the NERC Habitat Act 2006 (Cat 2)	No
Public Open Space(s)	No	High priority for habitat creation (Cat 3A)	Yes
Local Wildlife Sites	No	Medium priority for habitat creation (Cat 3B)	No
Landscape Character Area(s)	Yes	Lower priority for habitat creation (Cat 3C)	No
Minerals Safeguarding Area(s) - Brick	No	Regionally Important Geological and Geomorphological Sites	No
Minerals Safeguarding Area(s) - Sand and Gravel	Yes		

^{*} Constraints shown on constraints map

The site is not suitable. The site is located entirely within Flood Zone 3B. The site is of insufficient size to provide a capacity for five or more dwellings.

Availability

Landowner: Private

Site Promoter: DLA Town Planning

Availability Conclusions:

N/A

Achievability

Proposed Use: Housing

Estimated Delivery Timescale (housing): N/A

Potential Number Of Homes: N/A

Potential Employment - Land Area (in hectares): N/A

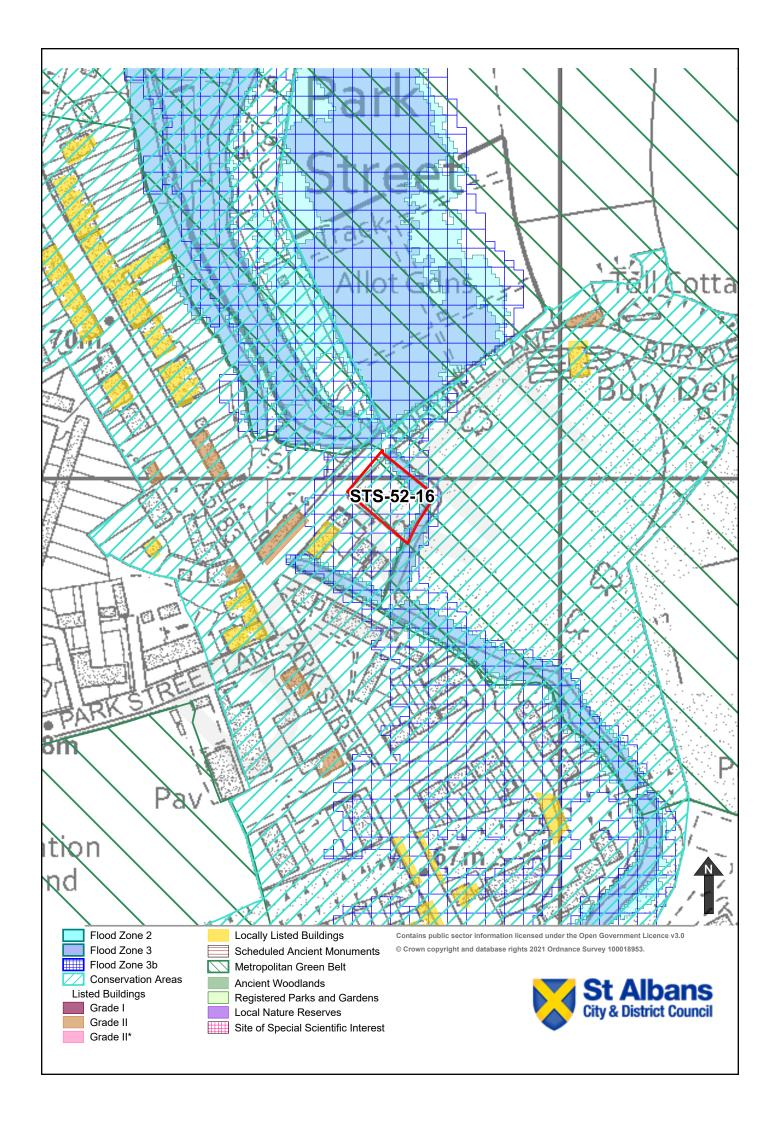
Potential Other Uses - Land Area (in hectares): N/A

Achievability Conclusions:

N/A

Overall Conclusions

The site is not being progressed as it is not considered suitable.



Site Reference: STS-53-21	Site Address: Land north of Chiswell Green
	Lane and east of The Croft, Chiswell Green
Parish: St Stephen	Site area (hectares): 14.41
Existing use: Former Polo Field / Grazi	ng / Paddocks
	Site located to the north of Chiswell Green Lane. Open
	of the site, with vacant site previously Butterfly World, to
the south. Residential properties within t	Chiswell Green border the site to the east.
Relevant Planning History	
No Relevant Planning History.	

Absolute Constraints			
Ancient Woodland(s)*	No	Registered Parks & Garden(s)*	No
Air Quality Management Area(s)*	No	Ancient Scheduled Monument(s)*	No
Flood Zone 3B*	No	Site of Special Scientific Interest*	No
Local Nature Reserves	No		
	Non-Absolut	e Constraints	
Listed Building(s)*	No	Flood Zone 2*	No
Locally Listed Building(s)*	No	Flood Zone 3*	No
Conservation Area*	No	Source Protection Inner Zone (SPZ1)	No
Archeological Sites Subject to Recording Conditions	No	Source Protection Outer Zone (SPZ2)	Yes
Archaeological Sites for Local Preservation	No	Source Protection Total Catchment Zone (SPZ3)	Yes
Metropolitan Green Belt*	Yes	Existing Section 41 NERC Habitat Act 2006 (Cat 1)	No
Tree Preservation Order(s)	No	Existing habitat not currently qualifying under S41 of the NERC Habitat Act 2006 (Cat 2)	Yes
Public Open Space(s)	No	High priority for habitat creation (Cat 3A)	Yes
Local Wildlife Sites	No	Medium priority for habitat creation (Cat 3B)	Yes
Landscape Character Area(s)	Yes	Lower priority for habitat creation (Cat 3C)	No
Minerals Safeguarding Area(s) - Brick	No	Regionally Important Geological and Geomorphological Sites	No
Minerals Safeguarding Area(s) - Sand and Gravel	Yes		

Constraints shown on constraints map

At this initial stage, the site is considered to be potentially suitable subject to absolute and non-absolute constraints being reasonably mitigated. Evidence base work, including a Green Belt Review, is underway and may change the site suitability in the future.

Availability

Landowner: Private

Site Promoter: McPartland Planning Limited (Brian Parker)

Availability Conclusions:

Yes. The site has been put forward through the 'call for sites' process, indicating it is available. Currently no known legal or land ownership issues are associated with the site preventing development from coming forward.

Achievability

Proposed Use: Housing, Community Facilities, Biodiversity Improvements

Estimated Delivery Timescale (housing): 1-15 years

Potential Number Of Homes: 350

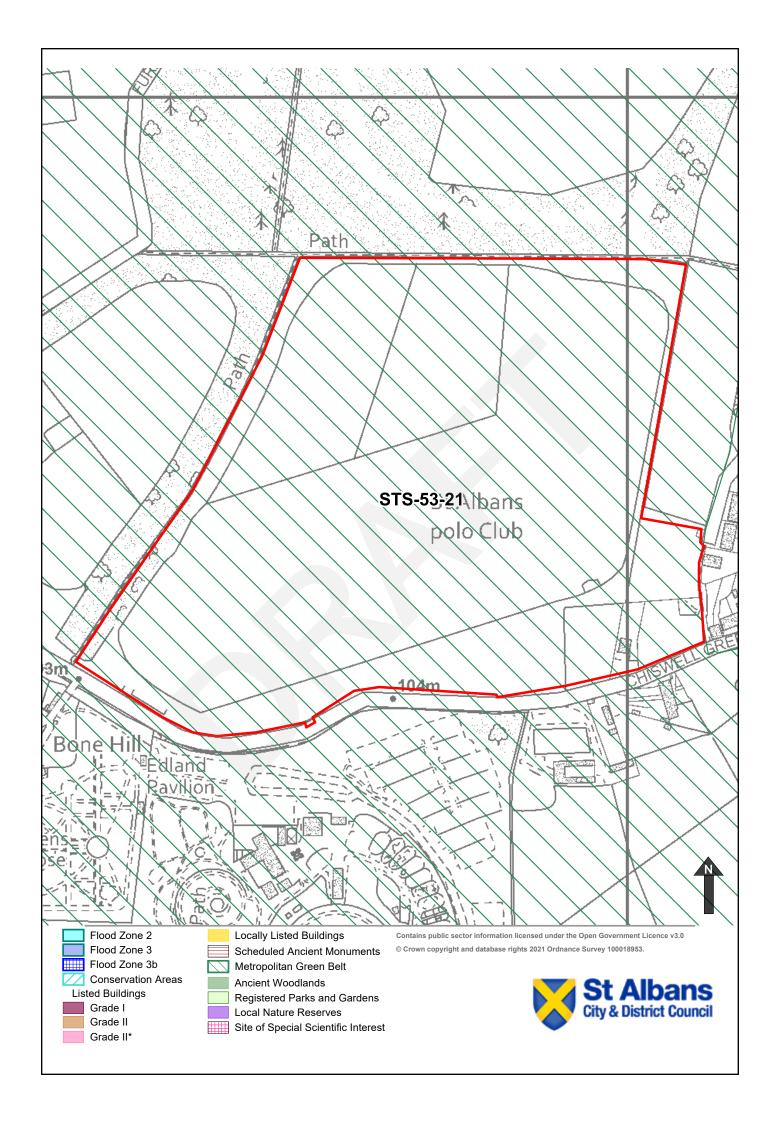
Potential Employment - Land Area (in hectares): N/A

Potential Other Uses - Land Area (in hectares): Not specified

Achievability Conclusions:

Yes, at this moment in time there are no known abnormal costs that will affect its viability, such as land contamination. The site is considered to be potentially achievable.

Overall Conclusions



Site Reference: STS-54-18	Site Address: Land to rear of Nos.45 to 75 Bucknalls Drive, Bricket Wood
Parish: St Stephen	Site area (hectares): 1.51

Existing use: Part residential, part vacant

Character of site and surroundings: The site is located to the east of Bucknalls Drive and is a largely open area of land with some border planting and rough grass. To the east is Bricket Wood Common and to the south, a strip of woodland separates the site from the Building Research Establishment. Some residential dwellings are located to the north of the site

Relevant Planning History

5/2002/0354, Two detached chalet style dwellings (resubmission following approval of 5/1999/0133); Approved 30/04/2002

5/2000/1878, Erection of detached chalet bungalow; Approved 28/12/2000

5/2000/1343, Erection of two detached chalet bungalows; Approved 18/08/2000

5/1999/0133, Two detached chalet style dwellings; Approved 24/08/2001

5/1997/1955, Erection of three detached dwellings and associated parking and access; Approved (appeal allowed) 19/08/1998

5/1997/1674, Detached dwelling; Approved 21/10/1997

5/1997/0325, Five detached dwellings and access road; Approved 15/04/1997

5/1995/1247, Retention of dwelling - amendment to permission 5/1992/0122; Approved 26/09/1995

5/1992/0122, Two dwellings with detached garages; Approved 25/06/1993

5/1986/0284, Permanent use of land as a cattery; Approved 09/05/1986

Absolute Constraints			
Ancient Woodland(s)*	No	Registered Parks & Garden(s)*	No
Air Quality Management Area(s)*	No	Ancient Scheduled Monument(s)*	No
Flood Zone 3B*	No	Site of Special Scientific Interest*	No
Local Nature Reserves	No		
	Non-Absolut	e Constraints	
Listed Building(s)*	No	Flood Zone 2*	No
Locally Listed Building(s)*	No	Flood Zone 3*	No
Conservation Area*	No	Source Protection Inner Zone (SPZ1)	No
Archeological Sites Subject to Recording Conditions	No	Source Protection Outer Zone (SPZ2)	Yes
Archaeological Sites for Local Preservation	No	Source Protection Total Catchment Zone (SPZ3)	Yes
Metropolitan Green Belt*	Yes	Existing Section 41 NERC Habitat Act 2006 (Cat 1)	Yes
Tree Preservation Order(s)	Yes	Existing habitat not currently qualifying under S41 of the NERC Habitat Act 2006 (Cat 2)	No
Public Open Space(s)	No	High priority for habitat creation (Cat 3A)	Yes
Local Wildlife Sites	Yes	Medium priority for habitat creation (Cat 3B)	No
Landscape Character Area(s)	Yes	Lower priority for habitat creation (Cat 3C)	No
Minerals Safeguarding Area(s) - Brick	No	Regionally Important Geological and Geomorphological Sites	No
Minerals Safeguarding Area(s) - Sand and Gravel	Yes		

Constraints shown on constraints map

At this initial stage, the site is considered to be potentially suitable subject to absolute and non-absolute constraints being reasonably mitigated. Evidence base work, including a Green Belt Review, is underway and may change the site suitability in the future.

Availability

Landowner: Private

Site Promoter: DLA Town Planning (Simon Andrews)

Availability Conclusions:

Yes. The site has been put forward through the 'call for sites' process, indicating it is available. Currently no known legal or land ownership issues are associated with the site preventing development from coming forward.

Achievability

Proposed Use: Housing

Estimated Delivery Timescale (housing): 1-10 years

Potential Number Of Homes: 55

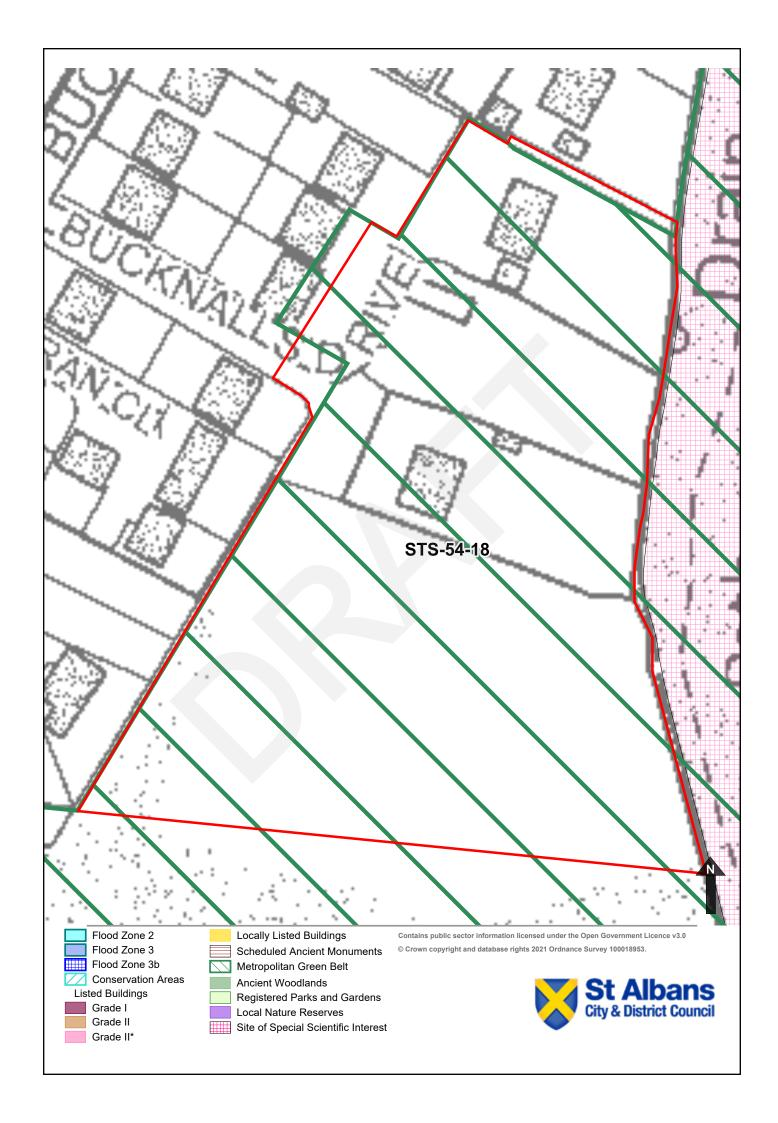
Potential Employment - Land Area (in hectares): N/A

Potential Other Uses - Land Area (in hectares): N/A

Achievability Conclusions:

Yes, at this moment in time there are no known abnormal costs that will affect its viability, such as land contamination. The site is considered to be potentially achievable.

Overall Conclusions



Site Reference: STS-54-21	Site Address: Land at 47 & 55 Bucknalls Drive
Parish: St Stephen	Site area (hectares): 1.28

Existing use: Residential / Woodland / Grassland

Character of site and surroundings: The site is located to the east of Bucknalls Drive and is a largely open area of land with some border planting and rough grass. To the east is Bricket Wood Common and to the south, a strip of woodland separates the site from the Building Research Establishment. Some residential dwellings are located to the north of the site

Relevant Planning History

5/2002/0354, Two detached chalet style dwellings (resubmission following approval of 5/1999/0133); Approved 30/04/2002

5/2000/1343, Erection of two detached chalet bungalows; Approved 18/08/2000

5/1999/0133, Two detached chalet style dwellings; Approved 24/08/2001

5/1998/0504, Detached dwelling; Approved 27/05/1998

5/1997/1674, Detached dwelling; Approved 21/10/1997

5/1997/0325, Five detached dwellings and access road; Approved 15/04/1997

5/1995/1247, Retention of dwelling - amendment to permission 5/1992/0122; Approved 26/09/1995

5/1986/0284, Permanent use of land as a cattery; Approved 09/05/1986

Absolute Constraints			
Ancient Woodland(s)*	No	Registered Parks & Garden(s)*	No
Air Quality Management Area(s)*	No	Ancient Scheduled Monument(s)*	No
Flood Zone 3B*	No	Site of Special Scientific Interest*	No
Local Nature Reserves	No		
	Non-Absolut	e Constraints	
Listed Building(s)*	No	Flood Zone 2*	No
Locally Listed Building(s)*	No	Flood Zone 3*	No
Conservation Area*	No	Source Protection Inner Zone (SPZ1)	No
Archeological Sites Subject to Recording Conditions	No	Source Protection Outer Zone (SPZ2)	Yes
Archaeological Sites for Local Preservation	No	Source Protection Total Catchment Zone (SPZ3)	Yes
Metropolitan Green Belt*	Yes	Existing Section 41 NERC Habitat Act 2006 (Cat 1)	Yes
Tree Preservation Order(s)	Yes	Existing habitat not currently qualifying under S41 of the NERC Habitat Act 2006 (Cat 2)	No
Public Open Space(s)	No	High priority for habitat creation (Cat 3A)	Yes
Local Wildlife Sites	Yes	Medium priority for habitat creation (Cat 3B)	No
Landscape Character Area(s)	Yes	Lower priority for habitat creation (Cat 3C)	No
Minerals Safeguarding Area(s) - Brick	No	Regionally Important Geological and Geomorphological Sites	No
Minerals Safeguarding Area(s) - Sand and Gravel	Yes		

Constraints shown on constraints map

At this initial stage, the site is considered to be potentially suitable subject to absolute and non-absolute constraints being reasonably mitigated. Evidence base work, including a Green Belt Review, is underway and may change the site suitability in the future.

<u>Availability</u>

Landowner: Private

Site Promoter: DLA Town Planning (Simon Andrews)

Availability Conclusions:

Yes. The site has been put forward through the 'call for sites' process, indicating it is available. Currently no known legal or land ownership issues are associated with the site preventing development from coming forward.

Achievability

Proposed Use: Housing

Estimated Delivery Timescale (housing): 1-5 years. (Delivery is subject to the site promoter providing evidence that the site will come forward in the first five years of the Local Plan. This evidence will need to respond to the definition of deliverable and evidence required to prove deliverability as set out in the NPPF and PPG).

Potential Number Of Homes: 45

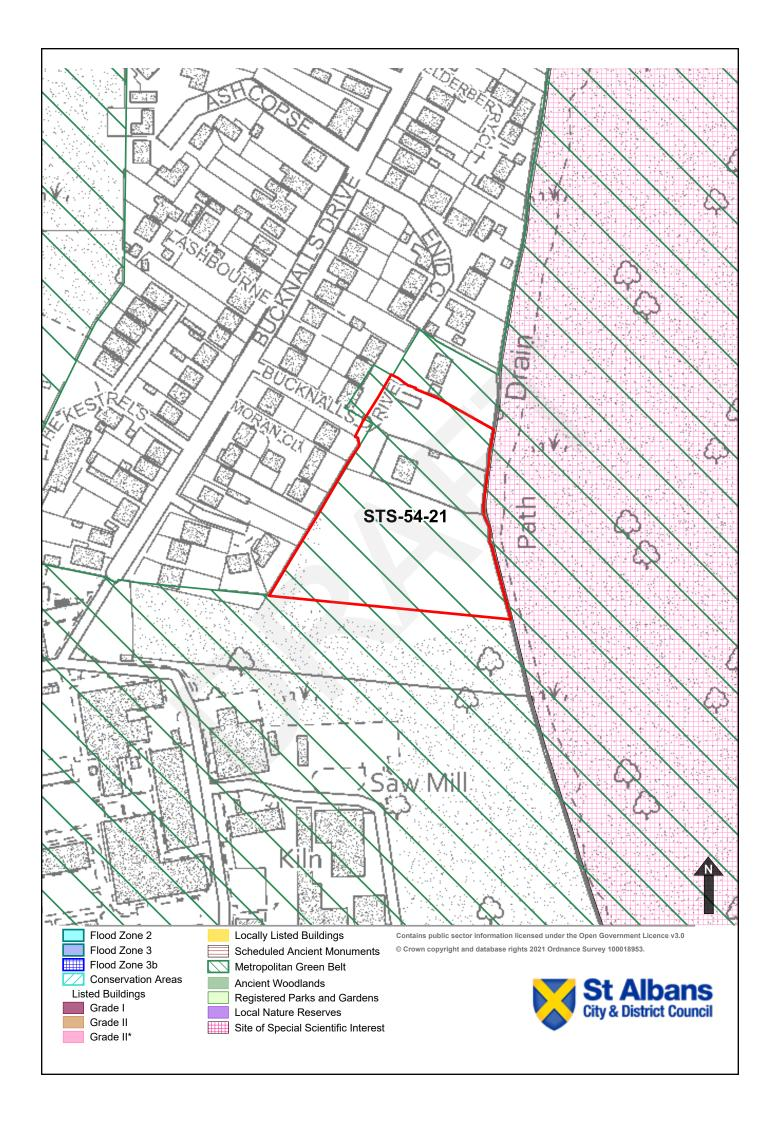
Potential Employment - Land Area (in hectares): N/A

Potential Other Uses - Land Area (in hectares): N/A

Achievability Conclusions:

Yes, at this moment in time there are no known abnormal costs that will affect its viability, such as land contamination. The site is considered to be potentially achievable.

Overall Conclusions



Site Reference: STS-55-21	Site Address: Rural Estate land at Waterdell, adj to Mount Pleasant JMI
Parish: St Stephen	Site area (hectares): 10.50
Existing use: Agricultural	
school, residential and business premis	Ancient woodland on north east boundary of site. Various ses to the north. The M1 runs along the western boundary eyond on southern boundary of the site.
Relevant Planning History	
No Relevant Planning History.	
No relevant rialling riistory.	

Absolute Constraints			
Ancient Woodland(s)*	No	Registered Parks & Garden(s)*	No
Air Quality Management Area(s)*	No	Ancient Scheduled Monument(s)*	No
Flood Zone 3B*	No	Site of Special Scientific Interest*	No
Local Nature Reserves	No		
	Non-Absolut	e Constraints	
Listed Building(s)*	No	Flood Zone 2*	No
Locally Listed Building(s)*	No	Flood Zone 3*	No
Conservation Area*	No	Source Protection Inner Zone (SPZ1)	No
Archeological Sites Subject to Recording Conditions	No	Source Protection Outer Zone (SPZ2)	Yes
Archaeological Sites for Local Preservation	No	Source Protection Total Catchment Zone (SPZ3)	Yes
Metropolitan Green Belt*	Yes	Existing Section 41 NERC Habitat Act 2006 (Cat 1)	Yes
Tree Preservation Order(s)	Yes	Existing habitat not currently qualifying under S41 of the NERC Habitat Act 2006 (Cat 2)	No
Public Open Space(s)	No	High priority for habitat creation (Cat 3A)	Yes
Local Wildlife Sites	Yes	Medium priority for habitat creation (Cat 3B)	No
Landscape Character Area(s)	Yes	Lower priority for habitat creation (Cat 3C)	No
Minerals Safeguarding Area(s) - Brick	No	Regionally Important Geological and Geomorphological Sites	No
Minerals Safeguarding Area(s) - Sand and Gravel	Yes		

Constraints shown on constraints map

At this initial stage, the site is considered to be potentially suitable subject to absolute and non-absolute constraints being reasonably mitigated. Evidence base work, including a Green Belt Review, is underway and may change the site suitability in the future.

<u>Availability</u>

Landowner: Public

Site Promoter: Hertfordshire County Council

Availability Conclusions:

Yes. The site has been put forward by the landowner through the 'call for sites' process, indicating it is available. Currently no known legal or land ownership issues are associated with the site preventing development from coming forward.

Achievability

Proposed Use: Housing

Estimated Delivery Timescale (housing): 1-10 years

Potential Number Of Homes: 210

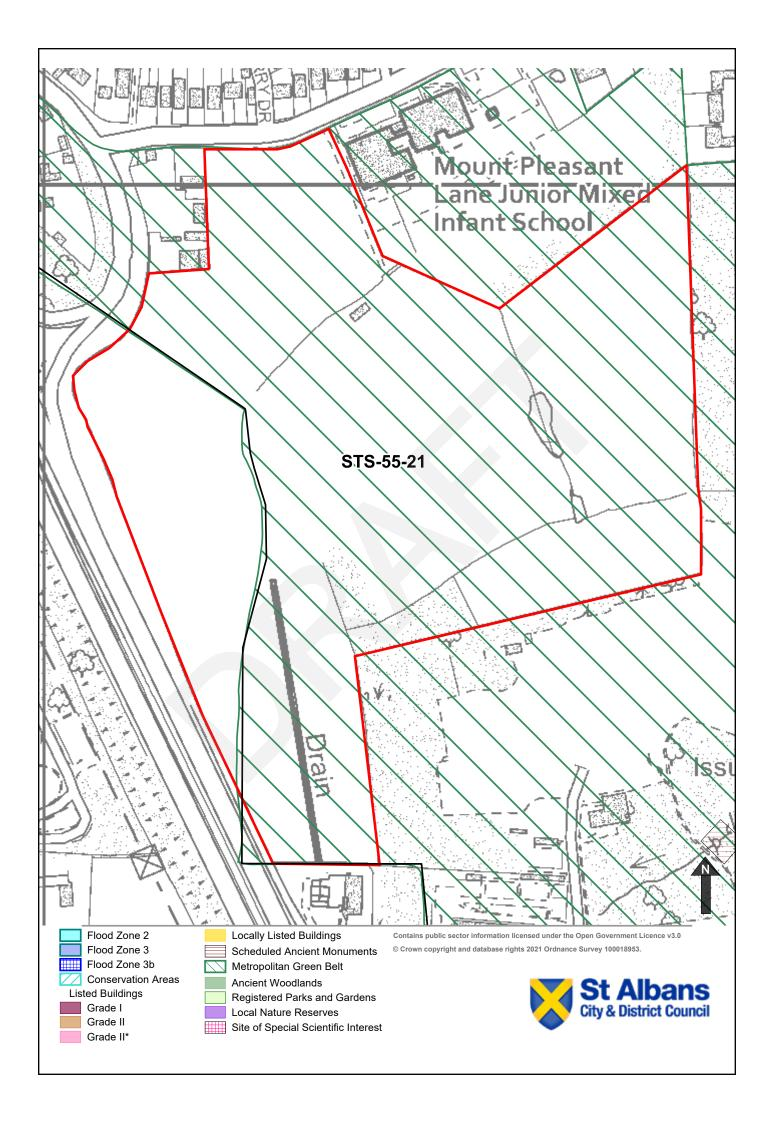
Potential Employment - Land Area (in hectares): N/A

Potential Other Uses - Land Area (in hectares): N/A

Achievability Conclusions:

Yes, at this moment in time there are no known abnormal costs that will affect its viability, such as land contamination. The site is considered to be potentially achievable.

Overall Conclusions



Site Reference: STS-56-21	Site Address: Land at Moor Mill North, Tarmac
Parish: St Stephen	Site area (hectares): 12.26
Existing use: Scrub Land	
	e flanked by the river Ver to the west, with open s within Frogmore are located to the east, with the M25 uth.
Relevant Planning History	
	or the development of Strategic Rail Freight stribution buildings and other related floorspace up to

Absolute Constraints			
Ancient Woodland(s)*	No	Registered Parks & Garden(s)*	No
Air Quality Management Area(s)*	Yes	Ancient Scheduled Monument(s)*	No
Flood Zone 3B*	Yes	Site of Special Scientific Interest*	No
Local Nature Reserves	No		
	Non-Absolut	e Constraints	
Listed Building(s)*	No	Flood Zone 2*	Yes
Locally Listed Building(s)*	No	Flood Zone 3*	Yes
Conservation Area*	No	Source Protection Inner Zone (SPZ1)	Yes
Archeological Sites Subject to Recording Conditions	No	Source Protection Outer Zone (SPZ2)	Yes
Archaeological Sites for Local Preservation	No	Source Protection Total Catchment Zone (SPZ3)	Yes
Metropolitan Green Belt*	Yes	Existing Section 41 NERC Habitat Act 2006 (Cat 1)	Yes
Tree Preservation Order(s)	No	Existing habitat not currently qualifying under S41 of the NERC Habitat Act 2006 (Cat 2)	Yes
Public Open Space(s)	No	High priority for habitat creation (Cat 3A)	Yes
Local Wildlife Sites	Yes	Medium priority for habitat creation (Cat 3B)	No
Landscape Character Area(s)	Yes	Lower priority for habitat creation (Cat 3C)	No
Minerals Safeguarding Area(s) - Brick	No	Regionally Important Geological and Geomorphological Sites	No
Minerals Safeguarding Area(s) - Sand and Gravel	Yes		

^{*} Constraints shown on constraints map

At this initial stage, the site is considered to be potentially suitable subject to absolute and non-absolute constraints being reasonably mitigated. Evidence base work, including a Green Belt Review, is underway and may change the site suitability in the future.

Availability

Landowner: Private

Site Promoter: Turley (Steven Kosky)

Availability Conclusions:

Yes. The site has been put forward through the 'call for sites' process, indicating it is available. Currently no known legal or land ownership issues are associated with the site preventing development from coming forward.

Achievability

Proposed Use: Housing

Estimated Delivery Timescale (housing): 1-10 years

Potential Number Of Homes: 225

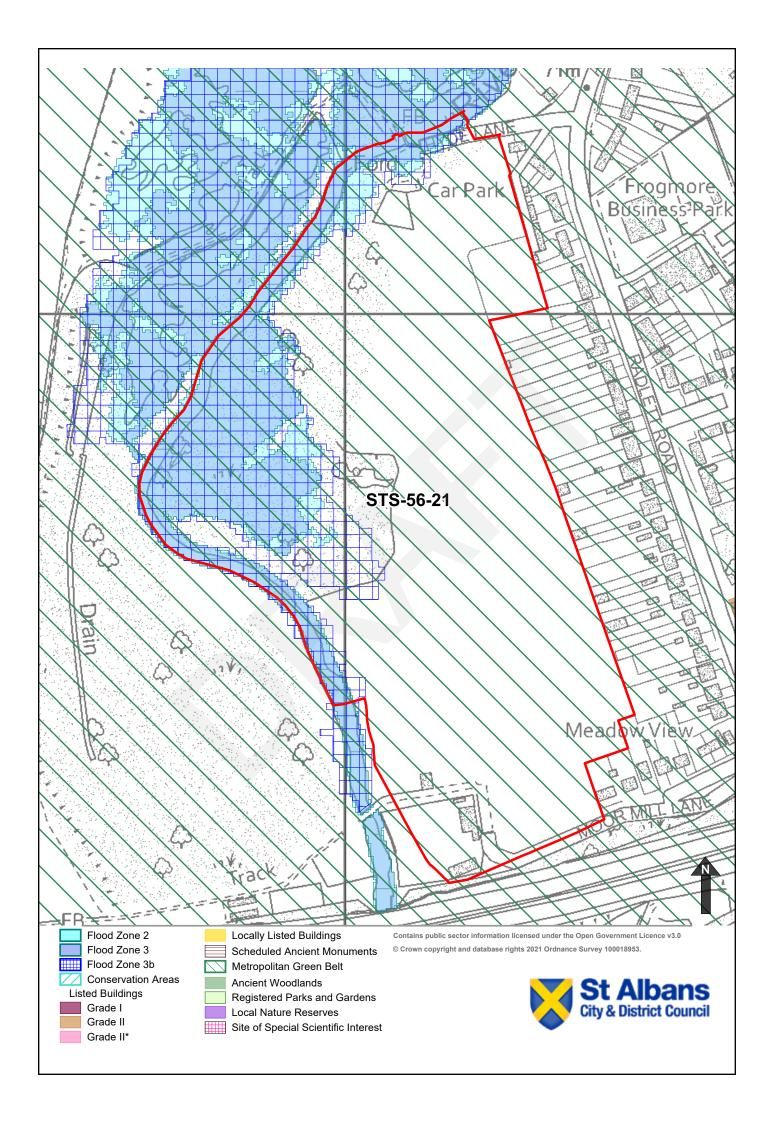
Potential Employment - Land Area (in hectares): N/A

Potential Other Uses - Land Area (in hectares): N/A

Achievability Conclusions:

Yes, at this moment in time there are no known abnormal costs that will affect its viability, such as land contamination. The site is considered to be potentially achievable.

Overall Conclusions



Site Reference: STS-57-21	Site Address: Ashdale Lye Lane Bricket Wood
Parish: St Stephen	Site area (hectares): 2.47
Existing use: Residential	
	uburban residential area and scout hunt located beyond the west. Woodland and line of trees in front of orth. Railway and tree line to the east.
Relevant Planning History	
No Relevant Planning History.	

	Absolute (Constraints	
Ancient Woodland(s)*	No	Registered Parks & Garden(s)*	No
Air Quality Management Area(s)*	No	Ancient Scheduled Monument(s)*	No
Flood Zone 3B*	No	Site of Special Scientific Interest*	No
Local Nature Reserves	No		
	Non-Absolut	e Constraints	
Listed Building(s)*	No	Flood Zone 2*	No
Locally Listed Building(s)*	No	Flood Zone 3*	No
Conservation Area*	No	Source Protection Inner Zone (SPZ1)	Yes
Archeological Sites Subject to Recording Conditions	No	Source Protection Outer Zone (SPZ2)	Yes
Archaeological Sites for Local Preservation	No	Source Protection Total Catchment Zone (SPZ3)	Yes
Metropolitan Green Belt*	Yes	Existing Section 41 NERC Habitat Act 2006 (Cat 1)	Yes
Tree Preservation Order(s)	Yes	Existing habitat not currently qualifying under S41 of the NERC Habitat Act 2006 (Cat 2)	No
Public Open Space(s)	No	High priority for habitat creation (Cat 3A)	Yes
Local Wildlife Sites	Yes	Medium priority for habitat creation (Cat 3B)	No
Landscape Character Area(s)	Yes	Lower priority for habitat creation (Cat 3C)	No
Minerals Safeguarding Area(s) - Brick	No	Regionally Important Geological and Geomorphological Sites	No
Minerals Safeguarding Area(s) - Sand and Gravel	Yes		

Constraints shown on constraints map

At this initial stage, the site is considered to be potentially suitable subject to absolute and non-absolute constraints being reasonably mitigated. Evidence base work, including a Green Belt Review, is underway and may change the site suitability in the future.

Availability

Landowner: Private

Site Promoter: Arrow Planning (Robert Harrison)

Availability Conclusions:

Yes. The site has been put forward through the 'call for sites' process, indicating it is available. Currently no known legal or land ownership issues are associated with the site preventing development from coming forward.

Achievability

Proposed Use: Housing

Estimated Delivery Timescale (housing): 1-10 years

Potential Number Of Homes: 60

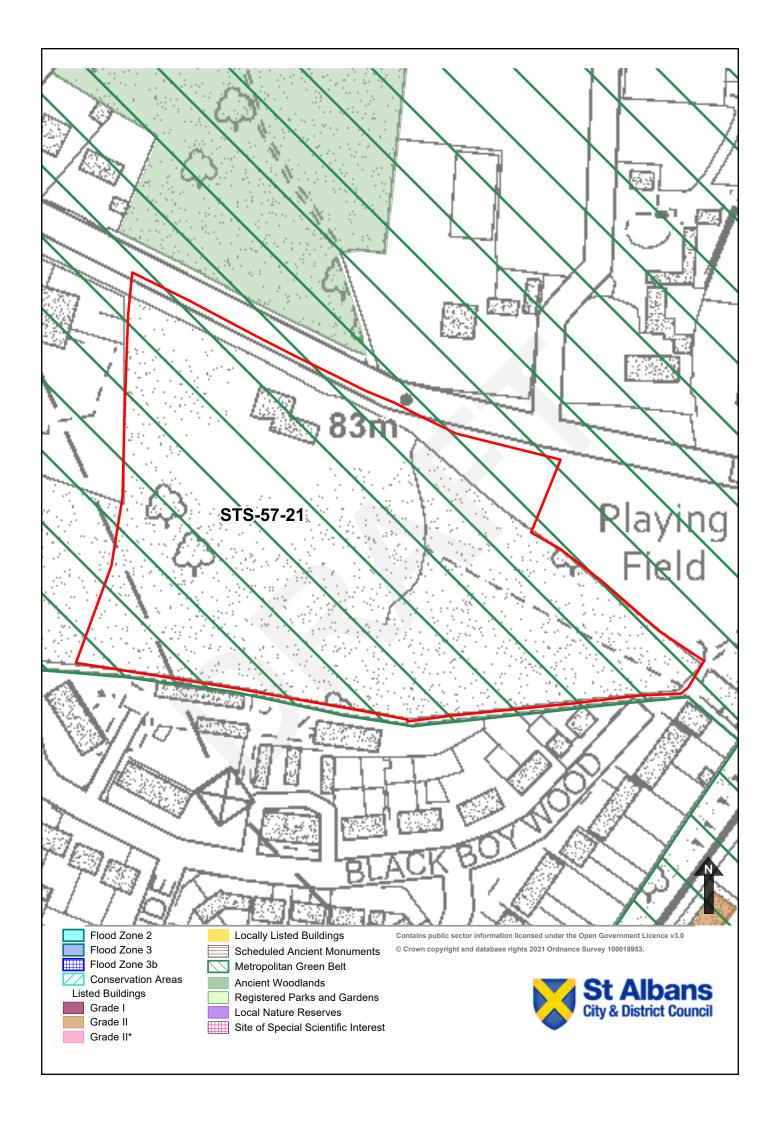
Potential Employment - Land Area (in hectares): N/A

Potential Other Uses - Land Area (in hectares): N/A

Achievability Conclusions:

Yes, at this moment in time there are no known abnormal costs that will affect its viability, such as land contamination. The site is considered to be potentially achievable.

Overall Conclusions



Site Reference: STS-58-21	Site Address: Land west of Cherry Hill
Parish: St Stephen	Site area (hectares): 1.23
Existing use: Grazing	
	Residential properties along the Croft and Cherry Hill I recreation ground to the north east. Open fields to the
Relevant Planning History	
lo Relevant Planning History.	

Absolute Constraints				
Ancient Woodland(s)*	No	Registered Parks & Garden(s)*	No	
Air Quality Management Area(s)*	No	Ancient Scheduled Monument(s)*	No	
Flood Zone 3B*	No	Site of Special Scientific Interest*	No	
Local Nature Reserves	No			
	Non-Absolut	e Constraints		
Listed Building(s)*	No	Flood Zone 2*	No	
Locally Listed Building(s)*	No	Flood Zone 3*	No	
Conservation Area*	No	Source Protection Inner Zone (SPZ1)	No	
Archeological Sites Subject to Recording Conditions	No	Source Protection Outer Zone (SPZ2)	No	
Archaeological Sites for Local Preservation	No	Source Protection Total Catchment Zone (SPZ3)	Yes	
Metropolitan Green Belt*	Yes	Existing Section 41 NERC Habitat Act 2006 (Cat 1)	No	
Tree Preservation Order(s)	No	Existing habitat not currently qualifying under S41 of the NERC Habitat Act 2006 (Cat 2)	Yes	
Public Open Space(s)	No	High priority for habitat creation (Cat 3A)	Yes	
Local Wildlife Sites	No	Medium priority for habitat creation (Cat 3B)	No	
Landscape Character Area(s)	Yes	Lower priority for habitat creation (Cat 3C)	No	
Minerals Safeguarding Area(s) - Brick	No	Regionally Important Geological and Geomorphological Sites	No	
Minerals Safeguarding Area(s) - Sand and Gravel	Yes			

Constraints shown on constraints map

At this initial stage, the site is considered to be potentially suitable subject to absolute and non-absolute constraints being reasonably mitigated. Evidence base work, including a Green Belt Review, is underway and may change the site suitability in the future.

Availability

Landowner: Private

Site Promoter: RPS (Sophia Thorpe)

Availability Conclusions:

Yes. The site has been put forward through the 'call for sites' process, indicating it is available. Currently no known legal or land ownership issues are associated with the site preventing development from coming forward.

Achievability

Proposed Use: Housing

Estimated Delivery Timescale (housing): 1-5 years. (Delivery is subject to the site promoter providing evidence that the site will come forward in the first five years of the Local Plan. This evidence will need to respond to the definition of deliverable and evidence required to prove deliverability as set out in the NPPF and PPG).

Potential Number Of Homes: 45

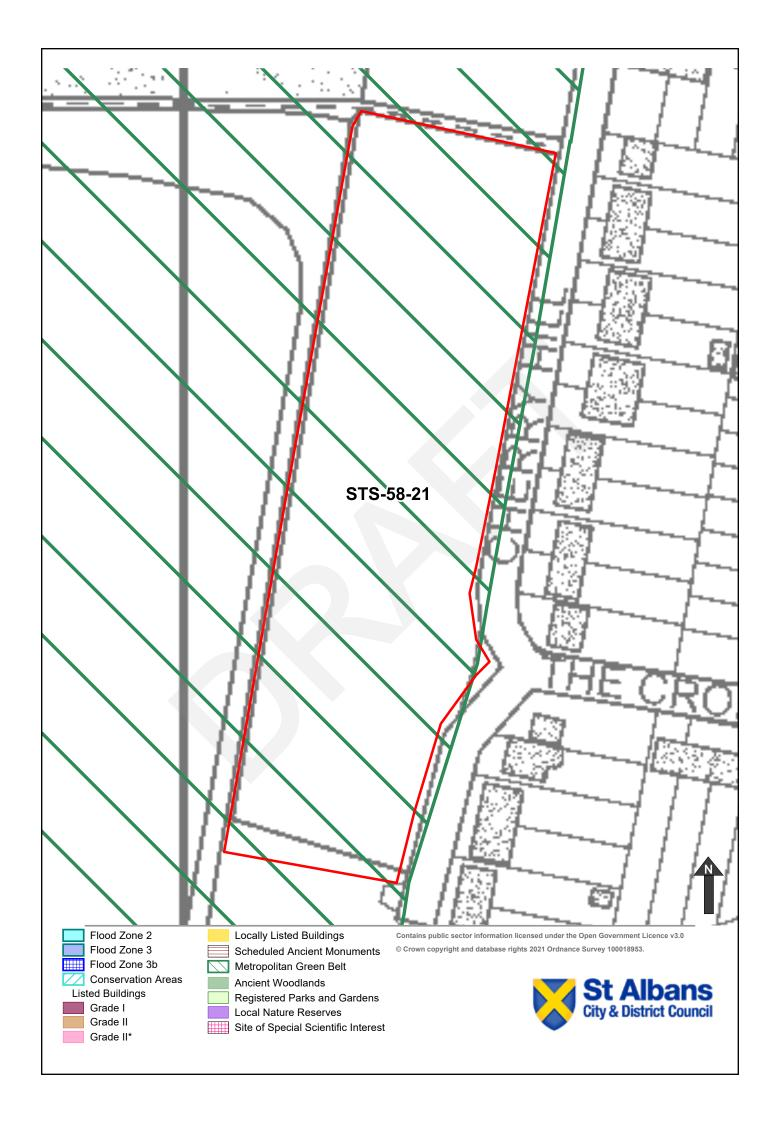
Potential Employment - Land Area (in hectares): N/A

Potential Other Uses - Land Area (in hectares): N/A

Achievability Conclusions:

Yes, at this moment in time there are no known abnormal costs that will affect its viability, such as land contamination. The site is considered to be potentially achievable.

Overall Conclusions



Site Reference: STS-59-21	Site Address: Hanstead Park, Smug Oak Lane
one reference. 010-00-21	Olic Address. Hanstead Fark, Smag Sak Lane
Parish: St Stephen	Site area (hectares): 2.13
Existing use: Open Space	
Character of site and surroundings:	Open fields or other rural aspects to the west and south
=	opment of previously approved housing development to
the north east.	
Relevant Planning History	
	for the redevelopment of the site to provide up to 129
	furbishment and extension to provide a single dwelling
and refurbishment and extension of Hans 30/06/2016	sted House to provide 8 dwellings; Appeal allowed
00/00/2010	

Absolute Constraints				
Ancient Woodland(s)*	No	Registered Parks & Garden(s)*	No	
Air Quality Management Area(s)*	No	Ancient Scheduled Monument(s)*	No	
Flood Zone 3B*	No	Site of Special Scientific Interest*	No	
Local Nature Reserves	No			
	Non-Absolut	e Constraints		
Listed Building(s)*	No	Flood Zone 2*	No	
Locally Listed Building(s)*	No	Flood Zone 3*	No	
Conservation Area*	No	Source Protection Inner Zone (SPZ1)	Yes	
Archeological Sites Subject to Recording Conditions	Yes	Source Protection Outer Zone (SPZ2)	Yes	
Archaeological Sites for Local Preservation	No	Source Protection Total Catchment Zone (SPZ3)	Yes	
Metropolitan Green Belt*	Yes	Existing Section 41 NERC Habitat Act 2006 (Cat 1)	No	
Tree Preservation Order(s)	Yes	Existing habitat not currently qualifying under S41 of the NERC Habitat Act 2006 (Cat 2)	No	
Public Open Space(s)	No	High priority for habitat creation (Cat 3A)	Yes	
Local Wildlife Sites	No	Medium priority for habitat creation (Cat 3B)	No	
Landscape Character Area(s)	Yes	Lower priority for habitat creation (Cat 3C)	No	
Minerals Safeguarding Area(s) - Brick	No	Regionally Important Geological and Geomorphological Sites	No	
Minerals Safeguarding Area(s) - Sand and Gravel	Yes			

Constraints shown on constraints map

At this initial stage, the site is considered to be potentially suitable subject to absolute and non-absolute constraints being reasonably mitigated. Evidence base work, including a Green Belt Review, is underway and may change the site suitability in the future.

Availability

Landowner: Private

Site Promoter: Woolf Bond Planning (Thomas Rumble)

Availability Conclusions:

Yes, the site has outline planning consent and is being developed.

Achievability

Proposed Use: Housing

Estimated Delivery Timescale (housing): N/A

Potential Number Of Homes: N/A

Potential Employment - Land Area (in hectares): N/A

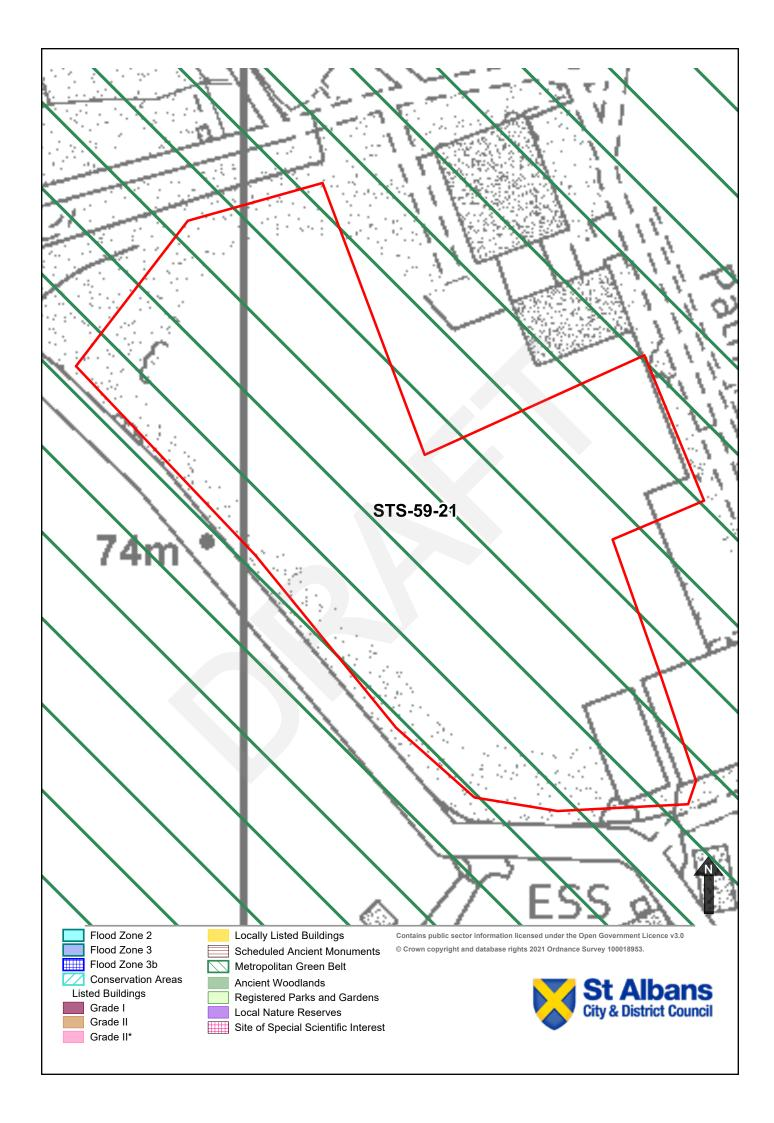
Potential Other Uses - Land Area (in hectares): N/A

Achievability Conclusions:

Yes, the site has planning consent.

Overall Conclusions

The site is not being progressed as an existing permission currently being implemented.



Site Reference: STS-60-21	Site Address: Land at Noke Side, West of
	Chiswell Green
Parish: St Stephen	Site area (hectares): 1.06
Existing use: Grazing	
Character of site and surroundings: T	The site is flanked by Miriam Lane to the west, residential
	st, with open fields to the north and south.
Relevant Planning History	
No Relevant Planning History.	

Absolute Constraints				
Ancient Woodland(s)*	No	Registered Parks & Garden(s)*	No	
Air Quality Management Area(s)*	No	Ancient Scheduled Monument(s)*	No	
Flood Zone 3B*	No	Site of Special Scientific Interest*	No	
Local Nature Reserves	No			
	Non-Absolut	e Constraints		
Listed Building(s)*	No	Flood Zone 2*	No	
Locally Listed Building(s)*	No	Flood Zone 3*	No	
Conservation Area*	No	Source Protection Inner Zone (SPZ1)	No	
Archeological Sites Subject to Recording Conditions	No	Source Protection Outer Zone (SPZ2)	Yes	
Archaeological Sites for Local Preservation	No	Source Protection Total Catchment Zone (SPZ3)	Yes	
Metropolitan Green Belt*	Yes	Existing Section 41 NERC Habitat Act 2006 (Cat 1)	No	
Tree Preservation Order(s)	Yes	Existing habitat not currently qualifying under S41 of the NERC Habitat Act 2006 (Cat 2)	No	
Public Open Space(s)	No	High priority for habitat creation (Cat 3A)	No	
Local Wildlife Sites	No	Medium priority for habitat creation (Cat 3B)	Yes	
Landscape Character Area(s)	Yes	Lower priority for habitat creation (Cat 3C)	No	
Minerals Safeguarding Area(s) - Brick	No	Regionally Important Geological and Geomorphological Sites	No	
Minerals Safeguarding Area(s) - Sand and Gravel	Yes			

^{*} Constraints shown on constraints map

At this initial stage, the site is considered to be potentially suitable subject to absolute and non-absolute constraints being reasonably mitigated. Evidence base work, including a Green Belt Review, is underway and may change the site suitability in the future.

<u>Availability</u>

Landowner: Private

Site Promoter: DLA Town Planning (Simon Andrews)

Availability Conclusions:

Yes. The site has been put forward through the 'call for sites' process, indicating it is available. Currently no known legal or land ownership issues are associated with the site preventing development from coming forward.

Achievability

Proposed Use: Housing

Estimated Delivery Timescale (housing): 1-5 years. (Delivery is subject to the site promoter providing evidence that the site will come forward in the first five years of the Local Plan. This evidence will need to respond to the definition of deliverable and evidence required to prove deliverability as set out in the NPPF and PPG).

Potential Number Of Homes: 40

Potential Employment - Land Area (in hectares): N/A

Potential Other Uses - Land Area (in hectares): N/A

Achievability Conclusions:

Yes, at this moment in time there are no known abnormal costs that will affect its viability, such as land contamination. The site is considered to be potentially achievable.

Overall Conclusions



Site Reference: STS-61-21	Site Address: Harper Lane Industrial Site and
	Racing Stables, Harper Lane
Parish: St Stephen	Site area (hectares): 0.54
Existing use: Employment	
Character of site and surroundings: T south and south west, with woodland to	The site is adjacent to fields of Equestrian Use to the the north east and south east.
Relevant Planning History	
No Relevant Planning History.	

Absolute Constraints			
Ancient Woodland(s)*	Yes	Registered Parks & Garden(s)*	No
Air Quality Management Area(s)*	No	Ancient Scheduled Monument(s)*	No
Flood Zone 3B*	No	Site of Special Scientific Interest*	No
Local Nature Reserves	No		
	Non-Absolut	e Constraints	
Listed Building(s)*	No	Flood Zone 2*	No
Locally Listed Building(s)*	No	Flood Zone 3*	No
Conservation Area*	No	Source Protection Inner Zone (SPZ1)	No
Archeological Sites Subject to Recording Conditions	No	Source Protection Outer Zone (SPZ2)	No
Archaeological Sites for Local Preservation	No	Source Protection Total Catchment Zone (SPZ3)	Yes
Metropolitan Green Belt*	Yes	Existing Section 41 NERC Habitat Act 2006 (Cat 1)	Yes
Tree Preservation Order(s)	No	Existing habitat not currently qualifying under S41 of the NERC Habitat Act 2006 (Cat 2)	Yes
Public Open Space(s)	No	High priority for habitat creation (Cat 3A)	Yes
Local Wildlife Sites	Yes	Medium priority for habitat creation (Cat 3B)	No
Landscape Character Area(s)	Yes	Lower priority for habitat creation (Cat 3C)	No
Minerals Safeguarding Area(s) - Brick	No	Regionally Important Geological and Geomorphological Sites	No
Minerals Safeguarding Area(s) - Sand and Gravel	Yes		

Constraints shown on constraints map

At this initial stage, the site is considered to be potentially suitable subject to absolute and non-absolute constraints being reasonably mitigated. Evidence base work, including a Green Belt Review, is underway and may change the site suitability in the future.

Availability

Landowner: Private

Site Promoter: Bidwells (Derek Bromley)

Availability Conclusions:

Yes. The site has been put forward through the 'call for sites' process, indicating it is available. Currently no known legal or land ownership issues are associated with the site preventing development from coming forward.

Achievability

Proposed Use: Housing

Estimated Delivery Timescale (housing): 1-5 years. (Delivery is subject to the site promoter providing evidence that the site will come forward in the first five years of the Local Plan. This evidence will need to respond to the definition of deliverable and evidence required to prove deliverability as set out in the NPPF and PPG).

Potential Number Of Homes: 20

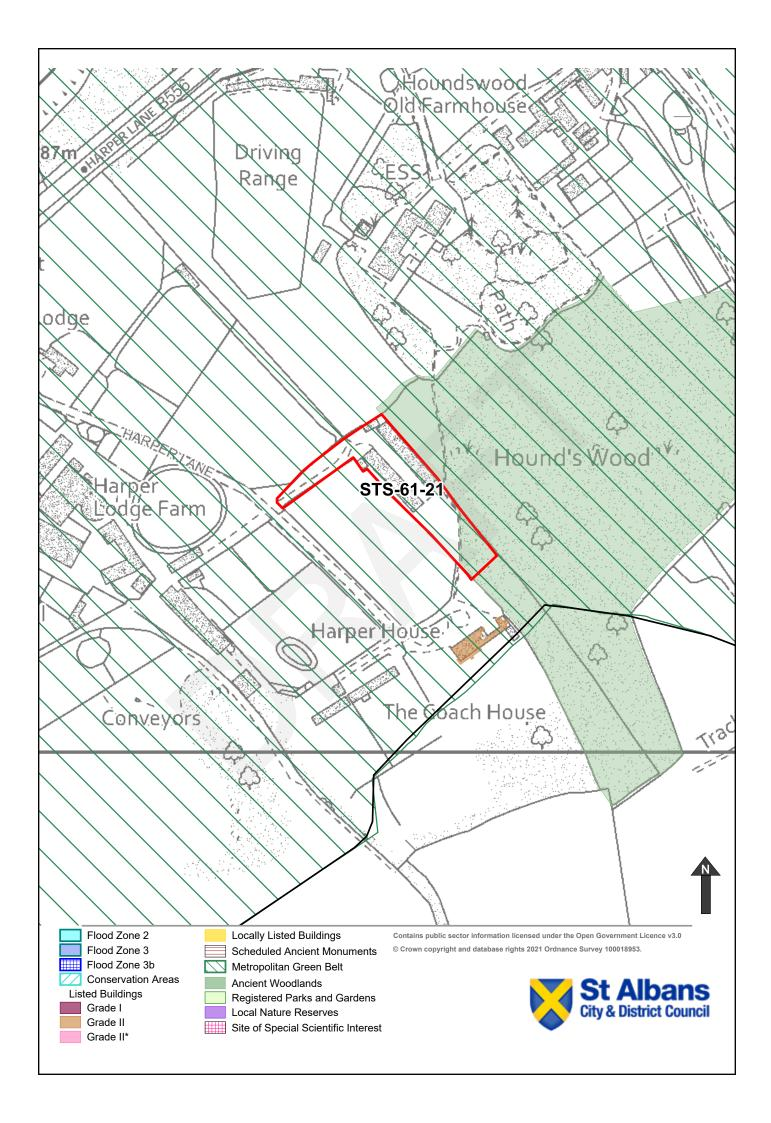
Potential Employment - Land Area (in hectares): N/A

Potential Other Uses - Land Area (in hectares): N/A

Achievability Conclusions:

Yes, at this moment in time there are no known abnormal costs that will affect its viability, such as land contamination. The site is considered to be potentially achievable.

Overall Conclusions



Site Reference: STS-62-21	Site Address: Parcels A and B, HSBC Training Centre, Smug Oak Lane (Parcel A)
Parish: St Stephen	Site area (hectares): 9.15
Existing use: Vacant	I
	The site is located to the south of Smug Oak Lane, to ountryside is located beyond, with the M25 to the north. ry, with open fields to the east.
Relevant Planning History	
	essment Screening Opinion – Residential Development in buildings; Approved (Environmental Statement Not

	Absolute (Constraints	
Ancient Woodland(s)*	No	Registered Parks & Garden(s)*	No
Air Quality Management Area(s)*	No	Ancient Scheduled Monument(s)*	No
Flood Zone 3B*	No	Site of Special Scientific Interest*	No
Local Nature Reserves	No		
	Non-Absolut	e Constraints	
Listed Building(s)*	No	Flood Zone 2*	No
Locally Listed Building(s)*	No	Flood Zone 3*	No
Conservation Area*	No	Source Protection Inner Zone (SPZ1)	Yes
Archeological Sites Subject to Recording Conditions	No	Source Protection Outer Zone (SPZ2)	Yes
Archaeological Sites for Local Preservation	No	Source Protection Total Catchment Zone (SPZ3)	Yes
Metropolitan Green Belt*	Yes	Existing Section 41 NERC Habitat Act 2006 (Cat 1)	Yes
Tree Preservation Order(s)	No	Existing habitat not currently qualifying under S41 of the NERC Habitat Act 2006 (Cat 2)	Yes
Public Open Space(s)	No	High priority for habitat creation (Cat 3A)	Yes
Local Wildlife Sites	No	Medium priority for habitat creation (Cat 3B)	No
Landscape Character Area(s)	Yes	Lower priority for habitat creation (Cat 3C)	No
Minerals Safeguarding Area(s) - Brick	No	Regionally Important Geological and Geomorphological Sites	No
Minerals Safeguarding Area(s) - Sand and Gravel	Yes		

^{*} Constraints shown on constraints map

At this initial stage, the site is considered to be potentially suitable subject to absolute and non-absolute constraints being reasonably mitigated. Evidence base work, including a Green Belt Review, is underway and may change the site suitability in the future.

Availability

Landowner: Private

Site Promoter: PPML Consulting Ltd (Pravin Patel)

Availability Conclusions:

Yes. The site has been put forward through the 'call for sites' process, indicating it is available. Currently no known legal or land ownership issues are associated with the site preventing development from coming forward.

Achievability

Proposed Use: Housing

Estimated Delivery Timescale (housing): 1-10 years

Potential Number Of Homes: 220

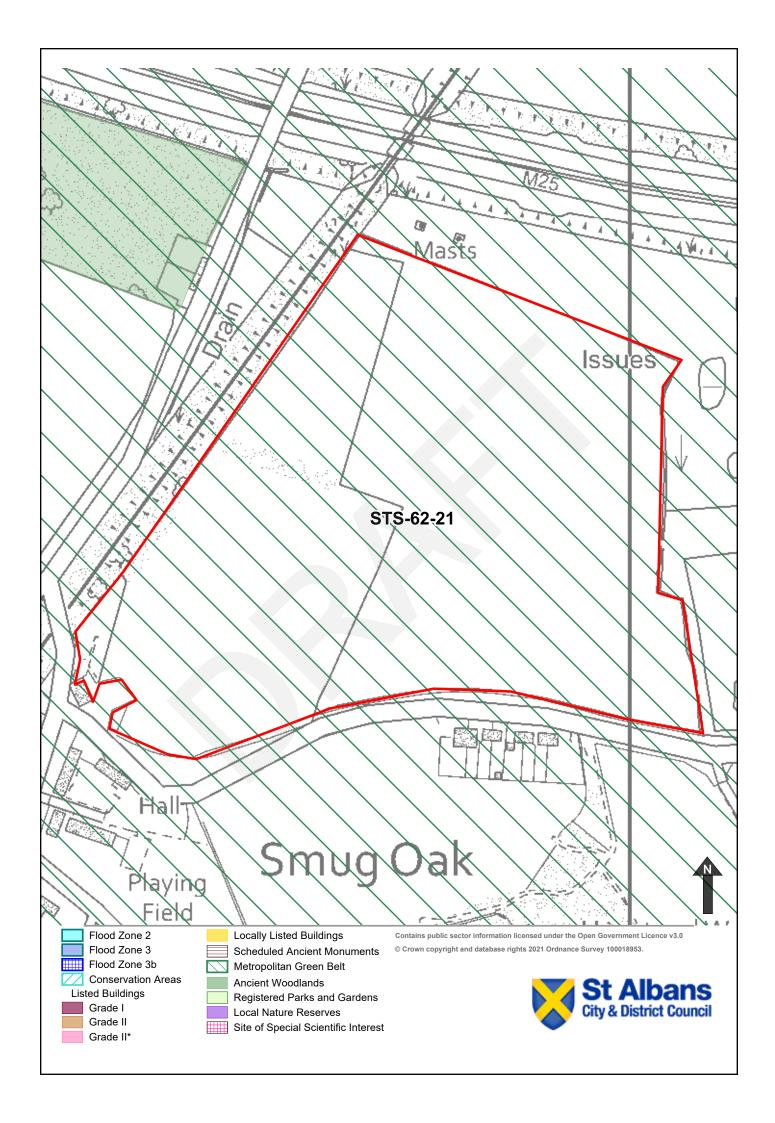
Potential Employment - Land Area (in hectares): N/A

Potential Other Uses - Land Area (in hectares): N/A

Achievability Conclusions:

Yes, at this moment in time there are no known abnormal costs that will affect its viability, such as land contamination. The site is considered to be potentially achievable.

Overall Conclusions



Site Reference: STS-63-18	Site Address: Land at Old Orchard, Park Street
Parish: St Stephen	Site area (hectares): 0.47
•	
Existing use: Vacant / Scrubland	
	The sites is located to the north of Old Orchard, with orth east boundaries. Woodland and open countryside is
Relevant Planning History	
No Relevant Planning History.	

Absolute Constraints			
Ancient Woodland(s)*	No	Registered Parks & Garden(s)*	No
Air Quality Management Area(s)*	No	Ancient Scheduled Monument(s)*	No
Flood Zone 3B*	No	Site of Special Scientific Interest*	No
Local Nature Reserves	No		
	Non-Absolut	e Constraints	
Listed Building(s)*	No	Flood Zone 2*	No
Locally Listed Building(s)*	No	Flood Zone 3*	No
Conservation Area*	No	Source Protection Inner Zone (SPZ1)	No
Archeological Sites Subject to Recording Conditions	No	Source Protection Outer Zone (SPZ2)	Yes
Archaeological Sites for Local Preservation	No	Source Protection Total Catchment Zone (SPZ3)	Yes
Metropolitan Green Belt*	Yes	Existing Section 41 NERC Habitat Act 2006 (Cat 1)	No
Tree Preservation Order(s)	No	Existing habitat not currently qualifying under S41 of the NERC Habitat Act 2006 (Cat 2)	No
Public Open Space(s)	No	High priority for habitat creation (Cat 3A)	Yes
Local Wildlife Sites	No	Medium priority for habitat creation (Cat 3B)	No
Landscape Character Area(s)	Yes	Lower priority for habitat creation (Cat 3C)	No
Minerals Safeguarding Area(s) - Brick	No	Regionally Important Geological and Geomorphological Sites	No
Minerals Safeguarding Area(s) - Sand and Gravel	Yes		

^{*} Constraints shown on constraints map

At this initial stage, the site is considered to be potentially suitable subject to absolute and non-absolute constraints being reasonably mitigated. Evidence base work, including a Green Belt Review, is underway and may change the site suitability in the future.

<u>Availability</u>

Landowner: Private

Site Promoter: DLA Town Planning (Simon Andrews)

Availability Conclusions:

Yes. The site has been put forward through the 'call for sites' process, indicating it is available. Currently no known legal or land ownership issues are associated with the site preventing development from coming forward.

Achievability

Proposed Use: Housing

Estimated Delivery Timescale (housing): 1-5 years. (Delivery is subject to the site promoter providing evidence that the site will come forward in the first five years of the Local Plan. This evidence will need to respond to the definition of deliverable and evidence required to prove deliverability as set out in the NPPF and PPG).

Potential Number Of Homes: 20

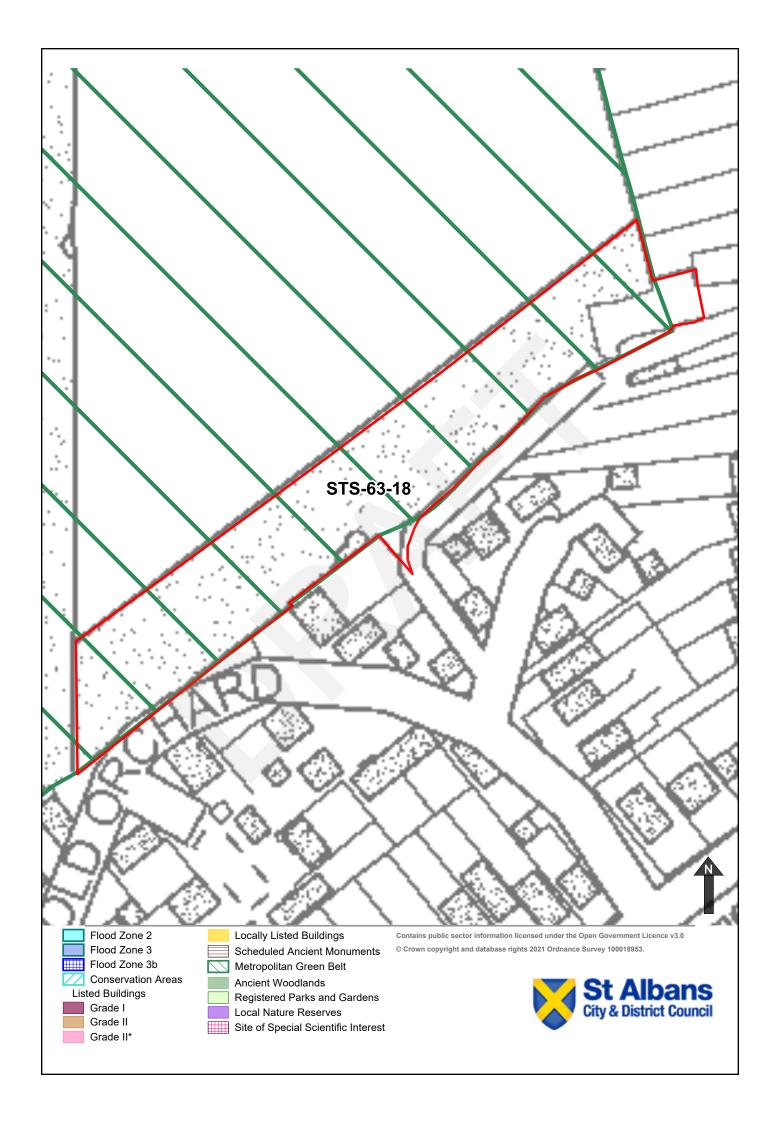
Potential Employment - Land Area (in hectares): N/A

Potential Other Uses - Land Area (in hectares): N/A

Achievability Conclusions:

Yes, at this moment in time there are no known abnormal costs that will affect its viability, such as land contamination. The site is considered to be potentially achievable.

Overall Conclusions



Site Reference: STS-64-21	Site Address: Land West of Watling Street, Park Street
Parish: St Stephen	Site area (hectares): 4.33
Existing use: Agricultural	
areas beyond and partly residential par	Partly Watling Street to the east, with primarily residential rt of Park Street. Former Sewage Works site, which is now and west. Residential area of Park Street to the south.
Relevant Planning History	
No Relevant Planning History.	

Absolute Constraints				
Ancient Woodland(s)*	No	Registered Parks & Garden(s)*	No	
Air Quality Management Area(s)*	No	Ancient Scheduled Monument(s)*	No	
Flood Zone 3B*	No	Site of Special Scientific Interest*	No	
Local Nature Reserves	No			
	Non-Absolut	e Constraints		
Listed Building(s)*	No	Flood Zone 2*	No	
Locally Listed Building(s)*	No	Flood Zone 3*	No	
Conservation Area*	No	Source Protection Inner Zone (SPZ1)	No	
Archeological Sites Subject to Recording Conditions	No	Source Protection Outer Zone (SPZ2)	Yes	
Archaeological Sites for Local Preservation	No	Source Protection Total Catchment Zone (SPZ3)	Yes	
Metropolitan Green Belt*	Yes	Existing Section 41 NERC Habitat Act 2006 (Cat 1)	No	
Tree Preservation Order(s)	No	Existing habitat not currently qualifying under S41 of the NERC Habitat Act 2006 (Cat 2)	No	
Public Open Space(s)	No	High priority for habitat creation (Cat 3A)	Yes	
Local Wildlife Sites	No	Medium priority for habitat creation (Cat 3B)	Yes	
Landscape Character Area(s)	Yes	Lower priority for habitat creation (Cat 3C)	No	
Minerals Safeguarding Area(s) - Brick	No	Regionally Important Geological and Geomorphological Sites	No	
Minerals Safeguarding Area(s) - Sand and Gravel	Yes			

^{*} Constraints shown on constraints map

At this initial stage, the site is considered to be potentially suitable subject to absolute and non-absolute constraints being reasonably mitigated. Evidence base work, including a Green Belt Review, is underway and may change the site suitability in the future.

Availability

Landowner: Private

Site Promoter: M Scott Properties Ltd (Victoria Cutmore)

Availability Conclusions:

Yes. The site has been put forward through the 'call for sites' process, indicating it is available. Currently no known legal or land ownership issues are associated with the site preventing development from coming forward.

Achievability

Proposed Use: Housing

Estimated Delivery Timescale (housing): 1-10 years

Potential Number Of Homes: 105

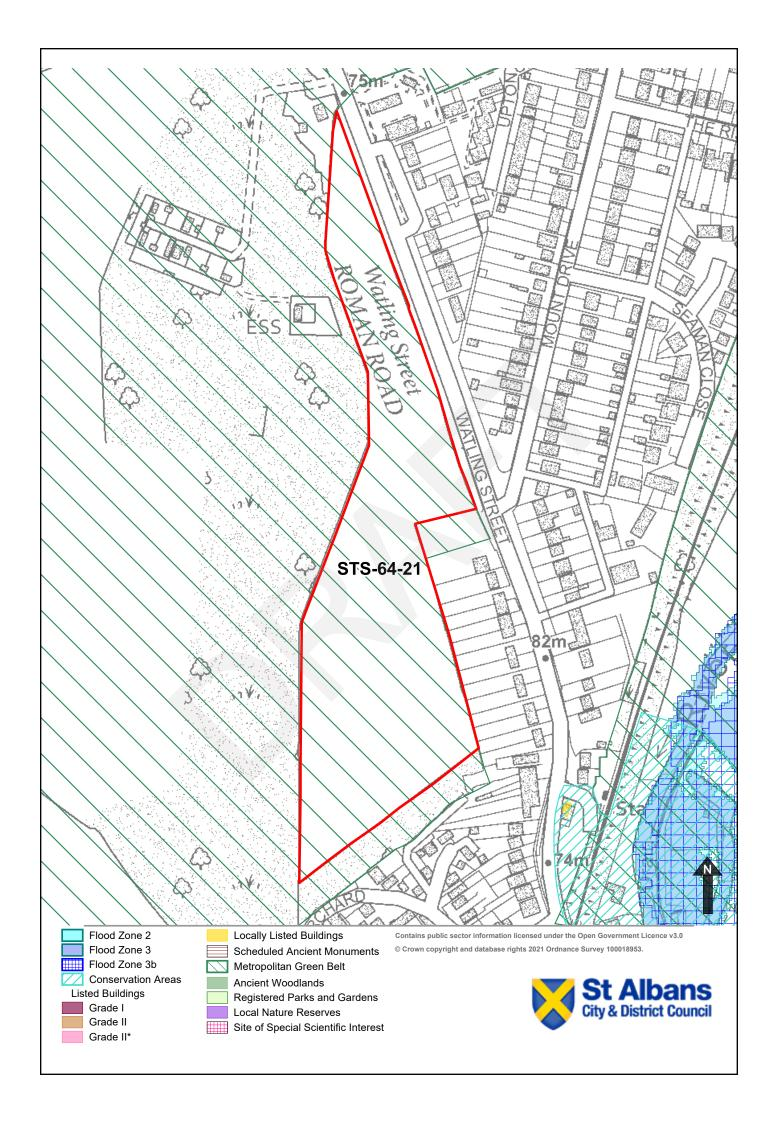
Potential Employment - Land Area (in hectares): N/A

Potential Other Uses - Land Area (in hectares): N/A

Achievability Conclusions:

Yes, at this moment in time there are no known abnormal costs that will affect its viability, such as land contamination. The site is considered to be potentially achievable.

Overall Conclusions



Site Reference: STS-65-21	Site Address: St Stephen Parish Centre, Station
516 No. 61 61 61 61 61 61 61 61 61 61 61 61 61	Road
.	
Parish: St Stephen	Site area (hectares): 0.22
Existing use: Parish Offices / Communit	ty Facilities
	he site is located on a corner plot between Smug
Oak Lane and Station Road. To the north commercial uses, include a pub. To the e	n, west and south there are a mix of dwellings and
commercial uses, include a pub. To the e	ast is open countryside.
Relevant Planning History	
No Relevant Planning History.	

Absolute Constraints			
Ancient Woodland(s)*	No	Registered Parks & Garden(s)*	No
Air Quality Management Area(s)*	No	Ancient Scheduled Monument(s)*	No
Flood Zone 3B*	No	Site of Special Scientific Interest*	No
Local Nature Reserves	No		
	Non-Absolut	e Constraints	
Listed Building(s)*	No	Flood Zone 2*	No
Locally Listed Building(s)*	No	Flood Zone 3*	No
Conservation Area*	No	Source Protection Inner Zone (SPZ1)	Yes
Archeological Sites Subject to Recording Conditions	No	Source Protection Outer Zone (SPZ2)	Yes
Archaeological Sites for Local Preservation	No	Source Protection Total Catchment Zone (SPZ3)	Yes
Metropolitan Green Belt*	Yes	Existing Section 41 NERC Habitat Act 2006 (Cat 1)	No
Tree Preservation Order(s)	No	Existing habitat not currently qualifying under S41 of the NERC Habitat Act 2006 (Cat 2)	No
Public Open Space(s)	No	High priority for habitat creation (Cat 3A)	Yes
Local Wildlife Sites	No	Medium priority for habitat creation (Cat 3B)	No
Landscape Character Area(s)	Yes	Lower priority for habitat creation (Cat 3C)	No
Minerals Safeguarding Area(s) - Brick	No	Regionally Important Geological and Geomorphological Sites	No
Minerals Safeguarding Area(s) - Sand and Gravel	Yes		

Constraints shown on constraints map

At this initial stage, the site is considered to be potentially suitable subject to absolute and non-absolute constraints being reasonably mitigated. Evidence base work, including a Green Belt Review, is underway and may change the site suitability in the future.

Availability

Landowner: Public

Site Promoter: St Stephen Parish Council (David Parry)

Availability Conclusions:

Yes. The site has been put forward by the landowner through the 'call for sites' process, indicating it is available. Currently no known legal or land ownership issues are associated with the site preventing development from coming forward.

Achievability

Proposed Use: Housing, Commercial

Estimated Delivery Timescale (housing): 1-5 years. (Delivery is subject to the site promoter providing evidence that the site will come forward in the first five years of the Local Plan. This evidence will need to respond to the definition of deliverable and evidence required to prove deliverability as set out in the NPPF and PPG).

Potential Number Of Homes: 10

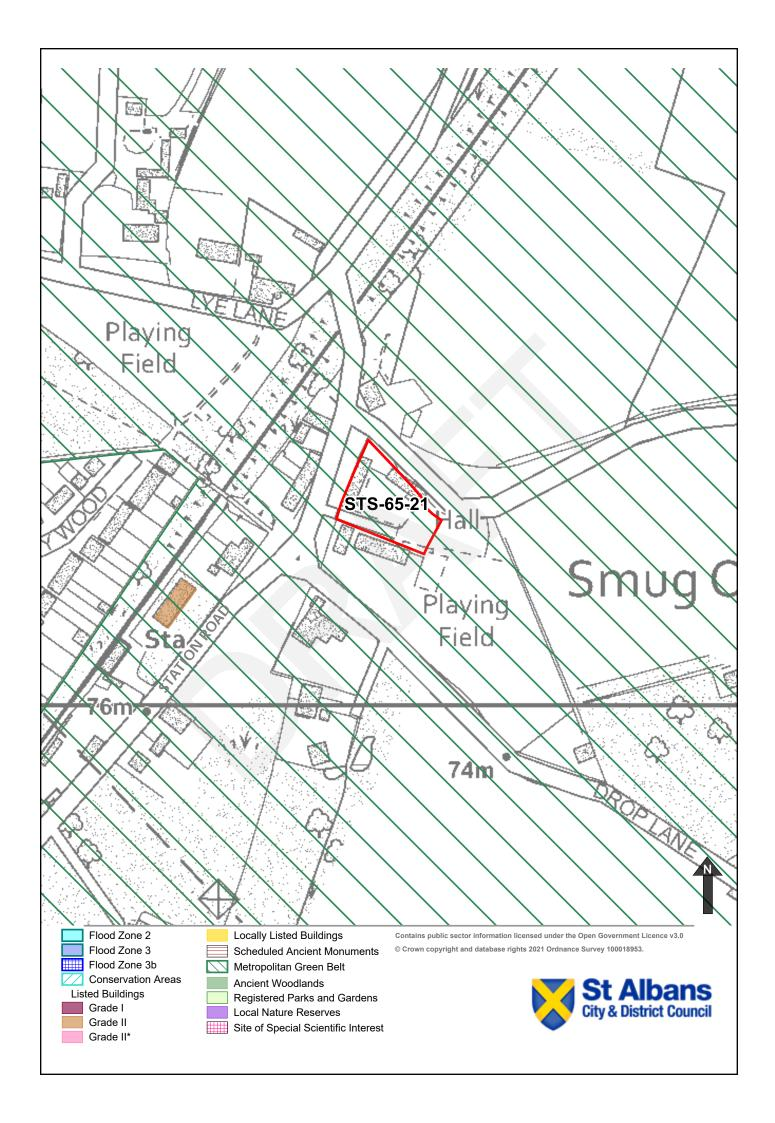
Potential Employment - Land Area (in hectares): N/A

Potential Other Uses - Land Area (in hectares): N/A

Achievability Conclusions:

Yes, at this moment in time there are no known abnormal costs that will affect its viability, such as land contamination. The site is considered to be potentially achievable.

Overall Conclusions



Site Reference: STS-66-18	Site Address: Land north of Tippendell Lane, Park Street (Part of 255)
Parish: St Stephen	Site area (hectares): 11.45
Existing use: Vacant	
primarily residential areas beyond and pa	opendell Lane to the south and south west, with rtly open green space. Open fields and a former pen green space, to the east. Open fields and the A405 north west.
Relevant Planning History	
No Relevant Planning History.	
	>

Absolute Constraints			
Ancient Woodland(s)*	No	Registered Parks & Garden(s)*	No
Air Quality Management Area(s)*	No	Ancient Scheduled Monument(s)*	No
Flood Zone 3B*	No	Site of Special Scientific Interest*	No
Local Nature Reserves	No		
	Non-Absolut	e Constraints	
Listed Building(s)*	No	Flood Zone 2*	No
Locally Listed Building(s)*	No	Flood Zone 3*	No
Conservation Area*	No	Source Protection Inner Zone (SPZ1)	No
Archeological Sites Subject to Recording Conditions	No	Source Protection Outer Zone (SPZ2)	Yes
Archaeological Sites for Local Preservation	No	Source Protection Total Catchment Zone (SPZ3)	Yes
Metropolitan Green Belt*	Yes	Existing Section 41 NERC Habitat Act 2006 (Cat 1)	No
Tree Preservation Order(s)	No	Existing habitat not currently qualifying under S41 of the NERC Habitat Act 2006 (Cat 2)	Yes
Public Open Space(s)	No	High priority for habitat creation (Cat 3A)	Yes
Local Wildlife Sites	No	Medium priority for habitat creation (Cat 3B)	Yes
Landscape Character Area(s)	Yes	Lower priority for habitat creation (Cat 3C)	No
Minerals Safeguarding Area(s) - Brick	No	Regionally Important Geological and Geomorphological Sites	No
Minerals Safeguarding Area(s) - Sand and Gravel	Yes		

Constraints shown on constraints map

At this initial stage, the site is considered to be potentially suitable subject to absolute and non-absolute constraints being reasonably mitigated. Evidence base work, including a Green Belt Review, is underway and may change the site suitability in the future.

<u>Availability</u>

Landowner: Private

Site Promoter: DLA Town Planning (Simon Andrews)

Availability Conclusions:

Yes. The site has been put forward through the 'call for sites' process, indicating it is available. Currently no known legal or land ownership issues are associated with the site preventing development from coming forward.

Achievability

Proposed Use: Housing

Estimated Delivery Timescale (housing): 1-10 years

Potential Number Of Homes: 275

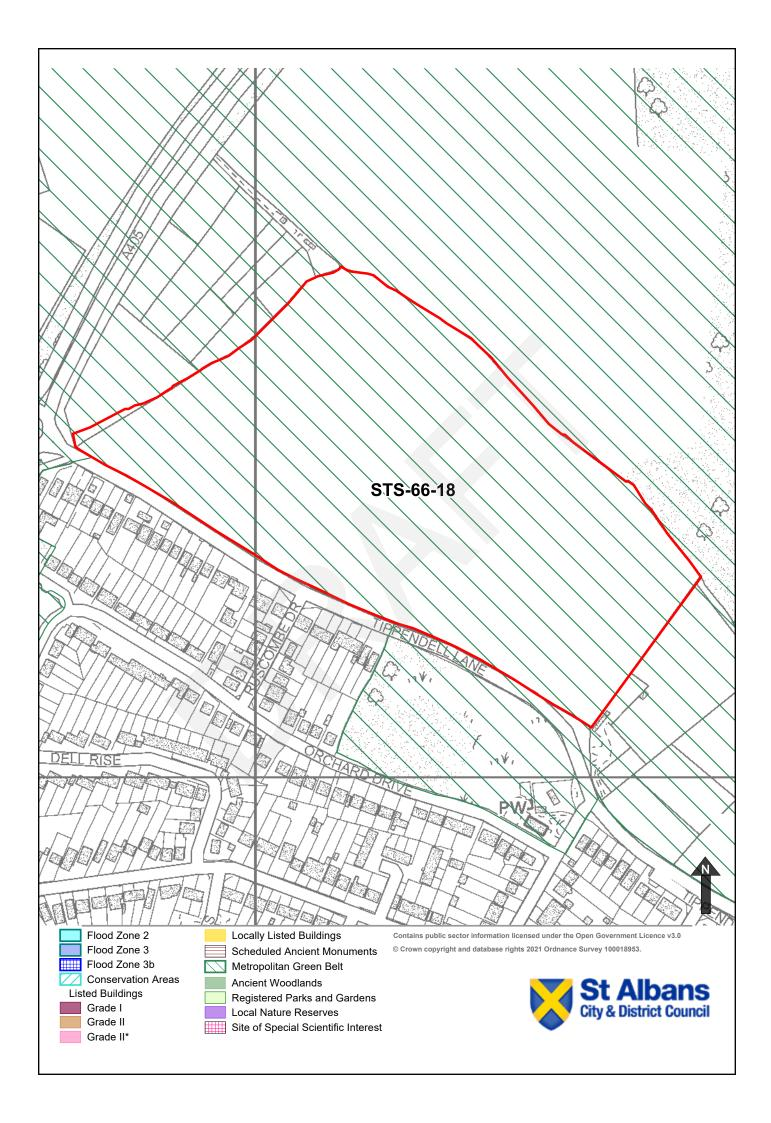
Potential Employment - Land Area (in hectares): N/A

Potential Other Uses - Land Area (in hectares): N/A

Achievability Conclusions:

Yes, at this moment in time there are no known abnormal costs that will affect its viability, such as land contamination. The site is considered to be potentially achievable.

Overall Conclusions



Site Reference: STS-67-21	Site Address: Land at Lye Land Bricket Wood
Davids Of Otaulas	0:4a ave a (lea atavea) - 05 00
Parish: St Stephen	Site area (hectares): 25.80
Existing use: Vacant	
M25, North Orbital Road, and Lye Lane.	he site is located on a corner plot, boundary by the Beyond these open fields are located to the west, Land and a number of residential dwellings to the east and the centre of the site.
Relevant Planning History	
of community forest and residential devel	essment Screening Opinion-Remediation of land, creation opment of circa 15 detached dwellings with associated proved (Environmental Statement not required)

Absolute Constraints				
Ancient Woodland(s)*	No	Registered Parks & Garden(s)*	No	
Air Quality Management Area(s)*	No	Ancient Scheduled Monument(s)*	No	
Flood Zone 3B*	No	Site of Special Scientific Interest*	No	
Local Nature Reserves	No			
	Non-Absolut	e Constraints		
Listed Building(s)*	No	Flood Zone 2*	No	
Locally Listed Building(s)*	No	Flood Zone 3*	No	
Conservation Area*	No	Source Protection Inner Zone (SPZ1)	No	
Archeological Sites Subject to Recording Conditions	No	Source Protection Outer Zone (SPZ2)	Yes	
Archaeological Sites for Local Preservation	No	Source Protection Total Catchment Zone (SPZ3)	Yes	
Metropolitan Green Belt*	Yes	Existing Section 41 NERC Habitat Act 2006 (Cat 1)	No	
Tree Preservation Order(s)	No	Existing habitat not currently qualifying under S41 of the NERC Habitat Act 2006 (Cat 2)	Yes	
Public Open Space(s)	No	High priority for habitat creation (Cat 3A)	Yes	
Local Wildlife Sites	No	Medium priority for habitat creation (Cat 3B)	Yes	
Landscape Character Area(s)	Yes	Lower priority for habitat creation (Cat 3C)	No	
Minerals Safeguarding Area(s) - Brick	No	Regionally Important Geological and Geomorphological Sites	No	
Minerals Safeguarding Area(s) - Sand and Gravel	Yes			

Constraints shown on constraints map

At this initial stage, the site is considered to be potentially suitable subject to absolute and non-absolute constraints being reasonably mitigated. Evidence base work, including a Green Belt Review, is underway and may change the site suitability in the future.

<u>Availability</u>

Landowner: Private

Site Promoter: Iceni Projects (Lorna O'Carroll)

Availability Conclusions:

Yes. The site has been put forward through the 'call for sites' process, indicating it is available. Currently no known legal or land ownership issues are associated with the site preventing development from coming forward.

Achievability

Proposed Use: Housing

Estimated Delivery Timescale (housing): 6-20 years

Potential Number Of Homes: 620

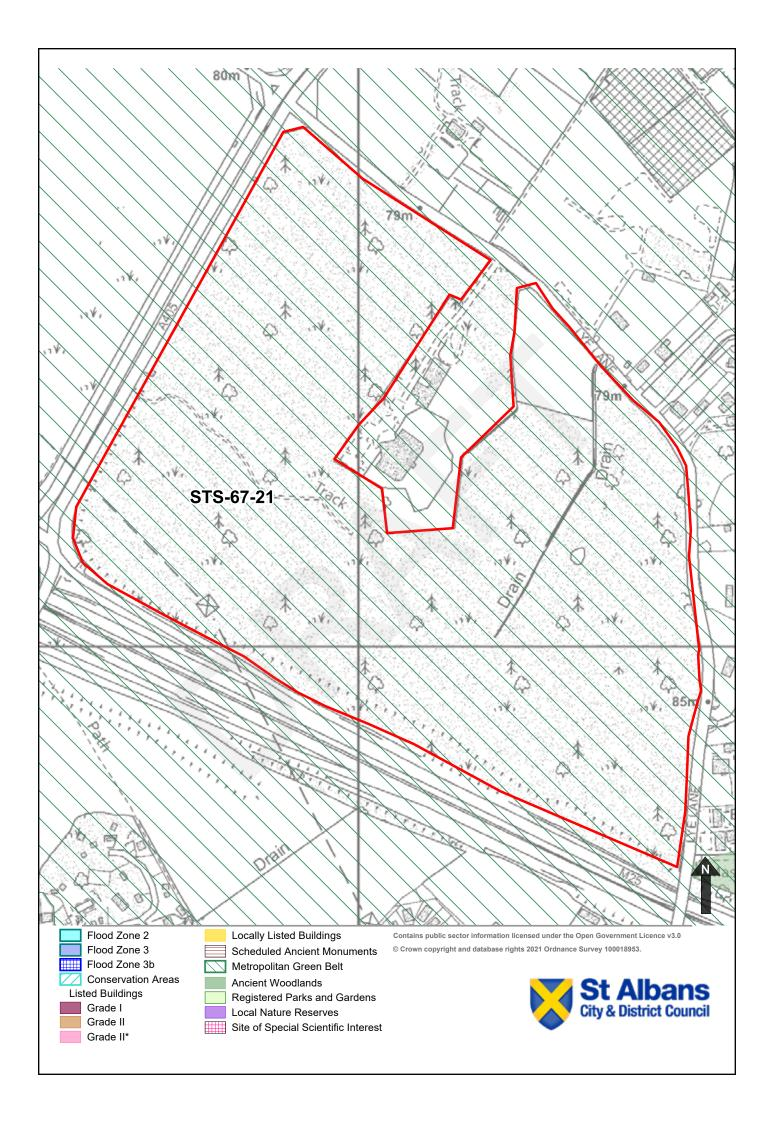
Potential Employment - Land Area (in hectares): N/A

Potential Other Uses - Land Area (in hectares): N/A

Achievability Conclusions:

Yes, at this moment in time there are no known abnormal costs that will affect its viability, such as land contamination. The site is considered to be potentially achievable.

Overall Conclusions



Site Reference: STS-68-18	Site Address: Land at Frogmore Garage
	(Minster Court), Park Street / Frogmore
Parish: St Stephen	Site area (hectares): 0.45
Existing use: Vacant	
	Residential area to the north. Frogmore Road with esidential property and garden, to the south. Wide basin of
Relevant Planning History	
5/2018/1945 Outline planning permission reserved) for Two detached dwellings; <i>A</i>	on, means of access and layout sought, (all other matters Appeal Allowed 26/07/2019
5/1998/1586 Erection of 12 three-bedro Approved 20/10/1998	oom houses, 12 two-bedroom flats, garages and parking;

Absolute Constraints				
Ancient Woodland(s)*	No	Registered Parks & Garden(s)*	No	
Air Quality Management Area(s)*	No	Ancient Scheduled Monument(s)*	No	
Flood Zone 3B*	Yes	Site of Special Scientific Interest*	No	
Local Nature Reserves	No			
	Non-Absolut	e Constraints		
Listed Building(s)*	No	Flood Zone 2*	Yes	
Locally Listed Building(s)*	No	Flood Zone 3*	Yes	
Conservation Area*	Yes	Source Protection Inner Zone (SPZ1)	No	
Archeological Sites Subject to Recording Conditions	No	Source Protection Outer Zone (SPZ2)	Yes	
Archaeological Sites for Local Preservation	No	Source Protection Total Catchment Zone (SPZ3)	Yes	
Metropolitan Green Belt*	Yes	Existing Section 41 NERC Habitat Act 2006 (Cat 1)	No	
Tree Preservation Order(s)	No	Existing habitat not currently qualifying under S41 of the NERC Habitat Act 2006 (Cat 2)	No	
Public Open Space(s)	No	High priority for habitat creation (Cat 3A)	Yes	
Local Wildlife Sites	No	Medium priority for habitat creation (Cat 3B)	No	
Landscape Character Area(s)	Yes	Lower priority for habitat creation (Cat 3C)	No	
Minerals Safeguarding Area(s) - Brick	No	Regionally Important Geological and Geomorphological Sites	No	
Minerals Safeguarding Area(s) - Sand and Gravel	No			

^{*} Constraints shown on constraints map

At this initial stage, the site is considered to be potentially suitable subject to absolute and non-absolute constraints being reasonably mitigated. Evidence base work, including a Green Belt Review, is underway and may change the site suitability in the future.

Availability

Landowner: Private

Site Promoter: DLP Planning Ltd (Lydia Prince)

Availability Conclusions:

Yes. The site has been put forward through the 'call for sites' process, indicating it is available. Currently no known legal or land ownership issues are associated with the site preventing development from coming forward.

Achievability

Proposed Use: Housing

Estimated Delivery Timescale (housing): 1-5 years. (Delivery is subject to the site promoter providing evidence that the site will come forward in the first five years of the Local Plan. This evidence will need to respond to the definition of deliverable and evidence required to prove deliverability as set out in the NPPF and PPG).

Potential Number Of Homes: 15

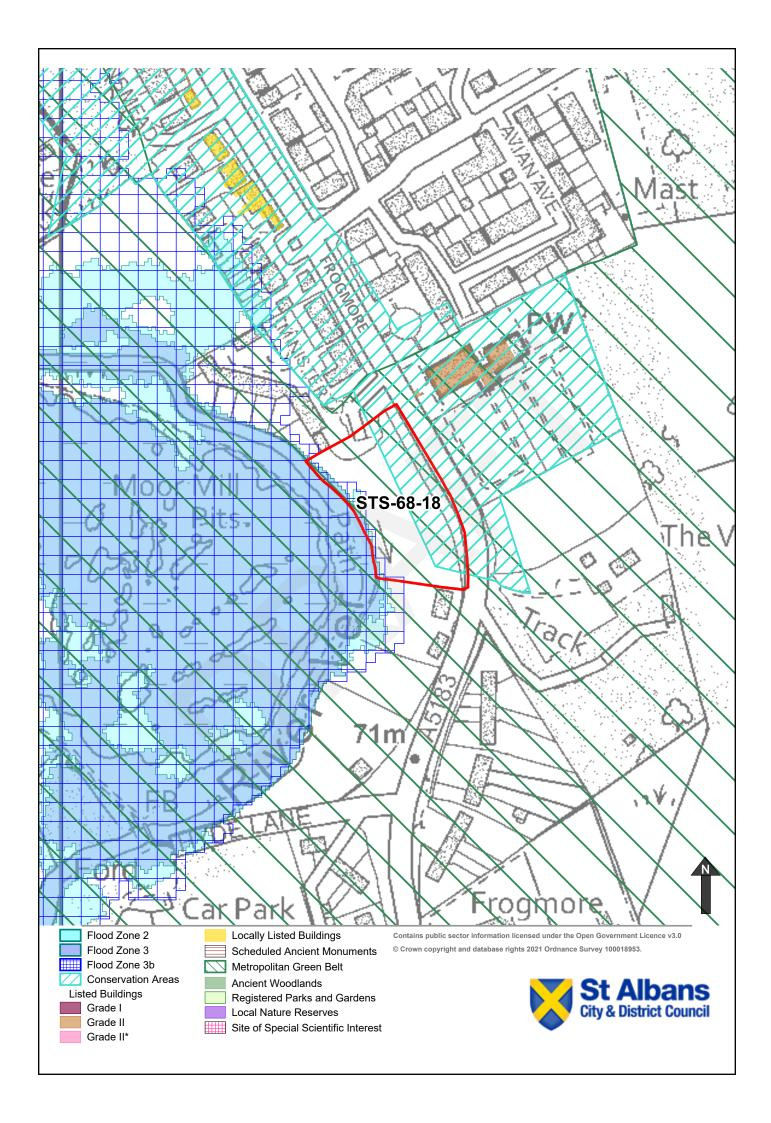
Potential Employment - Land Area (in hectares): N/A

Potential Other Uses - Land Area (in hectares): N/A

Achievability Conclusions:

Yes, at this moment in time there are no known abnormal costs that will affect its viability, such as land contamination. The site is considered to be potentially achievable.

Overall Conclusions



Site Reference: RF-01a-21	Site Address: SRFI: Land in and Around Former Aerodrome Site, North Orbital Road (Parcel 1)
Parish: St Stephen	Site area (hectares): 152.73
Existing use: Vacant	
site, with Napsbury Park and open fields bey	Aidlands Mainline forms the east boundary of the ond. The river Ver and residential areas of Park ite. To the south is M25, with the A414 to the north.
Relevant Planning History	
digging of two trenches which contain the four in compliance with the requirements of planni 06/07/2021 5/2009/0708 Outline planning application for t	ng)- The carrying out of operations comprising the indations to part of the Visitor Information Centre ing permission 5/2009/0708; Certificate Granted the development of Strategic Rail Freight ibution buildings and other related floorspace up to
5/2006/1933 Outline Application for the Erecti	on of 183 dwellings, dated 12/09/05

Absolute Constraints				
Ancient Woodland(s)*	No	Registered Parks & Garden(s)*	No	
Air Quality Management Area(s)*	Yes	Ancient Scheduled Monument(s)*	No	
Flood Zone 3B*	No	Site of Special Scientific Interest*	No	
Local Nature Reserves	No			
	Non-Absolut	e Constraints		
Listed Building(s)*	Yes	Flood Zone 2*	No	
Locally Listed Building(s)*	No	Flood Zone 3*	No	
Conservation Area*	Yes	Source Protection Inner Zone (SPZ1)	Yes	
Archeological Sites Subject to Recording Conditions	No	Source Protection Outer Zone (SPZ2)	Yes	
Archaeological Sites for Local Preservation	No	Source Protection Total Catchment Zone (SPZ3)	Yes	
Metropolitan Green Belt*	Yes	Existing Section 41 NERC Habitat Act 2006 (Cat 1)	Yes	
Tree Preservation Order(s)	Yes	Existing habitat not currently qualifying under S41 of the NERC Habitat Act 2006 (Cat 2)	Yes	
Public Open Space(s)	No	High priority for habitat creation (Cat 3A)	Yes	
Local Wildlife Sites	Yes	Medium priority for habitat creation (Cat 3B)	Yes	
Landscape Character Area(s)	Yes	Lower priority for habitat creation (Cat 3C)	No	
Minerals Safeguarding Area(s) - Brick	No	Regionally Important Geological and Geomorphological Sites	No	
Minerals Safeguarding Area(s) - Sand and Gravel	Yes			

^{*} Constraints shown on constraints map

At this initial stage, the site is considered to be potentially suitable subject to absolute and non-absolute constraints being reasonably mitigated. Evidence base work, including a Green Belt Review, is underway and may change the site suitability in the future.

Availability

Landowner: Public / Private

Site Promoter: Helioslough, RPS (Chelsea Johnston)

Availability Conclusions:

To deliver permission 5/2009/0708 all three land owners would need to make the land available.

Achievability

Proposed Use: Employment: SRFI; Other Uses: Visitor Information Centre, Managed Grassland

Estimated Delivery Timescale (housing): 6-25+ years

Potential Number Of Homes: N/A

Potential Employment - Land Area (in hectares): 33.17

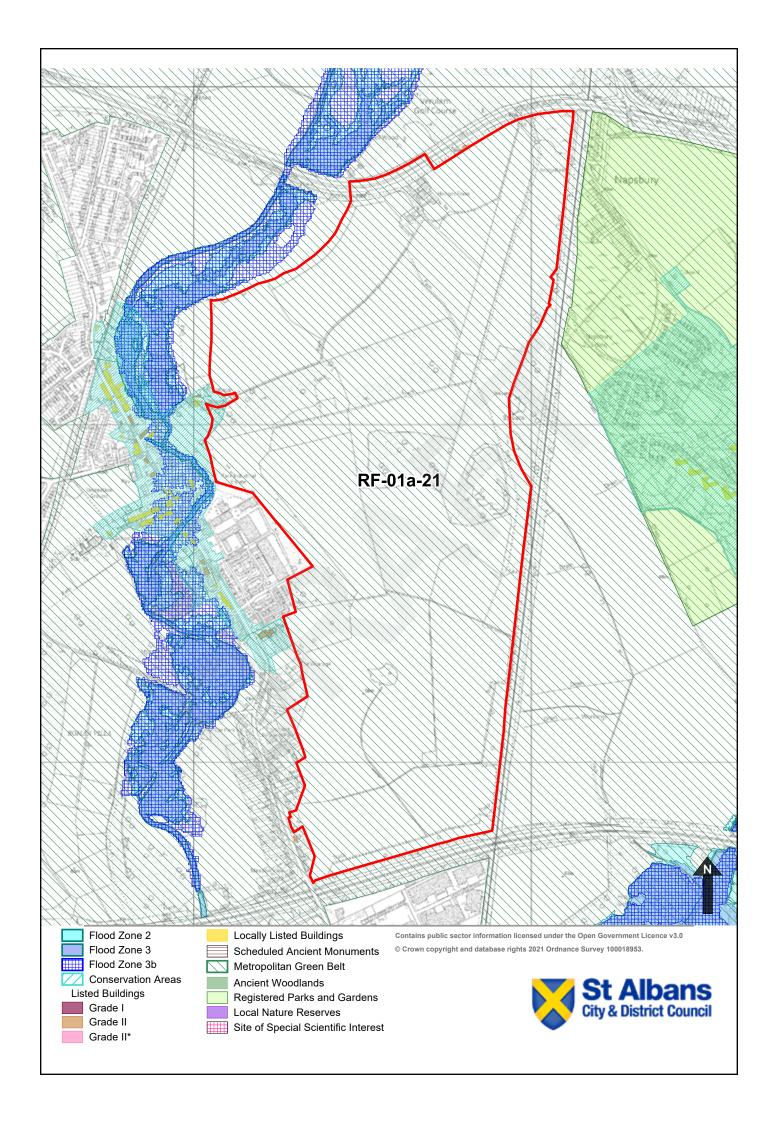
Potential Other Uses - Land Area (in hectares): 119.56

Achievability Conclusions:

Yes. Planning permission granted for proposed use.

Overall Conclusions

The site is considered be potentially suitable and achievable subject to further assessment as part of the site selection process. To deliver permission 5/2009/0708 all three land owners would been to make the land available.



Site Reference: RF-01d-21	Site Address: SRFI: Land in and Around Former Aerodrome Site, North Orbital Road (Parcel 7)
Parish: St Stephen	Site area (hectares): 27.09
Existing use: Scrubland / Agricultural	
_	The M25 is to the south of the site. The river Colne forms n fields beyond, with open fields and the All Saints School
Relevant Planning History	
digging of two trenches which contain th	Existing)- The carrying out of operations comprising the he foundations to part of the Visitor Information Centre planning permission 5/2009/0708; Certificate Granted
	on for the development of Strategic Rail Freight a, distribution buildings and other related floorspace up to

Absolute Constraints			
Ancient Woodland(s)*	No	Registered Parks & Garden(s)*	No
Air Quality Management Area(s)*	No	Ancient Scheduled Monument(s)*	No
Flood Zone 3B*	Yes	Site of Special Scientific Interest*	No
Local Nature Reserves	No		
	Non-Absolut	e Constraints	
Listed Building(s)*	No	Flood Zone 2*	Yes
Locally Listed Building(s)*	No	Flood Zone 3*	Yes
Conservation Area*	No	Source Protection Inner Zone (SPZ1)	No
Archeological Sites Subject to Recording Conditions	Yes	Source Protection Outer Zone (SPZ2)	Yes
Archaeological Sites for Local Preservation	No	Source Protection Total Catchment Zone (SPZ3)	Yes
Metropolitan Green Belt*	Yes	Existing Section 41 NERC Habitat Act 2006 (Cat 1)	Yes
Tree Preservation Order(s)	No	Existing habitat not currently qualifying under S41 of the NERC Habitat Act 2006 (Cat 2)	Yes
Public Open Space(s)	No	High priority for habitat creation (Cat 3A)	Yes
Local Wildlife Sites	No	Medium priority for habitat creation (Cat 3B)	Yes
Landscape Character Area(s)	Yes	Lower priority for habitat creation (Cat 3C)	No
Minerals Safeguarding Area(s) - Brick	No	Regionally Important Geological and Geomorphological Sites	No
Minerals Safeguarding Area(s) - Sand and Gravel	Yes		

^{*} Constraints shown on constraints map

At this initial stage, the site is considered to be potentially suitable subject to absolute and non-absolute constraints being reasonably mitigated. Evidence base work, including a Green Belt Review, is underway and may change the site suitability in the future.

Availability

Landowner: Public / Private

Site Promoter: Helioslough, RPS (Chelsea Johnston)

Availability Conclusions:

Uncertain at this point in time as landowner has put it forward for alternative use.

Achievability

Proposed Use: Other Uses: Wildlife Habitat Enhancement, Managed Grassland

Estimated Delivery Timescale (housing): 6-20 years

Potential Number Of Homes: N/A

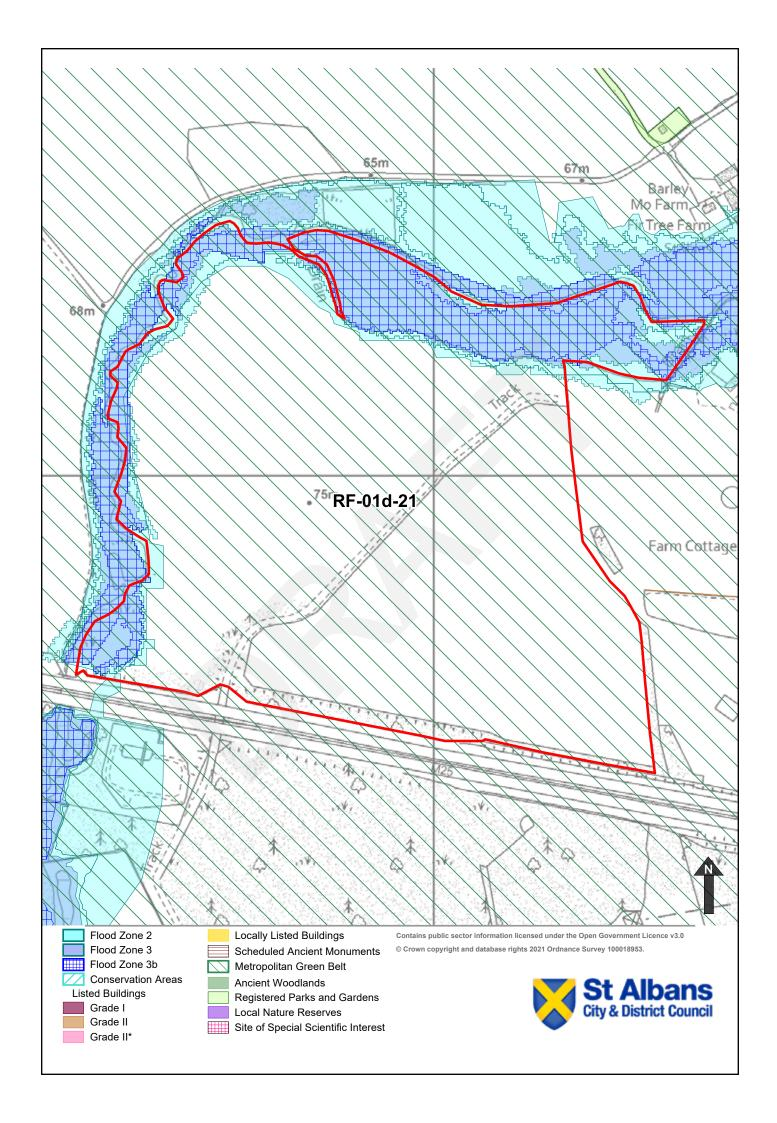
Potential Employment - Land Area (in hectares): N/A

Potential Other Uses - Land Area (in hectares): 27.09

Achievability Conclusions:

Yes. Planning permission granted for proposed use.

Overall Conclusions



Site Reference: RF-01e-21	Site Address: SRFI: Land in and Around Former Aerodrome Site, North Orbital Road (Parcel 6)
	Theredicine cite, North Cibital Noad (Farcer 6)
Parish: St Stephen	Site area (hectares): 5.43
Existing use: Scrubland / Agricultural	
Character of alternal array and invest.	The site is probably accompanied by an on fields in all
_	The site is mostly surrounded by open fields in all I, commercial and agricultural buildings throughout.
Relevant Planning History	
digging of two trenches which contain the	xisting)- The carrying out of operations comprising the foundations to part of the Visitor Information Centre anning permission 5/2009/0708; Certificate Granted
	for the development of Strategic Rail Freight distribution buildings and other related floorspace up to

Absolute Constraints			
Ancient Woodland(s)*	No	Registered Parks & Garden(s)*	No
Air Quality Management Area(s)*	No	Ancient Scheduled Monument(s)*	No
Flood Zone 3B*	No	Site of Special Scientific Interest*	No
Local Nature Reserves	No		
	Non-Absolut	e Constraints	
Listed Building(s)*	No	Flood Zone 2*	No
Locally Listed Building(s)*	No	Flood Zone 3*	No
Conservation Area*	No	Source Protection Inner Zone (SPZ1)	Yes
Archeological Sites Subject to Recording Conditions	Yes	Source Protection Outer Zone (SPZ2)	Yes
Archaeological Sites for Local Preservation	No	Source Protection Total Catchment Zone (SPZ3)	Yes
Metropolitan Green Belt*	Yes	Existing Section 41 NERC Habitat Act 2006 (Cat 1)	Yes
Tree Preservation Order(s)	Yes	Existing habitat not currently qualifying under S41 of the NERC Habitat Act 2006 (Cat 2)	No
Public Open Space(s)	No	High priority for habitat creation (Cat 3A)	Yes
Local Wildlife Sites	No	Medium priority for habitat creation (Cat 3B)	No
Landscape Character Area(s)	Yes	Lower priority for habitat creation (Cat 3C)	No
Minerals Safeguarding Area(s) - Brick	No	Regionally Important Geological and Geomorphological Sites	No
Minerals Safeguarding Area(s) - Sand and Gravel	Yes		

^{*} Constraints shown on constraints map

At this initial stage, the site is considered to be potentially suitable subject to absolute and non-absolute constraints being reasonably mitigated. Evidence base work, including a Green Belt Review, is underway and may change the site suitability in the future.

Availability

Landowner: Public / Private

Site Promoter: Helioslough, RPS (Chelsea Johnston)

Availability Conclusions:

Uncertain at this point in time as landowner has put it forward for alternative use.

Achievability

Proposed Use: Other Uses: Wildlife Habitat Enhancement, Managed Grassland

Estimated Delivery Timescale (housing): 1-15 years

Potential Number Of Homes: N/A

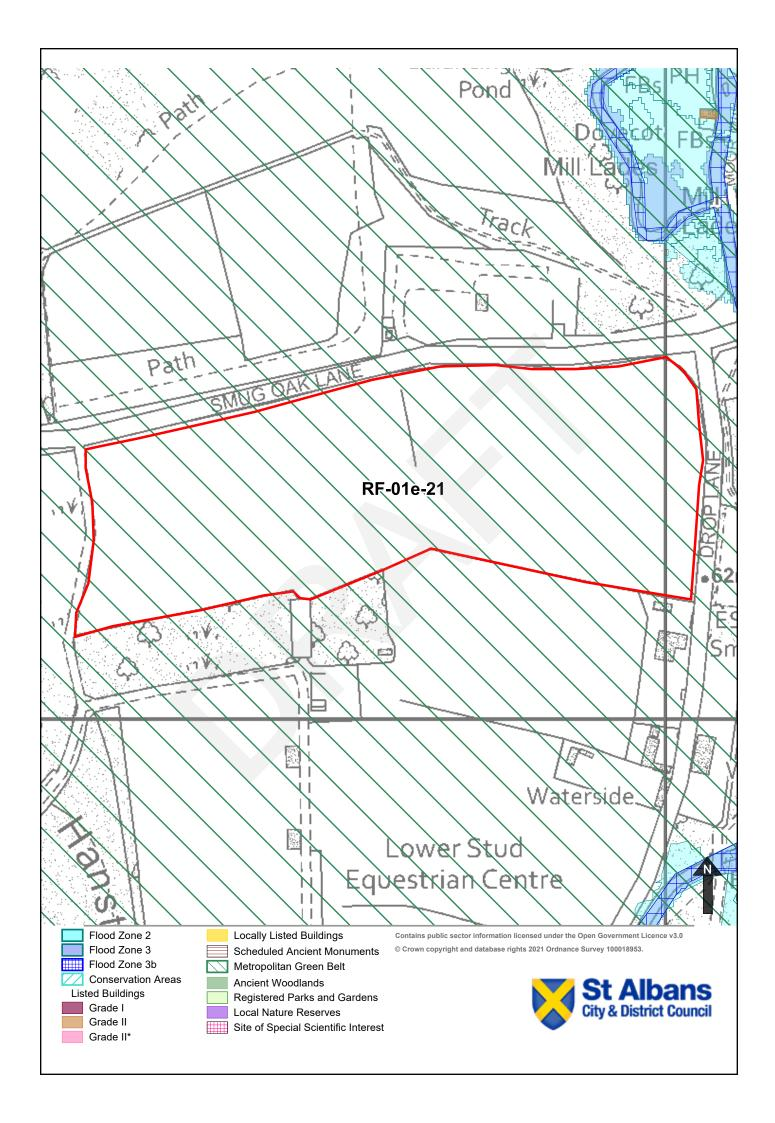
Potential Employment - Land Area (in hectares): N/A

Potential Other Uses - Land Area (in hectares): 5.43

Achievability Conclusions:

Yes. Planning permission granted for proposed use.

Overall Conclusions



Site Reference: RF-01f-21	Site Address: SRFI: Land in and Around Former Aerodrome Site, North Orbital Road (Parcel 6)
Parish: St Stephen	Site area (hectares): 9.38
Existing use: Scrubland / Agricultural	
	he M25 is to the north of the site, to the east is the river ngs. Open fields and a small number of commercial vest.
Relevant Planning History	
digging of two trenches which contain the	kisting)- The carrying out of operations comprising the foundations to part of the Visitor Information Centre anning permission 5/2009/0708; Certificate Granted
	for the development of Strategic Rail Freight distribution buildings and other related floorspace up to

Absolute Constraints			
Ancient Woodland(s)*	No	Registered Parks & Garden(s)*	No
Air Quality Management Area(s)*	No	Ancient Scheduled Monument(s)*	No
Flood Zone 3B*	Yes	Site of Special Scientific Interest*	No
Local Nature Reserves	No		
	Non-Absolut	e Constraints	
Listed Building(s)*	No	Flood Zone 2*	Yes
Locally Listed Building(s)*	No	Flood Zone 3*	Yes
Conservation Area*	No	Source Protection Inner Zone (SPZ1)	Yes
Archeological Sites Subject to Recording Conditions	No	Source Protection Outer Zone (SPZ2)	Yes
Archaeological Sites for Local Preservation	No	Source Protection Total Catchment Zone (SPZ3)	Yes
Metropolitan Green Belt*	Yes	Existing Section 41 NERC Habitat Act 2006 (Cat 1)	Yes
Tree Preservation Order(s)	No	Existing habitat not currently qualifying under S41 of the NERC Habitat Act 2006 (Cat 2)	Yes
Public Open Space(s)	No	High priority for habitat creation (Cat 3A)	Yes
Local Wildlife Sites	Yes	Medium priority for habitat creation (Cat 3B)	No
Landscape Character Area(s)	Yes	Lower priority for habitat creation (Cat 3C)	No
Minerals Safeguarding Area(s) - Brick	No	Regionally Important Geological and Geomorphological Sites	No
Minerals Safeguarding Area(s) - Sand and Gravel	Yes		

Constraints shown on constraints map

At this initial stage, the site is considered to be potentially suitable subject to absolute and non-absolute constraints being reasonably mitigated. Evidence base work, including a Green Belt Review, is underway and may change the site suitability in the future.

Availability

Landowner: Public / Private

Site Promoter: Helioslough, RPS (Chelsea Johnston)

Availability Conclusions:

Uncertain at this point in time as landowner has put it forward for alternative use.

Achievability

Proposed Use: Other Uses: Wildlife Habitat Enhancement, Managed Grassland

Estimated Delivery Timescale (housing): 1-15 years

Potential Number Of Homes: N/A

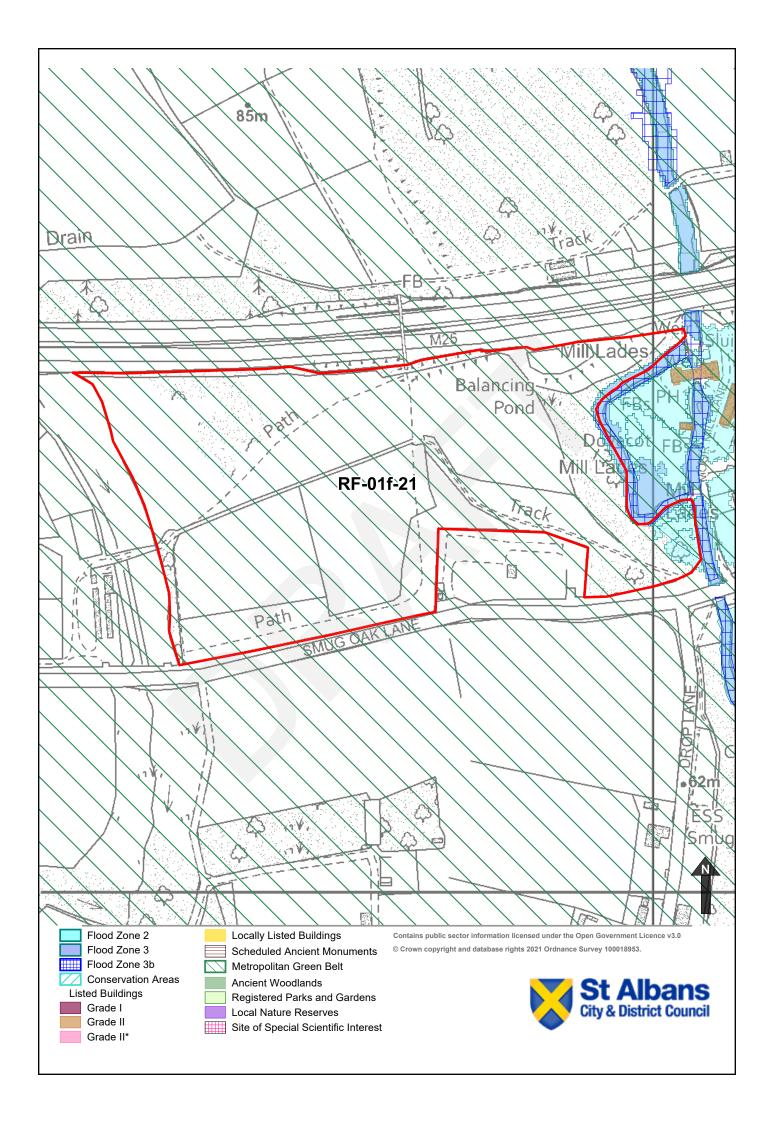
Potential Employment - Land Area (in hectares): N/A

Potential Other Uses - Land Area (in hectares): 9.38

Achievability Conclusions:

Yes. Planning permission granted for proposed use.

Overall Conclusions



Site Reference: RF-01g-21	Site Address: SRFI: Land in and Around Former Aerodrome Site, North Orbital Road (Parcel 5)
Parish: St Stephen	Site area (hectares): 14.87
Existing use: Scrubland / Agricultural	
	The river Ver is to east of the site, with the residential s How Wood, with a school directly to the north. Open
Relevant Planning History	
digging of two trenches which contain the	existing)- The carrying out of operations comprising the e foundations to part of the Visitor Information Centre lanning permission 5/2009/0708; Certificate Granted
	n for the development of Strategic Rail Freight distribution buildings and other related floorspace up to

Absolute Constraints			
Ancient Woodland(s)*	No	Registered Parks & Garden(s)*	No
Air Quality Management Area(s)*	No	Ancient Scheduled Monument(s)*	No
Flood Zone 3B*	Yes	Site of Special Scientific Interest*	No
Local Nature Reserves	No		
	Non-Absolut	e Constraints	
Listed Building(s)*	No	Flood Zone 2*	Yes
Locally Listed Building(s)*	No	Flood Zone 3*	Yes
Conservation Area*	Yes	Source Protection Inner Zone (SPZ1)	No
Archeological Sites Subject to Recording Conditions	No	Source Protection Outer Zone (SPZ2)	Yes
Archaeological Sites for Local Preservation	No	Source Protection Total Catchment Zone (SPZ3)	Yes
Metropolitan Green Belt*	Yes	Existing Section 41 NERC Habitat Act 2006 (Cat 1)	Yes
Tree Preservation Order(s)	No	Existing habitat not currently qualifying under S41 of the NERC Habitat Act 2006 (Cat 2)	Yes
Public Open Space(s)	No	High priority for habitat creation (Cat 3A)	Yes
Local Wildlife Sites	Yes	Medium priority for habitat creation (Cat 3B)	No
Landscape Character Area(s)	Yes	Lower priority for habitat creation (Cat 3C)	No
Minerals Safeguarding Area(s) - Brick	No	Regionally Important Geological and Geomorphological Sites	No
Minerals Safeguarding Area(s) - Sand and Gravel	Yes		

^{*} Constraints shown on constraints map

At this initial stage, the site is considered to be potentially suitable subject to absolute and non-absolute constraints being reasonably mitigated. Evidence base work, including a Green Belt Review, is underway and may change the site suitability in the future.

Availability

Landowner: Public / Private

Site Promoter: Helioslough, RPS (Chelsea Johnston)

Availability Conclusions:

Uncertain at this point in time as landowner has put it forward for alternative use.

Achievability

Proposed Use: Other Uses: Wildlife Habitat Enhancement, Managed Grassland, Recreation

Space

Estimated Delivery Timescale (housing): 1-15 years

Potential Number Of Homes: N/A

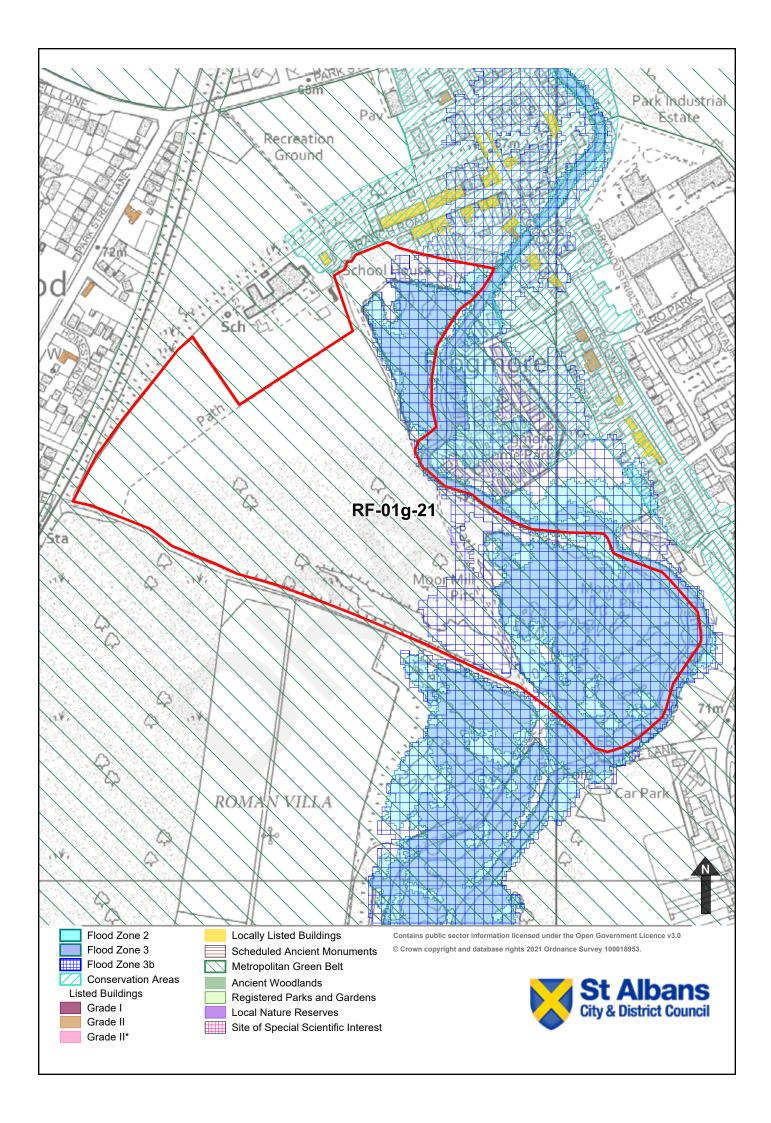
Potential Employment - Land Area (in hectares): N/A

Potential Other Uses - Land Area (in hectares): 14.87

Achievability Conclusions:

Yes. Planning permission granted for proposed use.

Overall Conclusions



Site Reference: RF-01h-21	Site Address: SRFI: Land in and Around Former Aerodrome Site, North Orbital Road (Parcel 5)
Parish: St Stephen	Site area (hectares): 77.20
Existing use: Scrubland / Agricultural	
	he M25 is to the south of the site. To the west is the Frogmore to the east. The river Ver runs through the n field to the north.
Relevant Planning History	
digging of two trenches which contain the	kisting)- The carrying out of operations comprising the foundations to part of the Visitor Information Centre anning permission 5/2009/0708; Certificate Granted
	for the development of Strategic Rail Freight distribution buildings and other related floorspace up to

Absolute Constraints			
Ancient Woodland(s)*	No	Registered Parks & Garden(s)*	No
Air Quality Management Area(s)*	Yes	Ancient Scheduled Monument(s)*	No
Flood Zone 3B*	Yes	Site of Special Scientific Interest*	Yes
Local Nature Reserves	No		
	Non-Absolut	e Constraints	
Listed Building(s)*	No	Flood Zone 2*	Yes
Locally Listed Building(s)*	No	Flood Zone 3*	Yes
Conservation Area*	No	Source Protection Inner Zone (SPZ1)	Yes
Archeological Sites Subject to Recording Conditions	No	Source Protection Outer Zone (SPZ2)	Yes
Archaeological Sites for Local Preservation	No	Source Protection Total Catchment Zone (SPZ3)	Yes
Metropolitan Green Belt*	Yes	Existing Section 41 NERC Habitat Act 2006 (Cat 1)	Yes
Tree Preservation Order(s)	No	Existing habitat not currently qualifying under S41 of the NERC Habitat Act 2006 (Cat 2)	Yes
Public Open Space(s)	No	High priority for habitat creation (Cat 3A)	Yes
Local Wildlife Sites	Yes	Medium priority for habitat creation (Cat 3B)	No
Landscape Character Area(s)	Yes	Lower priority for habitat creation (Cat 3C)	No
Minerals Safeguarding Area(s) - Brick	No	Regionally Important Geological and Geomorphological Sites	No
Minerals Safeguarding Area(s) - Sand and Gravel	Yes		

^{*} Constraints shown on constraints map

At this initial stage, the site is considered to be potentially suitable subject to absolute and non-absolute constraints being reasonably mitigated. Evidence base work, including a Green Belt Review, is underway and may change the site suitability in the future.

Availability

Landowner: Public / Private

Site Promoter: Helioslough, RPS (Chelsea Johnston)

Availability Conclusions:

Uncertain at this point in time as landowner has put it forward for alternative use.

Achievability

Proposed Use: Other Uses: Wildlife Habitat Enhancement, Managed Grassland, Recreation

Space

Estimated Delivery Timescale (housing): 6-25 years

Potential Number Of Homes: N/A

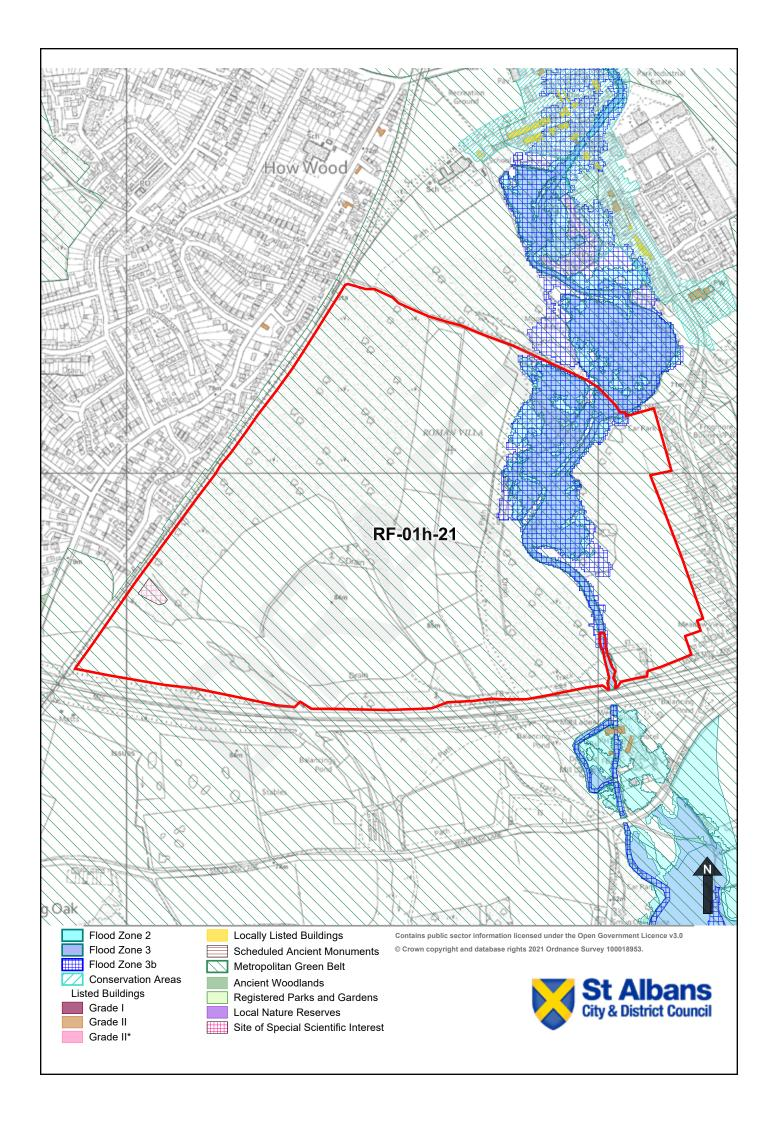
Potential Employment - Land Area (in hectares): N/A

Potential Other Uses - Land Area (in hectares): 77.20

Achievability Conclusions:

Yes. Planning permission granted for proposed use.

Overall Conclusions



Site Reference: RF-01I-21	Site Address: SRFI: Land in and Around Former Aerodrome Site, North Orbital Road (Parcel 3)
Parish: St Stephen	Site area (hectares): 22.62
Existing use: Scrubland / Agricultural	I
_	The North Orbital runs to the north of the site. The Abbey roperties beyond. Open fields are located to the south e.
Relevant Planning History	
digging of two trenches which contain the	Existing)- The carrying out of operations comprising the e foundations to part of the Visitor Information Centre planning permission 5/2009/0708; Certificate Granted
	n for the development of Strategic Rail Freight , distribution buildings and other related floorspace up to

Absolute Constraints			
Ancient Woodland(s)*	No	Registered Parks & Garden(s)*	No
Air Quality Management Area(s)*	No	Ancient Scheduled Monument(s)*	No
Flood Zone 3B*	Yes	Site of Special Scientific Interest*	No
Local Nature Reserves	No		
	Non-Absolut	e Constraints	
Listed Building(s)*	No	Flood Zone 2*	Yes
Locally Listed Building(s)*	No	Flood Zone 3*	Yes
Conservation Area*	Yes	Source Protection Inner Zone (SPZ1)	No
Archeological Sites Subject to Recording Conditions	No	Source Protection Outer Zone (SPZ2)	Yes
Archaeological Sites for Local Preservation	No	Source Protection Total Catchment Zone (SPZ3)	Yes
Metropolitan Green Belt*	Yes	Existing Section 41 NERC Habitat Act 2006 (Cat 1)	Yes
Tree Preservation Order(s)	No	Existing habitat not currently qualifying under S41 of the NERC Habitat Act 2006 (Cat 2)	Yes
Public Open Space(s)	No	High priority for habitat creation (Cat 3A)	Yes
Local Wildlife Sites	Yes	Medium priority for habitat creation (Cat 3B)	No
Landscape Character Area(s)	Yes	Lower priority for habitat creation (Cat 3C)	No
Minerals Safeguarding Area(s) - Brick	No	Regionally Important Geological and Geomorphological Sites	No
Minerals Safeguarding Area(s) - Sand and Gravel	Yes		

^{*} Constraints shown on constraints map

At this initial stage, the site is considered to be potentially suitable subject to absolute and non-absolute constraints being reasonably mitigated. Evidence base work, including a Green Belt Review, is underway and may change the site suitability in the future.

Availability

Landowner: Public / Private

Site Promoter: Helioslough, RPS (Chelsea Johnston)

Availability Conclusions:

Yes. The site has been put forward by the landowner through the 'call for sites' process, indicating it is available. To deliver permission 5/2009/0708 all three land owners would been to make the land available.

Achievability

Proposed Use: Other Uses: Wildlife Habitat Enhancement, Managed Grassland, Biodiversity Enhancement, Watercourse Vegitation

Estimated Delivery Timescale (housing): 1-15 years

Potential Number Of Homes: N/A

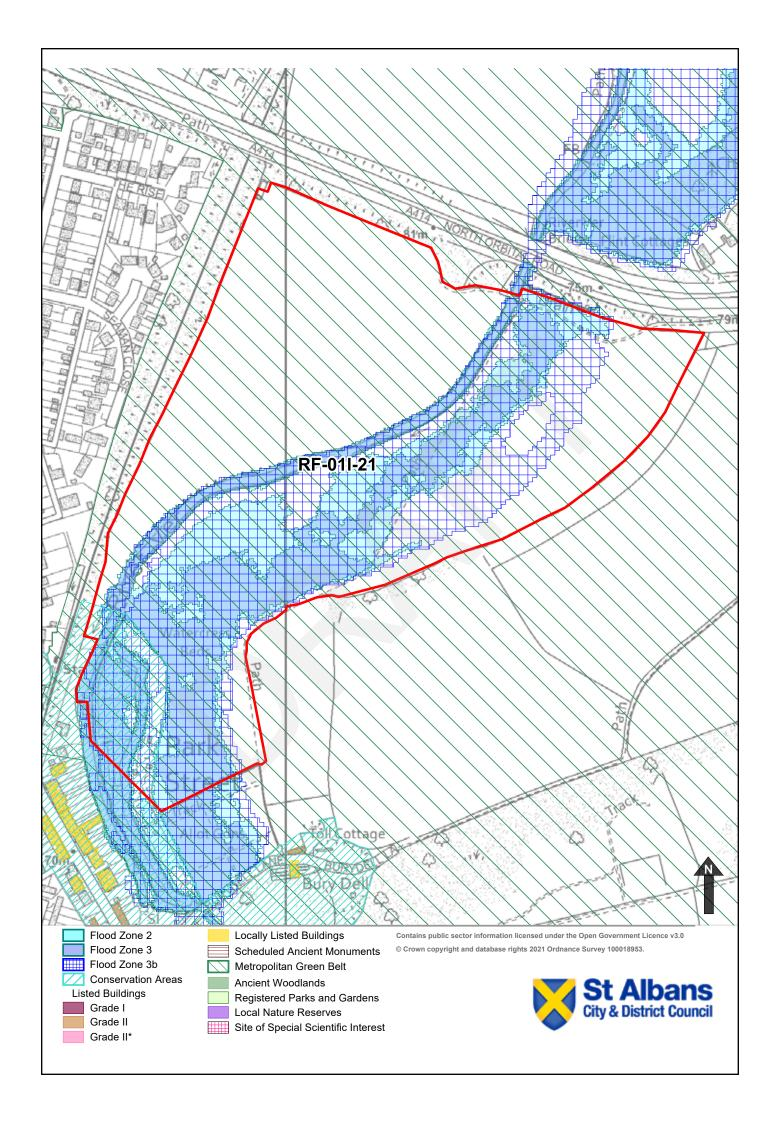
Potential Employment - Land Area (in hectares): N/A

Potential Other Uses - Land Area (in hectares): 22.62

Achievability Conclusions:

Yes. Planning permission granted for proposed use.

Overall Conclusions



Site Reference: RF-01m-21	Site Address: SRFI: Land in and Around Former Aerodrome Site, North Orbital Road (Parcel 2)
Parish: St Stephen	Site area (hectares): 26.07
Existing use: Scrubland / Agricultural	
_	The Midlands Mainline is located to the west of the site. th open fields to the east. The M25 is located to the south
Relevant Planning History	
digging of two trenches which contain th	Existing)- The carrying out of operations comprising the he foundations to part of the Visitor Information Centre planning permission 5/2009/0708; Certificate Granted
	on for the development of Strategic Rail Freight a, distribution buildings and other related floorspace up to

Absolute Constraints						
Ancient Woodland(s)*	No	Registered Parks & Garden(s)*	No			
Air Quality Management Area(s)*	No	Ancient Scheduled Monument(s)*	No			
Flood Zone 3B*	No	Site of Special Scientific Interest*	No			
Local Nature Reserves	No					
Non-Absolute Constraints						
Listed Building(s)*	No	Flood Zone 2*	No			
Locally Listed Building(s)*	No	Flood Zone 3*	No			
Conservation Area*	No	Source Protection Inner Zone (SPZ1)	No			
Archeological Sites Subject to Recording Conditions	Yes	Source Protection Outer Zone (SPZ2)	Yes			
Archaeological Sites for Local Preservation	No	Source Protection Total Catchment Zone (SPZ3)	Yes			
Metropolitan Green Belt*	Yes	Existing Section 41 NERC Habitat Act 2006 (Cat 1)	Yes			
Tree Preservation Order(s)	No	Existing habitat not currently qualifying under S41 of the NERC Habitat Act 2006 (Cat 2)	Yes			
Public Open Space(s)	No	High priority for habitat creation (Cat 3A)	Yes			
Local Wildlife Sites	Yes	Medium priority for habitat creation (Cat 3B)	Yes			
Landscape Character Area(s)	Yes	Lower priority for habitat creation (Cat 3C)	No			
Minerals Safeguarding Area(s) - Brick	No	Regionally Important Geological and Geomorphological Sites	No			
Minerals Safeguarding Area(s) - Sand and Gravel	Yes					

^{*} Constraints shown on constraints map

At this initial stage, the site is considered to be potentially suitable subject to absolute and non-absolute constraints being reasonably mitigated. Evidence base work, including a Green Belt Review, is underway and may change the site suitability in the future.

Availability

Landowner: Public / Private

Site Promoter: Helioslough, RPS (Chelsea Johnston)

Availability Conclusions:

Yes. The site has been put forward by the landowner through the 'call for sites' process, indicating it is available. To deliver permission 5/2009/0708 all three land owners would been to make the land available.

Achievability

Proposed Use: Other Uses: Wildlife Habitat Enhancement, Managed Grassland

Estimated Delivery Timescale (housing): 6-20 years

Potential Number Of Homes: N/A

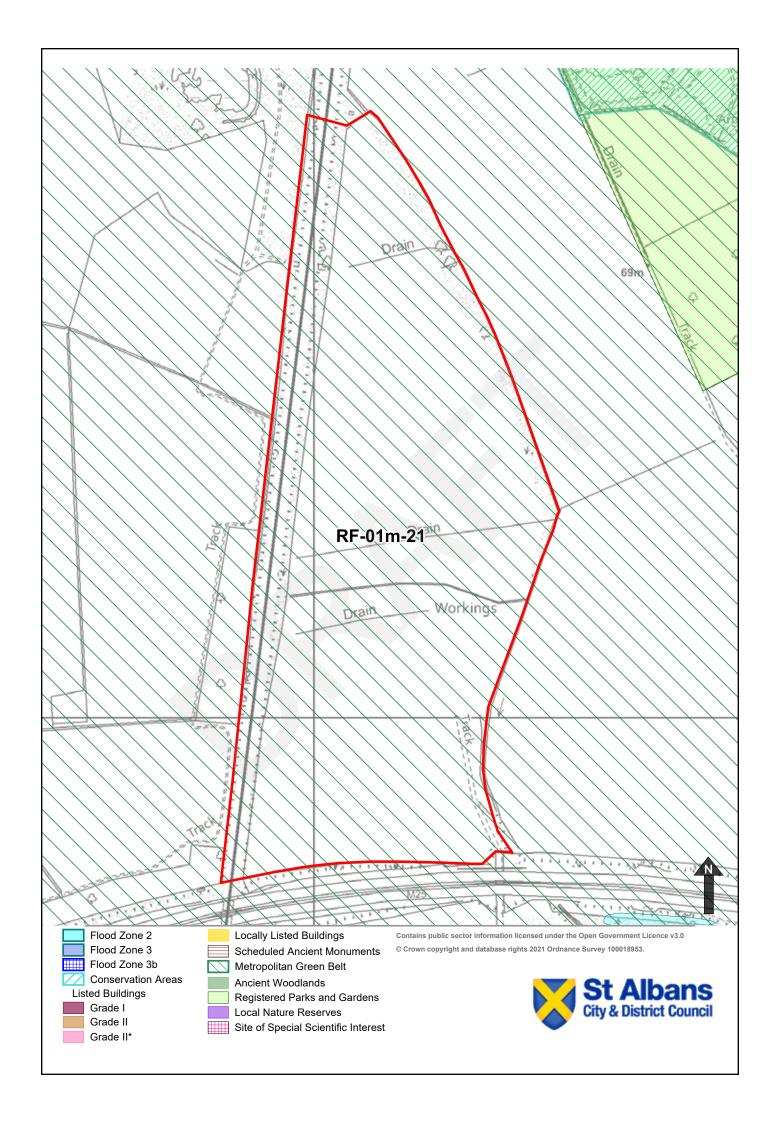
Potential Employment - Land Area (in hectares): N/A

Potential Other Uses - Land Area (in hectares): 26.07

Achievability Conclusions:

Yes. Planning permission granted for proposed use.

Overall Conclusions



Site Reference: RF-02-21	Site Address: SRFI: Former Radlett Aerodrome				
Parish: St Stephen	Site area (hectares): 119.26				
Existing use: Former Airfield / Mineral extraction and restoration site					
boundary is marked by the North Orbital, with with residential areas of Park Street, Frogmore	e is located to the south of St Albans. The north the west boundary predominantly the Abbey Line, e, and How Wood beyond. To the east of the site is Fields and London Colney beyond. To the south is				
Relevant Planning History					
•	g)- The carrying out of operations comprising the dations to part of the Visitor Information Centre g permission 5/2009/0708; Certificate Granted				
5/2009/0708 Outline planning application for the nterchange comprising intermodal area, distrib 331,655 sqm; Appeal Allowed 14/07/14	oution buildings and other related floorspace up to				

Absolute Constraints						
Ancient Woodland(s)*	No	Registered Parks & Garden(s)*	No			
Air Quality Management Area(s)*	Yes	Ancient Scheduled Monument(s)*	No			
Flood Zone 3B*	No	Site of Special Scientific Interest*	No			
Local Nature Reserves	No					
Non-Absolute Constraints						
Listed Building(s)*	No	Flood Zone 2*	No			
Locally Listed Building(s)*	No	Flood Zone 3*	No			
Conservation Area*	Yes	Source Protection Inner Zone (SPZ1)	Yes			
Archeological Sites Subject to Recording Conditions	No	Source Protection Outer Zone (SPZ2)	Yes			
Archaeological Sites for Local Preservation	No	Source Protection Total Catchment Zone (SPZ3)	Yes			
Metropolitan Green Belt*	Yes	Existing Section 41 NERC Habitat Act 2006 (Cat 1)	Yes			
Tree Preservation Order(s)	Yes	Existing habitat not currently qualifying under S41 of the NERC Habitat Act 2006 (Cat 2)	Yes			
Public Open Space(s)	No	High priority for habitat creation (Cat 3A)	Yes			
Local Wildlife Sites	Yes	Medium priority for habitat creation (Cat 3B)	Yes			
Landscape Character Area(s)	Yes	Lower priority for habitat creation (Cat 3C)	No			
Minerals Safeguarding Area(s) - Brick	No	Regionally Important Geological and Geomorphological Sites	No			
Minerals Safeguarding Area(s) - Sand and Gravel	Yes					

^{*} Constraints shown on constraints map

At this initial stage, the site is considered to be potentially suitable subject to absolute and non-absolute constraints being reasonably mitigated. Evidence base work, including a Green Belt Review, is underway and may change the site suitability in the future.

<u>Availability</u>

Landowner: Public

Site Promoter: Hertfordshire County Council

Availability Conclusions:

Yes. The site has been put forward by the landowner through the 'call for sites' process, indicating it is available. To deliver permission 5/2009/0708 all three land owners would been to make the land available..

Achievability

Proposed Use: Rail Freight Interchange (HCC)

Estimated Delivery Timescale (housing): 6-25+ years

Potential Number Of Homes: N/A

Potential Employment - Land Area (in hectares): 33.17

Potential Other Uses - Land Area (in hectares): Not specified

Achievability Conclusions:

Yes. Planning permission granted for proposed use.

Overall Conclusions

