

This map has been reproduced from Ordnance Survey material with the permission of Ordnance Survey on behalf of the Controller of Her Majesty's Stationery Office.

© Crown copyright.

Unauthorised reproduction infringes Crown copyright and may lead to prosecution or civil proceedings.

OS License No: 100018953 - 2009

Harpenden Rural Parish



Site Reference: HR-01-18	Site Address: Land West of Harpenden
Parish: Harpenden Rural	Site area (hectares): 7.46
Existing use: Agricultural	
beyond. To the west, beyond Waterly Lane	e M1 is located to the east of the site, with open fields e, are open fields, with a residential dwelling and rest. To the south, a roundabout connecting Wately ad, is located.
Relevant Planning History	
No Relevant Planning History.	

Absolute Constraints				
Ancient Woodland(s)*	No	Registered Parks & Garden(s)*	No	
Air Quality Management Area(s)*	No	Ancient Scheduled Monument(s)*	No	
Flood Zone 3B*	Yes	Site of Special Scientific Interest*	No	
Local Nature Reserves	No			
	Non-Absolut	e Constraints		
Listed Building(s)*	No	Flood Zone 2*	No	
Locally Listed Building(s)*	No	Flood Zone 3*	No	
Conservation Area*	No	Source Protection Inner Zone (SPZ1)	Yes	
Archeological Sites Subject to Recording Conditions	No	Source Protection Outer Zone (SPZ2)	Yes	
Archaeological Sites for Local Preservation	No	Source Protection Total Catchment Zone (SPZ3)	Yes	
Metropolitan Green Belt*	Yes	Existing Section 41 NERC Habitat Act 2006 (Cat 1)	Yes	
Tree Preservation Order(s)	No	Existing habitat not currently qualifying under S41 of the NERC Habitat Act 2006 (Cat 2)	Yes	
Public Open Space(s)	No	High priority for habitat creation (Cat 3A)	Yes	
Local Wildlife Sites	No	Medium priority for habitat creation (Cat 3B)	Yes	
Landscape Character Area(s)	Yes	Lower priority for habitat creation (Cat 3C)	Yes	
Minerals Safeguarding Area(s) - Brick	No	Regionally Important Geological and Geomorphological Sites	No	
Minerals Safeguarding Area(s) - Sand and Gravel	No			

^{*} Constraints shown on constraints map

At this initial stage, the site is considered to be potentially suitable subject to absolute and non-absolute constraints being reasonably mitigated. Evidence base work, including a Green Belt Review, is underway and may change the site suitability in the future.

Availability

Landowner: Unknown

Site Promoter: Aylward Town Planning (Mark Aylward)

Availability Conclusions:

Yes. The site has been put forward through the 'call for sites' process, indicating it is available. Currently no known legal or land ownership issues are associated with the site preventing development from coming forward.

Achievability

Proposed Use: Housing

Estimated Delivery Timescale (housing): 1-10 years

Potential Number Of Homes: 135

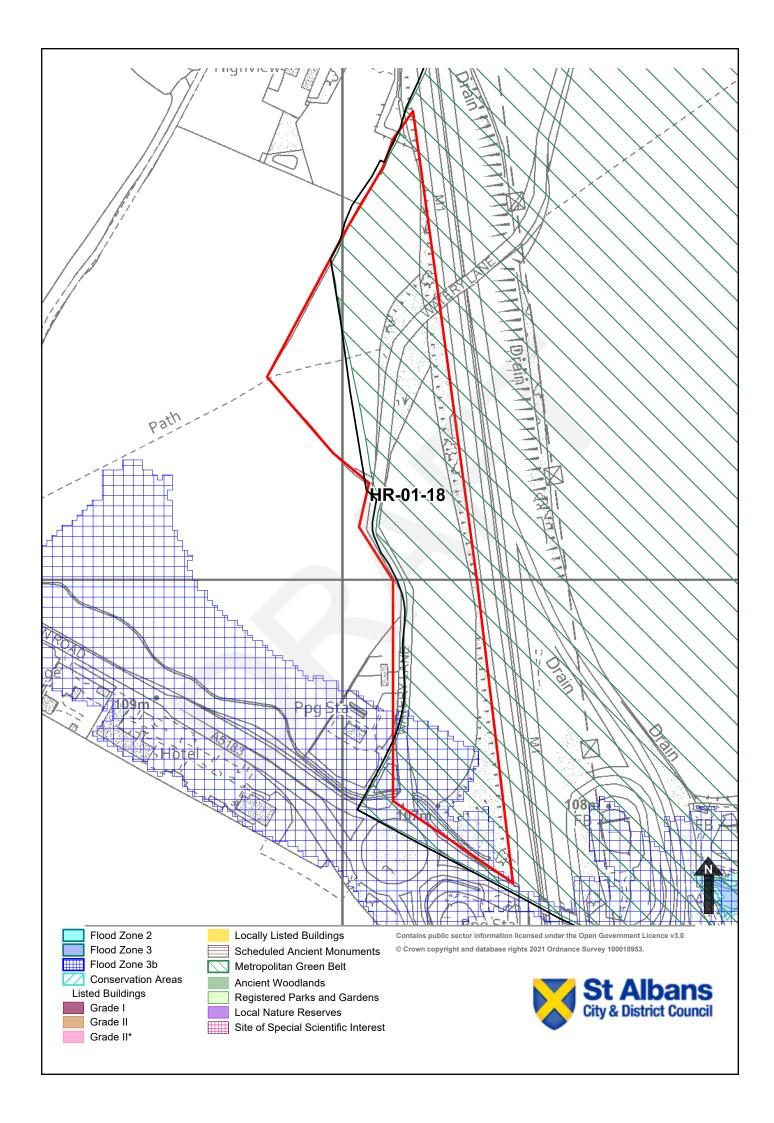
Potential Employment - Land Area (in hectares): N/A

Potential Other Uses - Land Area (in hectares): N/A

Achievability Conclusions:

Yes, at this moment in time there are no known abnormal costs that will affect its viability, such as land contamination. The site is considered to be potentially achievable.

Overall Conclusions



Site Reference: HR-02-18	Site Address: Land At Wood End, Hatching Green, Harpenden
Parish: Harpenden Rural	Site area (hectares): 0.74
Existing use: Residential	
	Redbourn Road lies to the south east of the site, dential properties are also adjacent to the north, with
Relevant Planning History	
No Relevant Planning History.	

	Absolute (Constraints	
Ancient Woodland(s)*	No	Registered Parks & Garden(s)*	No
Air Quality Management Area(s)*	No	Ancient Scheduled Monument(s)*	No
Flood Zone 3B*	No	Site of Special Scientific Interest*	No
Local Nature Reserves	No		
	Non-Absolut	e Constraints	
Listed Building(s)*	No	Flood Zone 2*	No
Locally Listed Building(s)*	Yes	Flood Zone 3*	No
Conservation Area*	Yes	Source Protection Inner Zone (SPZ1)	No
Archeological Sites Subject to Recording Conditions	No	Source Protection Outer Zone (SPZ2)	No
Archaeological Sites for Local Preservation	No	Source Protection Total Catchment Zone (SPZ3)	Yes
Metropolitan Green Belt*	Yes	Existing Section 41 NERC Habitat Act 2006 (Cat 1)	Yes
Tree Preservation Order(s)	No	Existing habitat not currently qualifying under S41 of the NERC Habitat Act 2006 (Cat 2)	Yes
Public Open Space(s)	No	High priority for habitat creation (Cat 3A)	Yes
Local Wildlife Sites	No	Medium priority for habitat creation (Cat 3B)	No
Landscape Character Area(s)	Yes	Lower priority for habitat creation (Cat 3C)	No
Minerals Safeguarding Area(s) - Brick	No	Regionally Important Geological and Geomorphological Sites	No
Minerals Safeguarding Area(s) - Sand and Gravel	No		

^{*} Constraints shown on constraints map

At this initial stage, the site is considered to be potentially suitable subject to absolute and non-absolute constraints being reasonably mitigated. Evidence base work, including a Green Belt Review, is underway and may change the site suitability in the future.

<u>Availability</u>

Landowner: Private

Site Promoter: Landowner (John Brew)

Availability Conclusions:

Yes. The site has been put forward by the landowner through the 'call for sites' process, indicating it is available. Currently no known legal or land ownership issues are associated with the site preventing development from coming forward.

Achievability

Proposed Use: Housing

Estimated Delivery Timescale (housing): 1-5 years. (Delivery is subject to the site promoter providing evidence that the site will come forward in the first five years of the Local Plan. This evidence will need to respond to the definition of deliverable and evidence required to prove deliverability as set out in the NPPF and PPG).

Potential Number Of Homes: 30

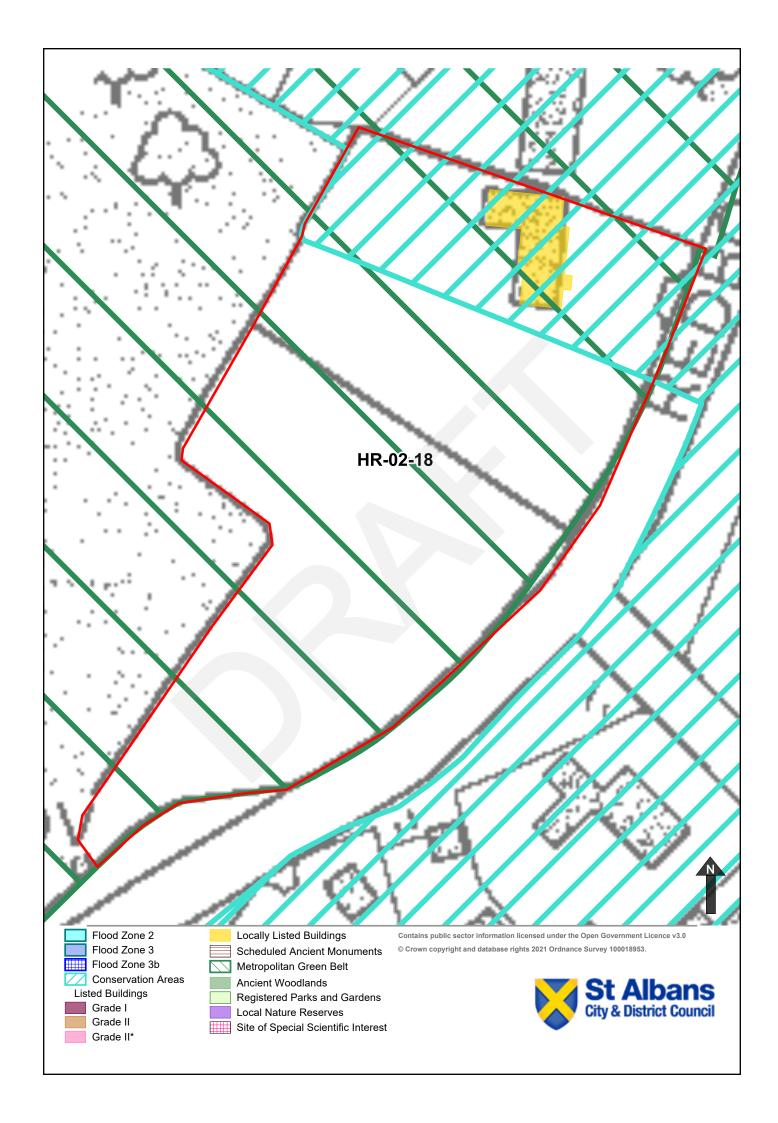
Potential Employment - Land Area (in hectares): N/A

Potential Other Uses - Land Area (in hectares): N/A

Achievability Conclusions:

Yes, at this moment in time there are no known abnormal costs that will affect its viability, such as land contamination. The site is considered to be potentially achievable.

Overall Conclusions



Site Reference: HR-03-18	Site Address: Land at Turner's Hall Farm, west
	of Harpenden
Parish: Harpenden Rural	Site area (hectares): 3.89
Existing use: Agricultural	
Character of site and surroundings:	The site is accessible from a track to the north of
Dunstable Road. Open fields surround t	the site, with a dwelling to the north west corner.
Relevant Planning History	
No Relevant Planning History.	
To the control tall many the control to the control tall tall the control tall the control tall tall the control tall the control tall tall tall tall tall tall tall ta	

Absolute Constraints			
Ancient Woodland(s)*	No	Registered Parks & Garden(s)*	No
Air Quality Management Area(s)*	No	Ancient Scheduled Monument(s)*	No
Flood Zone 3B*	Yes (Not Suitable)	Site of Special Scientific Interest*	No
Local Nature Reserves	No		
	Non-Absolut	e Constraints	
Listed Building(s)*	No	Flood Zone 2*	Yes
Locally Listed Building(s)*	No	Flood Zone 3*	Yes
Conservation Area*	No	Source Protection Inner Zone (SPZ1)	No
Archeological Sites Subject to Recording Conditions	Yes	Source Protection Outer Zone (SPZ2)	No
Archaeological Sites for Local Preservation	Yes	Source Protection Total Catchment Zone (SPZ3)	Yes
Metropolitan Green Belt*	Yes	Existing Section 41 NERC Habitat Act 2006 (Cat 1)	No
Tree Preservation Order(s)	No	Existing habitat not currently qualifying under S41 of the NERC Habitat Act 2006 (Cat 2)	Yes
Public Open Space(s)	No	High priority for habitat creation (Cat 3A)	No
Local Wildlife Sites	No	Medium priority for habitat creation (Cat 3B)	Yes
Landscape Character Area(s)	Yes	Lower priority for habitat creation (Cat 3C)	Yes
Minerals Safeguarding Area(s) - Brick	No	Regionally Important Geological and Geomorphological Sites	No
Minerals Safeguarding Area(s) - Sand and Gravel	No		

Constraints shown on constraints map

This site is not suitable. A majority of the site located within Flood Zone 3B and there is no realistic prospect of development outside this constraint.

Availability

Landowner: Private

Site Promoter: Aylward Town Planning Ltd (Mark Aylward)

Availability Conclusions:

N/A

Achievability

Proposed Use: Housing

Estimated Delivery Timescale (housing): N/A

Potential Number Of Homes: 45

Potential Employment - Land Area (in hectares): N/A

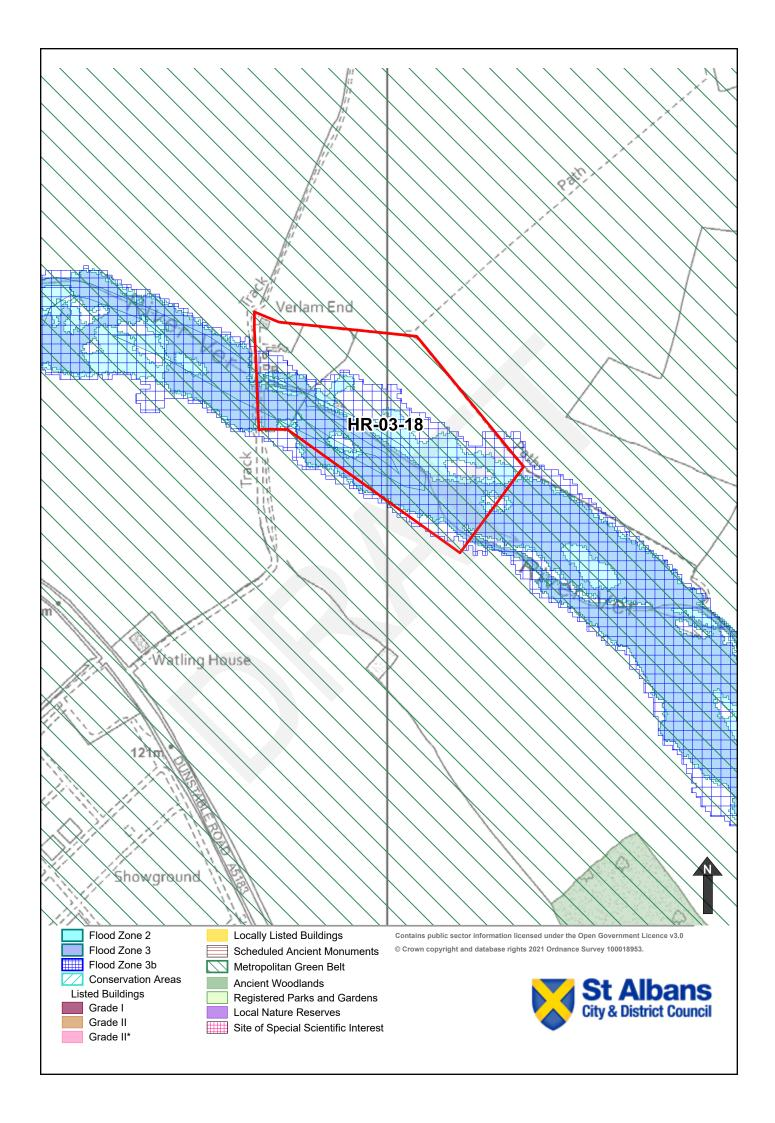
Potential Other Uses - Land Area (in hectares): N/A

Achievability Conclusions:

N/A

Overall Conclusions

The site is not being progressed as it is not considered suitable.



Site Reference: HR-04-18	Site Address: Brickfields, Coles Lane,
	Kinsbourne Green, Harpenden
Darieh: Harnandan Dural	Site area (heetares): 1.00
Parish: Harpenden Rural	Site area (hectares): 1.09
Frieting was Commoraid	
Existing use: Commercial	
Observation of alternation and a second second	
	Coles Lane lies to the north of the site. Open fields
surround the site, with a dwelling to the	south east.
Relevant Planning History	
Relevant Flaming Instory	
No Relevant Planning History.	

	Absolute (Constraints	
Ancient Woodland(s)*	No	Registered Parks & Garden(s)*	No
Air Quality Management Area(s)*	No	Ancient Scheduled Monument(s)*	No
Flood Zone 3B*	No	Site of Special Scientific Interest*	No
Local Nature Reserves	No		
	Non-Absolut	e Constraints	
Listed Building(s)*	No	Flood Zone 2*	No
Locally Listed Building(s)*	No	Flood Zone 3*	No
Conservation Area*	No	Source Protection Inner Zone (SPZ1)	No
Archeological Sites Subject to Recording Conditions	No	Source Protection Outer Zone (SPZ2)	No
Archaeological Sites for Local Preservation	No	Source Protection Total Catchment Zone (SPZ3)	Yes
Metropolitan Green Belt*	Yes	Existing Section 41 NERC Habitat Act 2006 (Cat 1)	No
Tree Preservation Order(s)	No	Existing habitat not currently qualifying under S41 of the NERC Habitat Act 2006 (Cat 2)	Yes
Public Open Space(s)	No	High priority for habitat creation (Cat 3A)	Yes
Local Wildlife Sites	No	Medium priority for habitat creation (Cat 3B)	No
Landscape Character Area(s)	Yes	Lower priority for habitat creation (Cat 3C)	Yes
Minerals Safeguarding Area(s) - Brick	No	Regionally Important Geological and Geomorphological Sites	No
Minerals Safeguarding Area(s) - Sand and Gravel	No		

^{*} Constraints shown on constraints map

At this initial stage, the site is considered to be potentially suitable subject to absolute and non-absolute constraints being reasonably mitigated. Evidence base work, including a Green Belt Review, is underway and may change the site suitability in the future.

Availability

Landowner: Private

Site Promoter: Strutt & Parker (Charlotte Williams)

Availability Conclusions:

Yes. The site has been put forward through the 'call for sites' process, indicating it is available. Currently no known legal or land ownership issues are associated with the site preventing development from coming forward.

Achievability

Proposed Use: Housing

Estimated Delivery Timescale (housing): 1-5 years. (Delivery is subject to the site promoter providing evidence that the site will come forward in the first five years of the Local Plan. This evidence will need to respond to the definition of deliverable and evidence required to prove deliverability as set out in the NPPF and PPG).

Potential Number Of Homes: 40

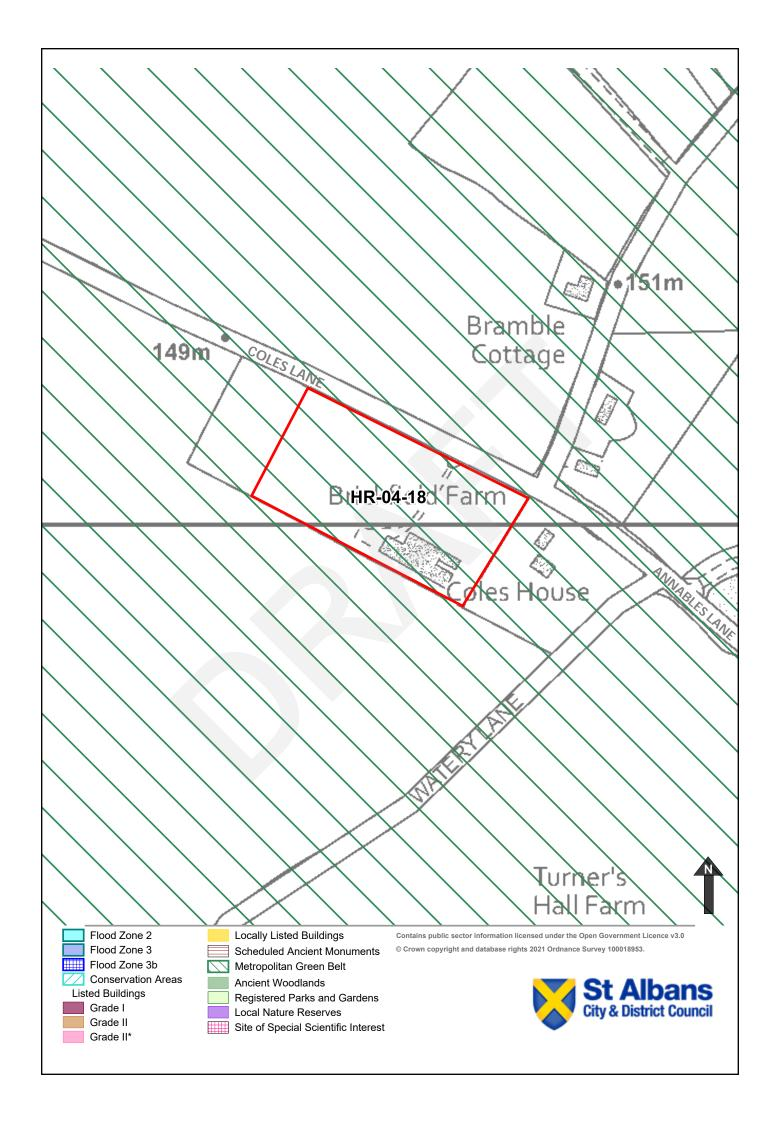
Potential Employment - Land Area (in hectares): N/A

Potential Other Uses - Land Area (in hectares): N/A

Achievability Conclusions:

Yes, at this moment in time there are no known abnormal costs that will affect its viability, such as land contamination. The site is considered to be potentially achievable.

Overall Conclusions



Site Reference: HR-05-16	Site Address: Land at Kinsbourne Green, Harpenden
Parish: Harpenden Rural	Site area (hectares): 6.64
Existing use: Agricultural	
north and east side, with Annables Lan	The site is flanked by Kinsbourne Green Lane on the se to the south. The site has open fields to the north west sched dwellings adjacent to the remain boundaries.
Relevant Planning History	
No Relevant Planning History.	

	Absolute (Constraints	
Ancient Woodland(s)*	No	Registered Parks & Garden(s)*	No
Air Quality Management Area(s)*	No	Ancient Scheduled Monument(s)*	No
Flood Zone 3B*	No	Site of Special Scientific Interest*	No
Local Nature Reserves	No		
	Non-Absolut	e Constraints	
Listed Building(s)*	No	Flood Zone 2*	No
Locally Listed Building(s)*	No	Flood Zone 3*	No
Conservation Area*	No	Source Protection Inner Zone (SPZ1)	No
Archeological Sites Subject to Recording Conditions	No	Source Protection Outer Zone (SPZ2)	No
Archaeological Sites for Local Preservation	No	Source Protection Total Catchment Zone (SPZ3)	Yes
Metropolitan Green Belt*	Yes	Existing Section 41 NERC Habitat Act 2006 (Cat 1)	Yes
Tree Preservation Order(s)	No	Existing habitat not currently qualifying under S41 of the NERC Habitat Act 2006 (Cat 2)	Yes
Public Open Space(s)	No	High priority for habitat creation (Cat 3A)	Yes
Local Wildlife Sites	Yes	Medium priority for habitat creation (Cat 3B)	No
Landscape Character Area(s)	Yes	Lower priority for habitat creation (Cat 3C)	No
Minerals Safeguarding Area(s) - Brick	No	Regionally Important Geological and Geomorphological Sites	No
Minerals Safeguarding Area(s) - Sand and Gravel	No		

^{*} Constraints shown on constraints map

At this initial stage, the site is considered to be potentially suitable subject to absolute and non-absolute constraints being reasonably mitigated. Evidence base work, including a Green Belt Review, is underway and may change the site suitability in the future.

<u>Availability</u>

Landowner: Private

Site Promoter: Landowner (Garry Spiers)

Availability Conclusions:

Yes. The site has been put forward by the landowner through the 'call for sites' process, indicating it is available. Currently no known legal or land ownership issues are associated with the site preventing development from coming forward.

Achievability

Proposed Use: Housing

Estimated Delivery Timescale (housing): 1-10 years

Potential Number Of Homes: 160

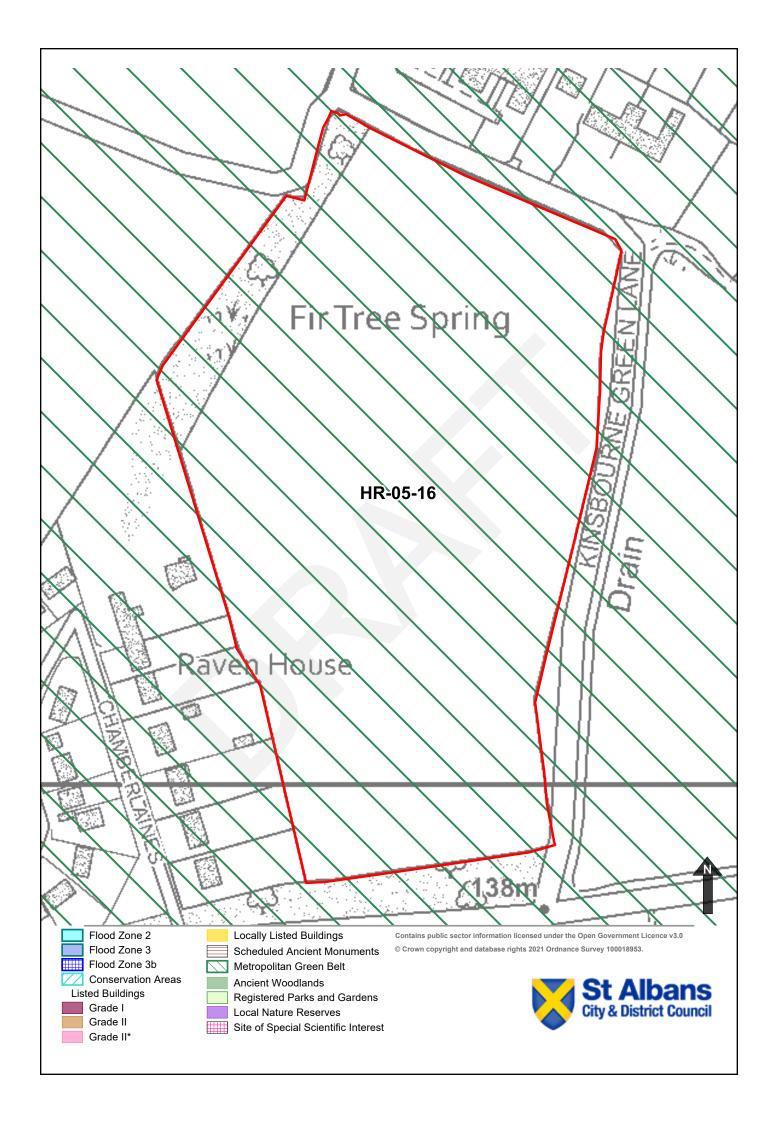
Potential Employment - Land Area (in hectares): N/A

Potential Other Uses - Land Area (in hectares): N/A

Achievability Conclusions:

Yes, at this moment in time there are no known abnormal costs that will affect its viability, such as land contamination. The site is considered to be potentially achievable.

Overall Conclusions



Site Reference: HR-06-21	Site Address: Land to the south of Annables Lane
Parish: Harpenden Rural	Site area (hectares): 1.29
Existing use: Residential / Paddock	
	annables Lane lies to the north west of the site, with two wellings are also located to the south west and north er aspects.
Relevant Planning History	
No Relevant Planning History.	

	Absolute (Constraints	
Ancient Woodland(s)*	No	Registered Parks & Garden(s)*	No
Air Quality Management Area(s)*	No	Ancient Scheduled Monument(s)*	No
Flood Zone 3B*	No	Site of Special Scientific Interest*	No
Local Nature Reserves	No		
	Non-Absolut	e Constraints	
Listed Building(s)*	No	Flood Zone 2*	No
Locally Listed Building(s)*	No	Flood Zone 3*	No
Conservation Area*	No	Source Protection Inner Zone (SPZ1)	No
Archeological Sites Subject to Recording Conditions	No	Source Protection Outer Zone (SPZ2)	No
Archaeological Sites for Local Preservation	No	Source Protection Total Catchment Zone (SPZ3)	Yes
Metropolitan Green Belt*	Yes	Existing Section 41 NERC Habitat Act 2006 (Cat 1)	No
Tree Preservation Order(s)	No	Existing habitat not currently qualifying under S41 of the NERC Habitat Act 2006 (Cat 2)	Yes
Public Open Space(s)	No	High priority for habitat creation (Cat 3A)	Yes
Local Wildlife Sites	No	Medium priority for habitat creation (Cat 3B)	Yes
Landscape Character Area(s)	Yes	Lower priority for habitat creation (Cat 3C)	Yes
Minerals Safeguarding Area(s) - Brick	No	Regionally Important Geological and Geomorphological Sites	No
Minerals Safeguarding Area(s) - Sand and Gravel	No		

^{*} Constraints shown on constraints map

At this initial stage, the site is considered to be potentially suitable subject to absolute and non-absolute constraints being reasonably mitigated. Evidence base work, including a Green Belt Review, is underway and may change the site suitability in the future.

Availability

Landowner: Private

Site Promoter: Field Dev Co. (Nick Newby-Ricci)

Availability Conclusions:

No. The site has not been put forward by landowner, agent or developer.

Achievability

Proposed Use: Housing

Estimated Delivery Timescale (housing): N/A

Potential Number Of Homes: 45

Potential Employment - Land Area (in hectares): N/A

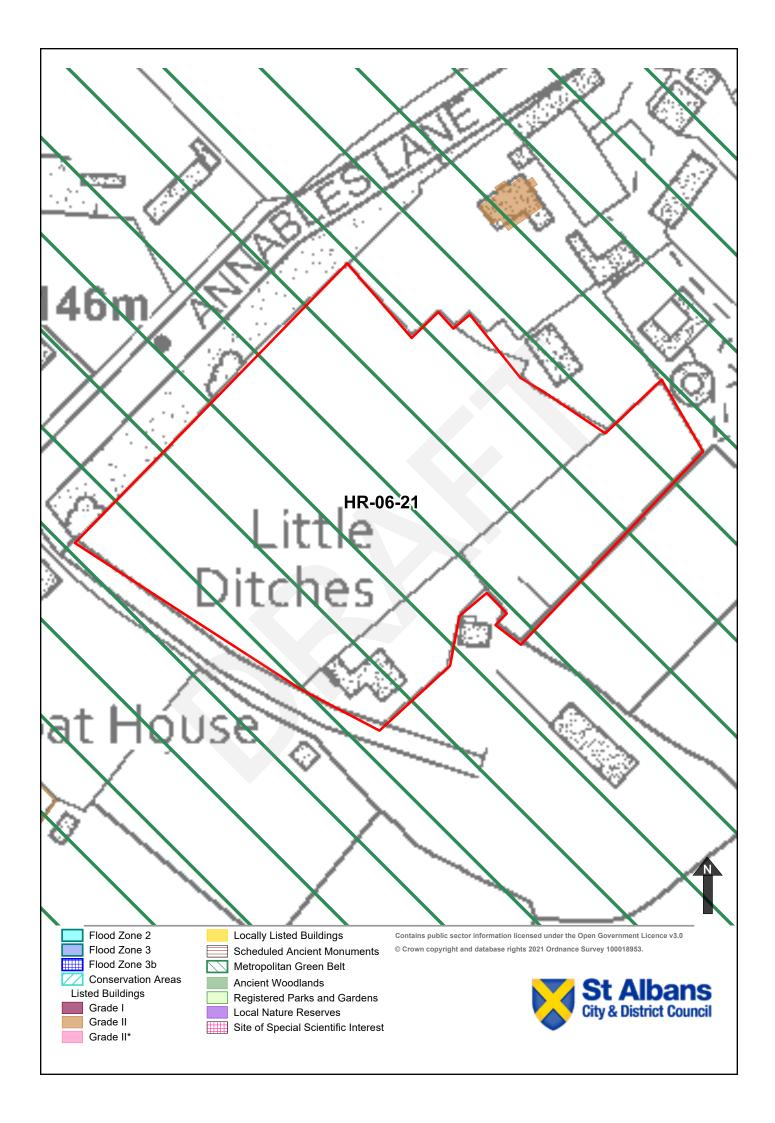
Potential Other Uses - Land Area (in hectares): N/A

Achievability Conclusions:

N/A

Overall Conclusions

The site is not being progressed as it is not considered available.



Site Reference: HR-07-18	Site Address: Land West of Harpenden
Parish: Harpenden Rural	Site area (hectares): 111.21
Existing use: Agriculture	L
much of this boundary, with open fields	The M1 is located to the west of the site, and follows located beyond. North and South aspects are of open wellings located along Annables Land are adjacent to the
Relevant Planning History	
<u> </u>	gricultural buildings to four dwellings with associated ment cart lodge for parking and new access road.
=	s B2 (general industrial) buildings and bungalow and s with associated landscaping, parking and access drive.

Absolute Constraints			
Ancient Woodland(s)*	No	Registered Parks & Garden(s)*	No
Air Quality Management Area(s)*	No	Ancient Scheduled Monument(s)*	No
Flood Zone 3B*	Yes	Site of Special Scientific Interest*	No
Local Nature Reserves	No		
	Non-Absolut	e Constraints	
Listed Building(s)*	Yes	Flood Zone 2*	Yes
Locally Listed Building(s)*	No	Flood Zone 3*	Yes
Conservation Area*	No	Source Protection Inner Zone (SPZ1)	Yes
Archeological Sites Subject to Recording Conditions	Yes	Source Protection Outer Zone (SPZ2)	Yes
Archaeological Sites for Local Preservation	Yes	Source Protection Total Catchment Zone (SPZ3)	Yes
Metropolitan Green Belt*	Yes	Existing Section 41 NERC Habitat Act 2006 (Cat 1)	Yes
Tree Preservation Order(s)	No	Existing habitat not currently qualifying under S41 of the NERC Habitat Act 2006 (Cat 2)	Yes
Public Open Space(s)	No	High priority for habitat creation (Cat 3A)	Yes
Local Wildlife Sites	No	Medium priority for habitat creation (Cat 3B)	Yes
Landscape Character Area(s)	Yes	Lower priority for habitat creation (Cat 3C)	Yes
Minerals Safeguarding Area(s) - Brick	No	Regionally Important Geological and Geomorphological Sites	No
Minerals Safeguarding Area(s) - Sand and Gravel	No		

^{*} Constraints shown on constraints map

At this initial stage, the site is considered to be potentially suitable subject to absolute and non-absolute constraints being reasonably mitigated. Evidence base work, including a Green Belt Review, is underway and may change the site suitability in the future.

Availability

Landowner: Private

Site Promoter: Aylward Town Planning Ltd (Mark Aylward)

Availability Conclusions:

Yes. The site has been put forward through the 'call for sites' process, indicating it is available. Currently no known legal or land ownership issues are associated with the site preventing development from coming forward.

Achievability

Proposed Use: Housing

Estimated Delivery Timescale (housing): 6-25+ years

Potential Number Of Homes: 2530

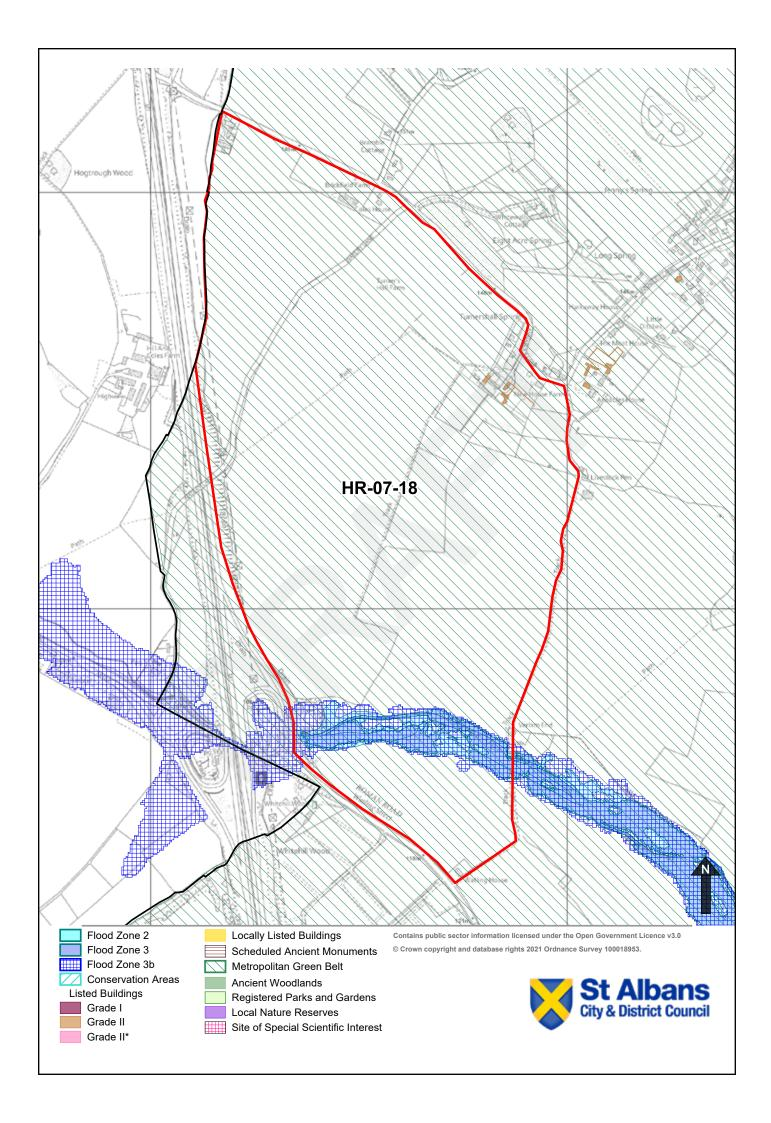
Potential Employment - Land Area (in hectares): N/A

Potential Other Uses - Land Area (in hectares): N/A

Achievability Conclusions:

Yes, at this moment in time there are no known abnormal costs that will affect its viability, such as land contamination. The site is considered to be potentially achievable.

Overall Conclusions



Site Reference: HR-08-18	Site Address: Land between New House Farm and Annables House, Annables Lane, Kinsbourne Green
Parish: Harpenden Rural	Site area (hectares): 1.99
Existing use: Residential / Paddock	
	The site is located within a cluster of dwellings, to the ister there is open countryside around all aspects. An it to the east.
Relevant Planning History	
No Relevant Planning History.	

Absolute Constraints				
Ancient Woodland(s)*	No	Registered Parks & Garden(s)*	No	
Air Quality Management Area(s)*	No	Ancient Scheduled Monument(s)*	No	
Flood Zone 3B*	No	Site of Special Scientific Interest*	No	
Local Nature Reserves	No			
	Non-Absolut	e Constraints		
Listed Building(s)*	No	Flood Zone 2*	No	
Locally Listed Building(s)*	No	Flood Zone 3*	No	
Conservation Area*	No	Source Protection Inner Zone (SPZ1)	No	
Archeological Sites Subject to Recording Conditions	No	Source Protection Outer Zone (SPZ2)	No	
Archaeological Sites for Local Preservation	No	Source Protection Total Catchment Zone (SPZ3)	Yes	
Metropolitan Green Belt*	Yes	Existing Section 41 NERC Habitat Act 2006 (Cat 1)	No	
Tree Preservation Order(s)	No	Existing habitat not currently qualifying under S41 of the NERC Habitat Act 2006 (Cat 2)	Yes	
Public Open Space(s)	No	High priority for habitat creation (Cat 3A)	Yes	
Local Wildlife Sites	No	Medium priority for habitat creation (Cat 3B)	No	
Landscape Character Area(s)	Yes	Lower priority for habitat creation (Cat 3C)	Yes	
Minerals Safeguarding Area(s) - Brick	No	Regionally Important Geological and Geomorphological Sites	No	
Minerals Safeguarding Area(s) - Sand and Gravel	No			

^{*} Constraints shown on constraints map

At this initial stage, the site is considered to be potentially suitable subject to absolute and non-absolute constraints being reasonably mitigated. Evidence base work, including a Green Belt Review, is underway and may change the site suitability in the future.

Availability

Landowner: Private

Site Promoter: Rumball Sedgwick (Michael Fearn)

Availability Conclusions:

Yes. The site has been put forward through the 'call for sites' process, indicating it is available. Currently no known legal or land ownership issues are associated with the site preventing development from coming forward.

Achievability

Proposed Use: Housing

Estimated Delivery Timescale (housing): 1-10 years

Potential Number Of Homes: 70

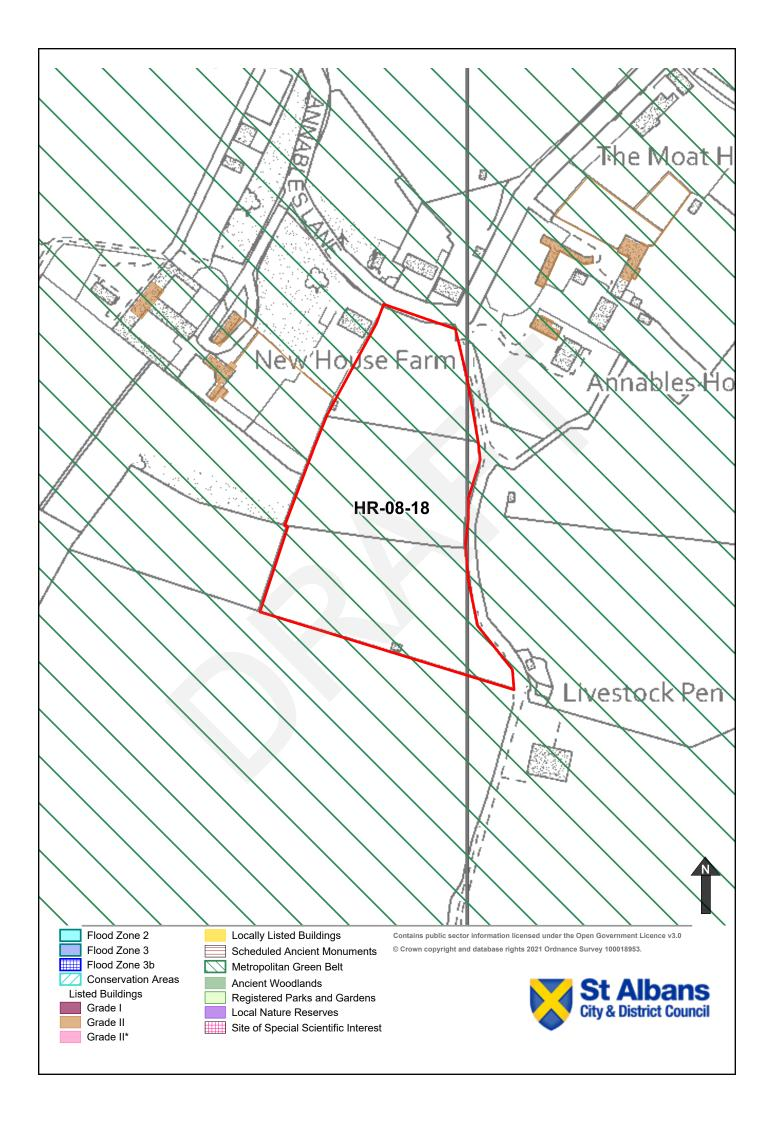
Potential Employment - Land Area (in hectares): N/A

Potential Other Uses - Land Area (in hectares): N/A

Achievability Conclusions:

Yes, at this moment in time there are no known abnormal costs that will affect its viability, such as land contamination. The site is considered to be potentially achievable.

Overall Conclusions



Site Reference: HR-09-18	Site Address: Land at Turner's Hall Farm, west of Harpenden
Parish: Harpenden Rural	Site area (hectares): 156.84

Existing use: Agriculture

Character of site and surroundings: The M1 splits the site into two parcels, the largest of which is located to the west of the site, and follows much of its length, with open fields located beyond. North and South aspects are of open countryside. To the east, a number of dwellings located along Annables Land are adjacent to the site. Residential dwelling and commercial premises towards the south west of the smaller parcel. To the south of this, a roundabout connecting Wately Lane, Dunstable Road, and the M1 slip road, is located.

Relevant Planning History

5/2015/3425 Change of use of former agricultural buildings to four dwellings with associated amenity space and landscaping, replacement cart lodge for parking and new access road. Approved, 15/08/2016

5/2015/0934 Demolition of existing Class B2 (general industrial) buildings and bungalow and erection of nine dwellings in two terraces with associated landscaping, parking and access drive. Approved, 20/08/2015

Absolute Constraints			
Ancient Woodland(s)*	Yes	Registered Parks & Garden(s)*	No
Air Quality Management Area(s)*	No	Ancient Scheduled Monument(s)*	No
Flood Zone 3B*	Yes	Site of Special Scientific Interest*	No
Local Nature Reserves	No		
	Non-Absolut	e Constraints	
Listed Building(s)*	No	Flood Zone 2*	Yes
Locally Listed Building(s)*	No	Flood Zone 3*	Yes
Conservation Area*	No	Source Protection Inner Zone (SPZ1)	Yes
Archeological Sites Subject to Recording Conditions	Yes	Source Protection Outer Zone (SPZ2)	Yes
Archaeological Sites for Local Preservation	Yes	Source Protection Total Catchment Zone (SPZ3)	Yes
Metropolitan Green Belt*	Yes	Existing Section 41 NERC Habitat Act 2006 (Cat 1)	Yes
Tree Preservation Order(s)	No	Existing habitat not currently qualifying under S41 of the NERC Habitat Act 2006 (Cat 2)	Yes
Public Open Space(s)	No	High priority for habitat creation (Cat 3A)	Yes
Local Wildlife Sites	Yes	Medium priority for habitat creation (Cat 3B)	Yes
Landscape Character Area(s)	Yes	Lower priority for habitat creation (Cat 3C)	Yes
Minerals Safeguarding Area(s) - Brick	No	Regionally Important Geological and Geomorphological Sites	No
Minerals Safeguarding Area(s) - Sand and Gravel	No		

^{*} Constraints shown on constraints map

At this initial stage, the site is considered to be potentially suitable subject to absolute and non-absolute constraints being reasonably mitigated. Evidence base work, including a Green Belt Review, is underway and may change the site suitability in the future.

Availability

Landowner: Private

Site Promoter: Aylward Town Planning Ltd (Mark Aylward)

Availability Conclusions:

Yes. The site has been put forward through the 'call for sites' process, indicating it is available. Currently no known legal or land ownership issues are associated with the site preventing development from coming forward.

Achievability

Proposed Use: Housing

Estimated Delivery Timescale (housing): 6-25+ years

Potential Number Of Homes: 3765

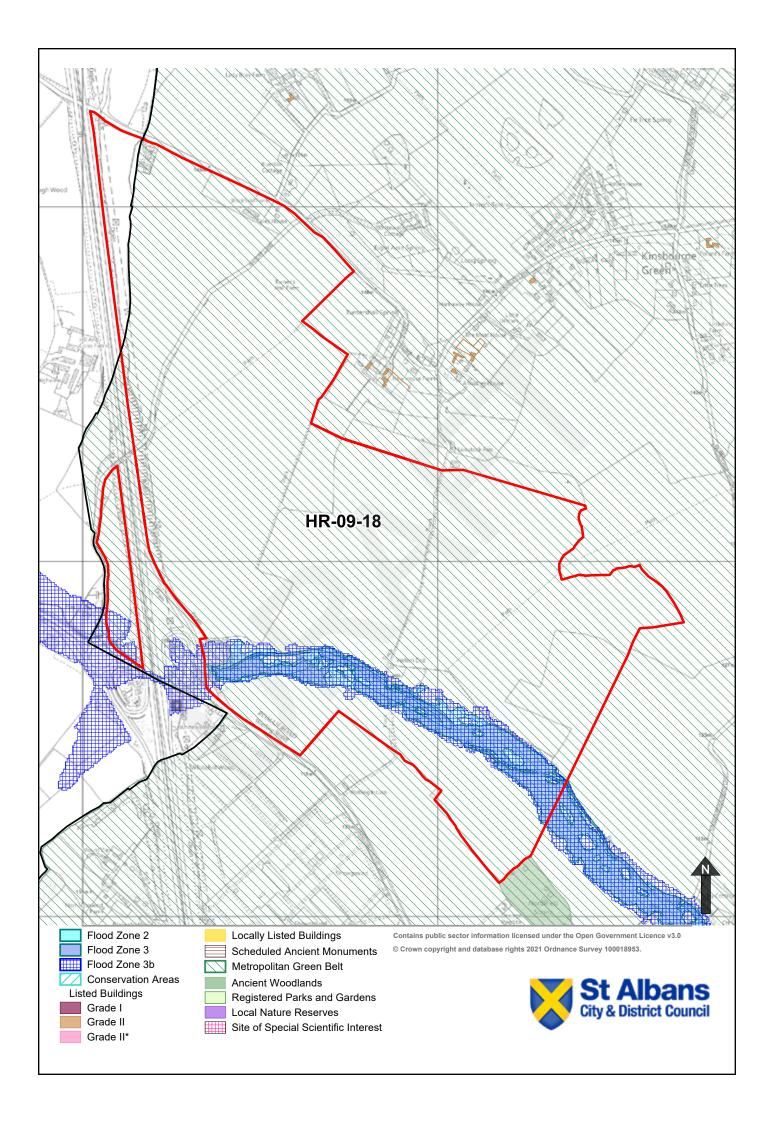
Potential Employment - Land Area (in hectares): N/A

Potential Other Uses - Land Area (in hectares): N/A

Achievability Conclusions:

Yes, at this moment in time there are no known abnormal costs that will affect its viability, such as land contamination. The site is considered to be potentially achievable.

Overall Conclusions



Site Reference: HR-10-21	Site Address: Land Adjacent to Fieldgate, Redbourn Lane
Parish: Harpenden Rural	Site area (hectares): 0.23
Existing use: Vacant	
which open fields are located to the north	The site is located to the south of Redbourn Lane, to h. An open field, which appears to be used playing which is Harpenden Rugby Club. To the south is a Golf east.
Polovant Planning History	
Relevant Planning History	
No Relevant Planning History.	

Suitability

Absolute Constraints				
Ancient Woodland(s)*	No	Registered Parks & Garden(s)*	No	
Air Quality Management Area(s)*	No	Ancient Scheduled Monument(s)*	No	
Flood Zone 3B*	No	Site of Special Scientific Interest*	No	
Local Nature Reserves	No			
	Non-Absolut	e Constraints		
Listed Building(s)*	No	Flood Zone 2*	No	
Locally Listed Building(s)*	No	Flood Zone 3*	No	
Conservation Area*	No	Source Protection Inner Zone (SPZ1)	No	
Archeological Sites Subject to Recording Conditions	No	Source Protection Outer Zone (SPZ2)	No	
Archaeological Sites for Local Preservation	No	Source Protection Total Catchment Zone (SPZ3)	Yes	
Metropolitan Green Belt*	Yes	Existing Section 41 NERC Habitat Act 2006 (Cat 1)	No	
Tree Preservation Order(s)	No	Existing habitat not currently qualifying under S41 of the NERC Habitat Act 2006 (Cat 2)	Yes	
Public Open Space(s)	No	High priority for habitat creation (Cat 3A)	Yes	
Local Wildlife Sites	No	Medium priority for habitat creation (Cat 3B)	Yes	
Landscape Character Area(s)	Yes	Lower priority for habitat creation (Cat 3C)	No	
Minerals Safeguarding Area(s) - Brick	No	Regionally Important Geological and Geomorphological Sites	No	
Minerals Safeguarding Area(s) - Sand and Gravel	No			

Constraints shown on constraints map

Suitability Conclusions:

At this initial stage, the site is considered to be potentially suitable subject to absolute and non-absolute constraints being reasonably mitigated. Evidence base work, including a Green Belt Review, is underway and may change the site suitability in the future.

Availability

Landowner: Private

Site Promoter: DLA Town Planning (Simon Andrews)

Availability Conclusions:

Yes. The site has been put forward through the 'call for sites' process, indicating it is available. Currently no known legal or land ownership issues are associated with the site preventing development from coming forward.

Achievability

Proposed Use: Housing

Estimated Delivery Timescale (housing): 1-5 years. (Delivery is subject to the site promoter providing evidence that the site will come forward in the first five years of the Local Plan. This evidence will need to respond to the definition of deliverable and evidence required to prove deliverability as set out in the NPPF and PPG).

Potential Number Of Homes: 10

Potential Employment - Land Area (in hectares): N/A

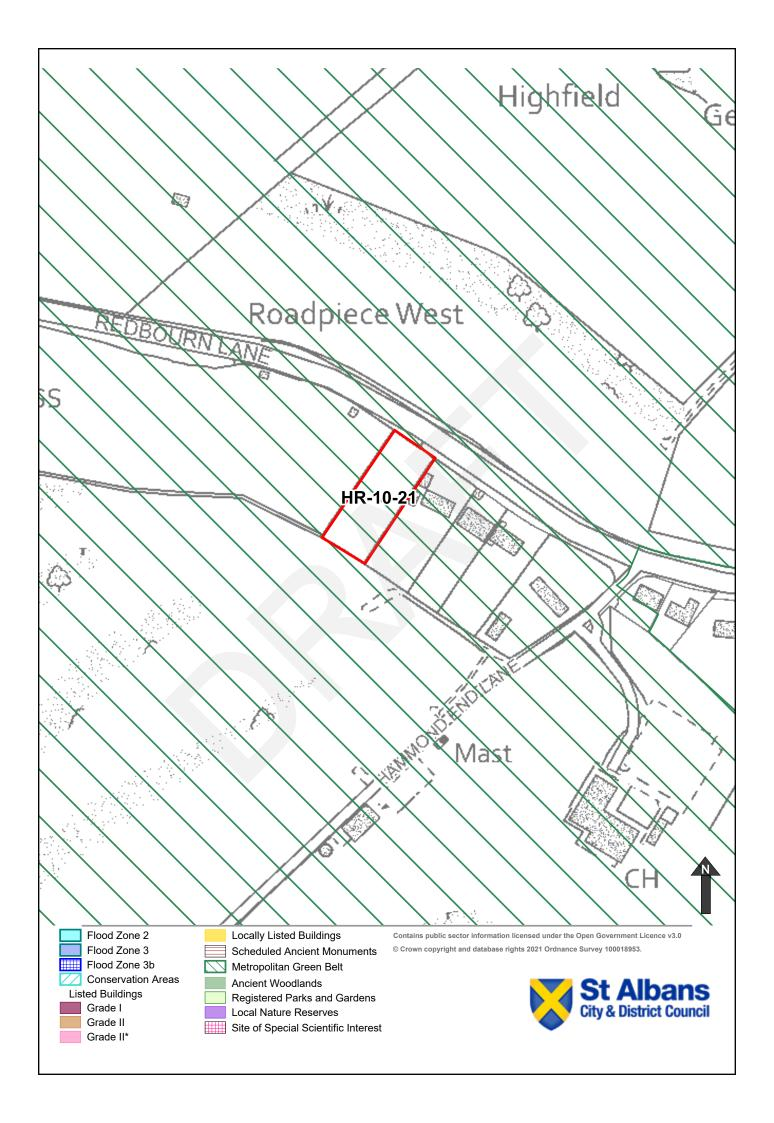
Potential Other Uses - Land Area (in hectares): N/A

Achievability Conclusions:

Yes, at this moment in time there are no known abnormal costs that will affect its viability, such as land contamination. The site is considered to be potentially achievable.

Overall Conclusions

The site is considered be potentially suitable, available and achievable subject to further assessment as part of the site selection process.



Site Reference: HR-11-21	Site Address: Land South of Redbourn Lane
Parish: Harpenden Rural	Site area (hectares): 2.08
Existing use: Vacant	
	The site is located to the south of Redbourn Lane, to rth. Harpenden Rugby Club is located to the west. To the dwellings to the east.
Relevant Planning History	
lo Relevant Planning History.	

Suitability

Absolute Constraints				
Ancient Woodland(s)*	No	Registered Parks & Garden(s)*	No	
Air Quality Management Area(s)*	No	Ancient Scheduled Monument(s)*	No	
Flood Zone 3B*	No	Site of Special Scientific Interest*	No	
Local Nature Reserves	No			
	Non-Absolut	e Constraints		
Listed Building(s)*	No	Flood Zone 2*	No	
Locally Listed Building(s)*	No	Flood Zone 3*	No	
Conservation Area*	No	Source Protection Inner Zone (SPZ1)	No	
Archeological Sites Subject to Recording Conditions	No	Source Protection Outer Zone (SPZ2)	No	
Archaeological Sites for Local Preservation	No	Source Protection Total Catchment Zone (SPZ3)	Yes	
Metropolitan Green Belt*	Yes	Existing Section 41 NERC Habitat Act 2006 (Cat 1)	Yes	
Tree Preservation Order(s)	No	Existing habitat not currently qualifying under S41 of the NERC Habitat Act 2006 (Cat 2)	Yes	
Public Open Space(s)	No	High priority for habitat creation (Cat 3A)	Yes	
Local Wildlife Sites	No	Medium priority for habitat creation (Cat 3B)	Yes	
Landscape Character Area(s)	Yes	Lower priority for habitat creation (Cat 3C)	No	
Minerals Safeguarding Area(s) - Brick	No	Regionally Important Geological and Geomorphological Sites	No	
Minerals Safeguarding Area(s) - Sand and Gravel	No			

Constraints shown on constraints map

Suitability Conclusions:

At this initial stage, the site is considered to be potentially suitable subject to absolute and non-absolute constraints being reasonably mitigated. Evidence base work, including a Green Belt Review, is underway and may change the site suitability in the future.

Availability

Landowner: Private

Site Promoter: DLA Town Planning (Simon Andrews)

Availability Conclusions:

Yes. The site has been put forward through the 'call for sites' process, indicating it is available. Currently no known legal or land ownership issues are associated with the site preventing development from coming forward.

Achievability

Proposed Use: Housing

Estimated Delivery Timescale (housing): 1-10 years

Potential Number Of Homes: 65

Potential Employment - Land Area (in hectares): N/A

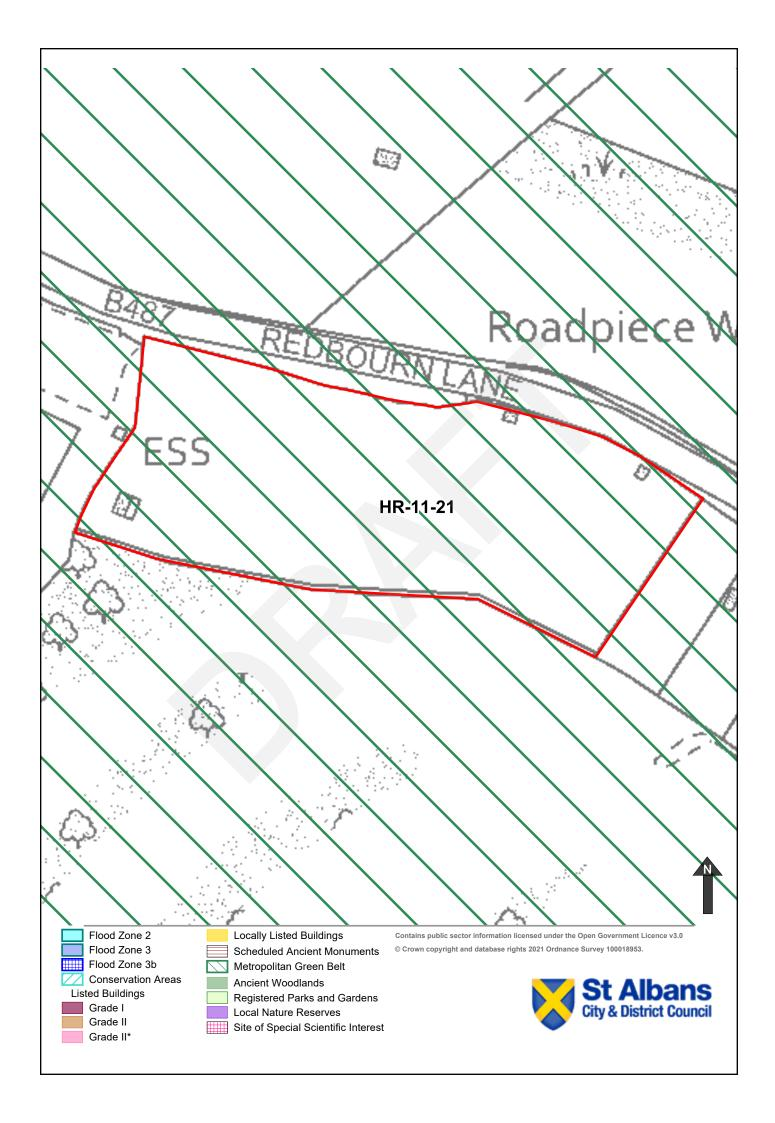
Potential Other Uses - Land Area (in hectares): N/A

Achievability Conclusions:

Yes, at this moment in time there are no known abnormal costs that will affect its viability, such as land contamination. The site is considered to be potentially achievable.

Overall Conclusions

The site is considered be potentially suitable, available and achievable subject to further assessment as part of the site selection process.



Site Reference: HR-12-18	Site Address: Land between Garden Cottage and Rosalia Cottage
Parish: Harpenden Rural	Site area (hectares): 0.58
Existing use: Agricultural / Vacant	
	nnables Lane lies to the south of the site, with two vellings are also located to the west and east. Open
Relevant Planning History	
No Relevant Planning History.	

Suitability

Absolute Constraints				
Ancient Woodland(s)*	No	Registered Parks & Garden(s)*	No	
Air Quality Management Area(s)*	No	Ancient Scheduled Monument(s)*	No	
Flood Zone 3B*	No	Site of Special Scientific Interest*	No	
Local Nature Reserves	No			
	Non-Absolut	e Constraints		
Listed Building(s)*	No	Flood Zone 2*	No	
Locally Listed Building(s)*	No	Flood Zone 3*	No	
Conservation Area*	No	Source Protection Inner Zone (SPZ1)	No	
Archeological Sites Subject to Recording Conditions	No	Source Protection Outer Zone (SPZ2)	No	
Archaeological Sites for Local Preservation	No	Source Protection Total Catchment Zone (SPZ3)	Yes	
Metropolitan Green Belt*	Yes	Existing Section 41 NERC Habitat Act 2006 (Cat 1)	No	
Tree Preservation Order(s)	No	Existing habitat not currently qualifying under S41 of the NERC Habitat Act 2006 (Cat 2)	Yes	
Public Open Space(s)	No	High priority for habitat creation (Cat 3A)	Yes	
Local Wildlife Sites	No	Medium priority for habitat creation (Cat 3B)	Yes	
Landscape Character Area(s)	Yes	Lower priority for habitat creation (Cat 3C)	No	
Minerals Safeguarding Area(s) - Brick	No	Regionally Important Geological and Geomorphological Sites	No	
Minerals Safeguarding Area(s) - Sand and Gravel	No			

Constraints shown on constraints map

Suitability Conclusions:

At this initial stage, the site is considered to be potentially suitable subject to absolute and non-absolute constraints being reasonably mitigated. Evidence base work, including a Green Belt Review, is underway and may change the site suitability in the future.

Availability

Landowner: Private

Site Promoter: Hunston Planning Limited (Jonathan Shreeves)

Availability Conclusions:

Yes. The site has been put forward through the 'call for sites' process, indicating it is available. Currently no known legal or land ownership issues are associated with the site preventing development from coming forward.

Achievability

Proposed Use: Housing

Estimated Delivery Timescale (housing): 1-5 years. (Delivery is subject to the site promoter providing evidence that the site will come forward in the first five years of the Local Plan. This evidence will need to respond to the definition of deliverable and evidence required to prove deliverability as set out in the NPPF and PPG).

Potential Number Of Homes: 20

Potential Employment - Land Area (in hectares): N/A

Potential Other Uses - Land Area (in hectares): N/A

Achievability Conclusions:

Yes, at this moment in time there are no known abnormal costs that will affect its viability, such as land contamination. The site is considered to be potentially achievable.

Overall Conclusions

The site is considered be potentially suitable, available and achievable subject to further assessment as part of the site selection process.

