

Image EDP 4: View of Sandridgebury house from the north, looking south. This also shows the well enclosed nature of its surroundings.



Image EDP 5: Longer view towards Sandridgebury from the east. None of the listed buildings can be seen, demonstrating its well-enclosed nature.



Image EDP 6: View of the Grade II* listed church of St Leonard, from its churchyard, looking north-west.



Image EDP 7: View of the relationship of the church to the 'historic core' of the village, looking southwest towards the site, which cannot readily be made out.



Image EDP 8: View towards the church across the northern part of the site from Sandridgebury Lane, looking east at a focal length of 50mm.



Image EDP 9: View towards the church across the northern part of the site from Sandridgebury Lane, looking north-east.



Image EDP 10: The Beeches Bottom Dyke scheduled monument lies in this area of woodland to the south of site, although this is not readily discernible, looking south-east.



Image EDP 11: View of Beeches Bottom Dyke from within the site, looking south. To the left is a level landscaped area to the back of 138 St Albans road where the dyke was identified through trenching. The now infilled stretch extends into the woodland. the site is level ground and does not form part of the scheduling but lies in an area of potential archaeology identified in the HER. No earthworks were noted in this area.



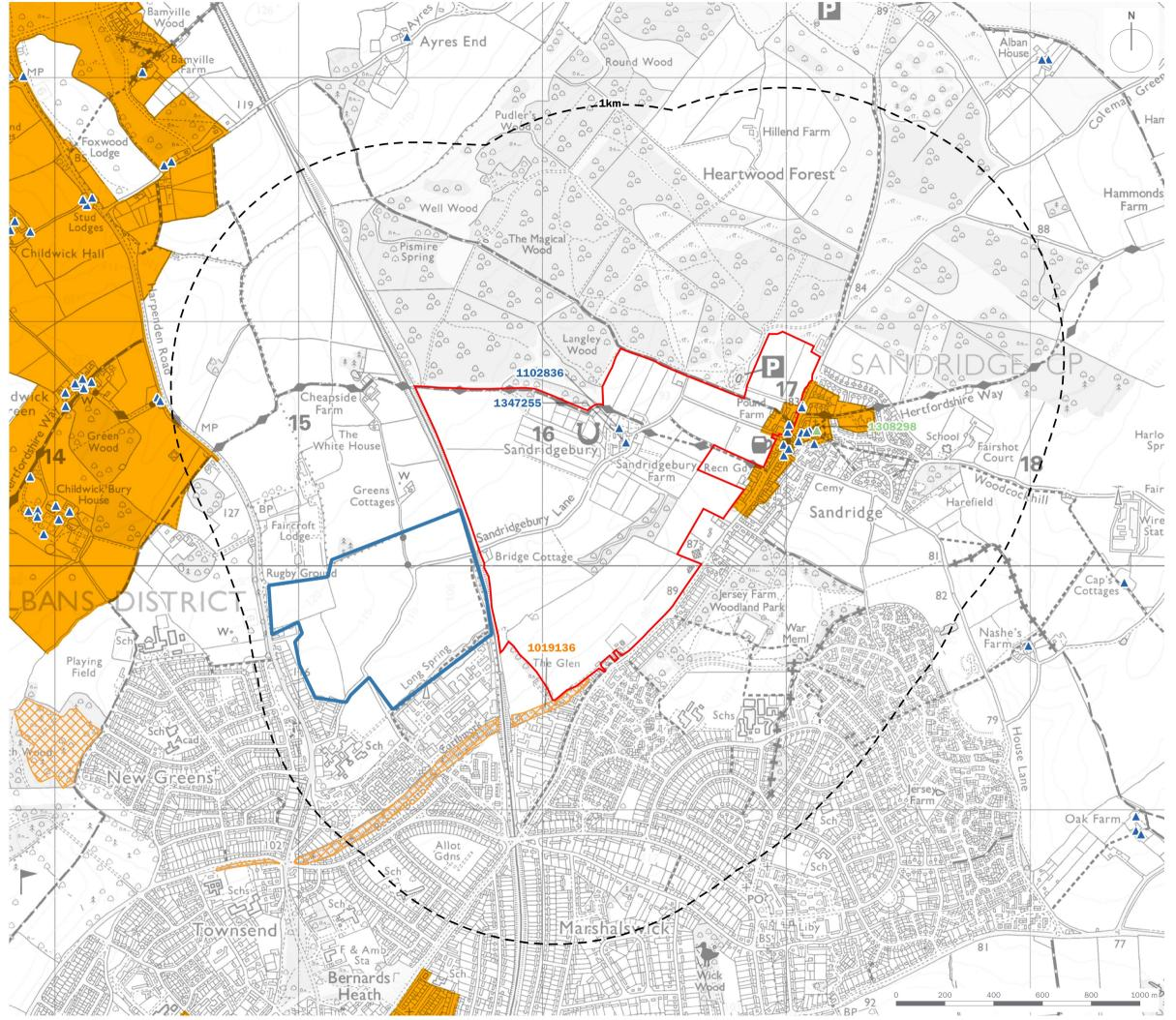
Image EDP 12: Broader view towards Beeches Bottom Dyke looking south. Showing the field within the site, and the rear of properties forming it setting along St Albans Road.

This page has been left blank intentionally

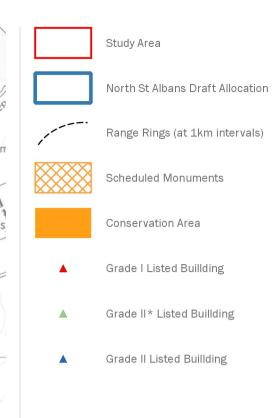
Plans

Plan EDP 1	Plan showing Designated Heritage Assets (edp6902_d001a 08 March 2021 EO/MM)
Plan EDP 2	Historic Environment Record Information (edp6902_d002a 08 March 2021 EO/MM)
Plan EDP 3	Extracts from Historic Mapping (edp6902_d003a 08 March 2021 E0/MM)

This page has been left blank intentionally



© The Environmental Dimension Partnership Ltd. © Crown copyright and database rights 2021 Ordnance Survey 0100031673





client

Lightwood Strategic

project title

Land at Sandridgebury Lane, St Albans

drawing title

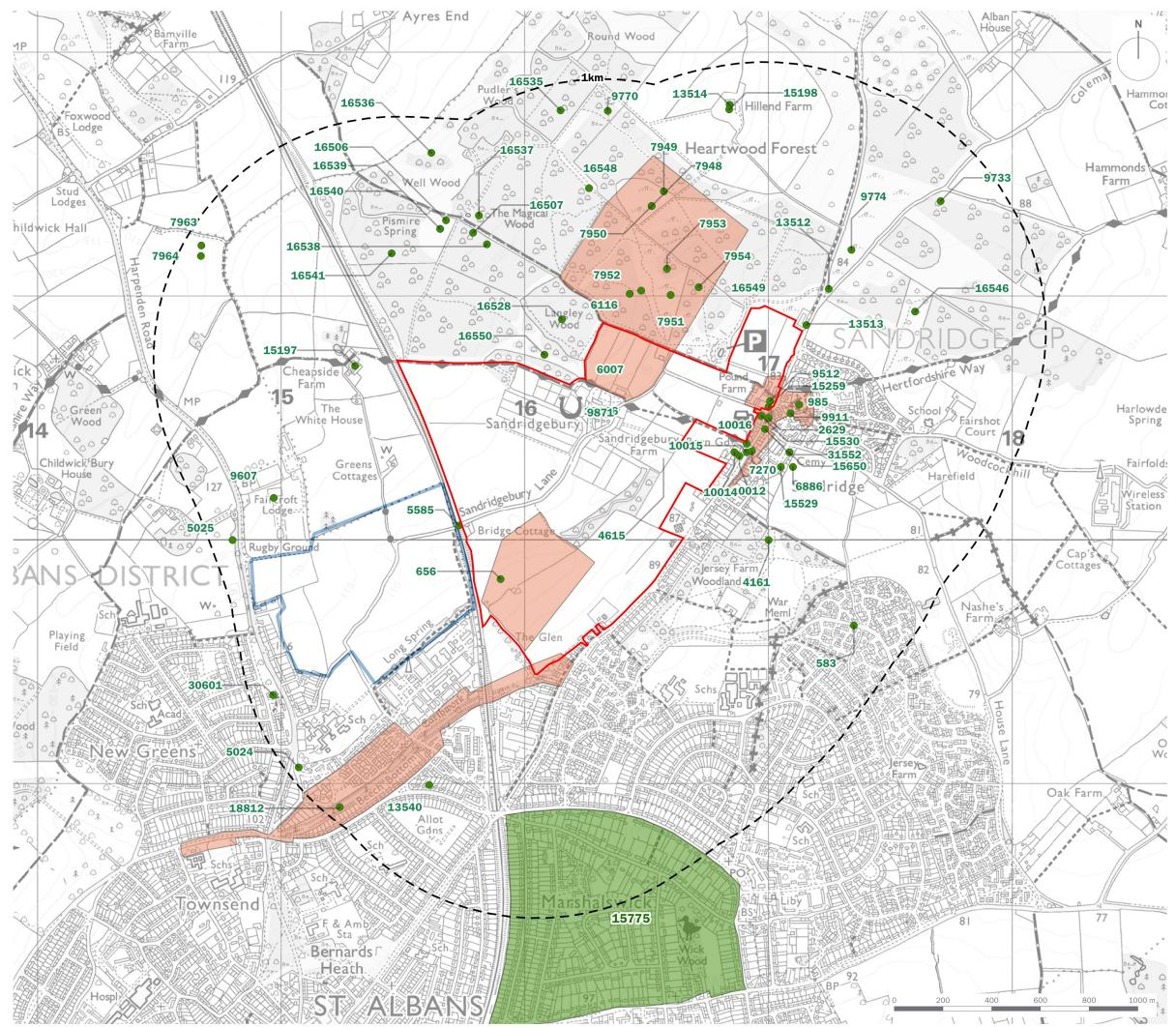
Plan EDP 1: Designated Heritage Assets

date	08 MARCH 2021	drawn by	EO
drawing number	edp6902_d001a	checked	MM
scale	1:15 ,000 @ A3	QA	RB



the environmental dimension partnership

Registered office: 01285 740427 - www.edp-uk.co.uk - info@edp-uk.co.uk



[©] The Environmental Dimension Partnership Ltd. © Crown copyright and database rights 2021 Ordnance Survey 0100031673

Study Area

North St Albans Draft Allocation

Range Rings (at 1km intervals)

Areas of Archaeoloigcal Significance



HER Monument

client

Lightwood Strategic

project title

Land at Sandridgebury Lane, St Albans

drawing title **Plan EDP 2: Historic Environment Record** Information

date scale

08 MARCH 2021 drawn by EO drawing number edp6902_d002a.qgz checked MM 1:15,000 @ A3 QA rb



the environmental dimension partnership

Registered office: 01285 740427 - www.edp-uk.co.uk - info@edp-uk.co.uk