

Appendix C Development Proposals

 CSA Environmental, Concept Masterplan, Land at Colney Heath, Drawing reference: CSA/3925/117, Rev: A (16 June 2022)





Appendix D Stakeholder Correspondence

- Environment Agency correspondence
- St Albans City and District Council correspondence
- Thames Water correspondence
- British Pipeline Agency correspondence

From: NET Enquiries
Sent: 17 March 2022 14:01

To: Riley, Yvonne

Subject: RE: HNL 253613NR - 220218/DJ05. Land at Tollgate Road - EA Data Request

Attachments: HNL 253613NR P4.pdf

Dear Yvonne

Enquiry regarding Product 4, 5, 6 & 7 for Land at Tollgate Road, 520865, 205496

Thank you for your enquiry which was received on 17 February 2022.

We respond to requests under the Freedom of Information Act 2000 and Environmental Information Regulations 2004.

Please note that the Flood Map for Planning map and the Assets and Defences map and data is available for you to view or download yourself, see the links below.

Name	Product 4
Description	Basic Flood Risk Assessment Map for Land at Tollgate Road, 520865, 205496
Licence	Open Government Licence
Information Warnings	None.
Information Warning - OS background mapping	The mapping of features provided as a background in this product is © Ordnance Survey. It is provided to give context to this product. The Open Government Licence does not apply to this background mapping. You are granted a non-exclusive, royalty free, revocable licence solely to view the Licensed Data for non-commercial purposes for the period during which the Environment Agency makes it available. You are not permitted to copy, sub-license, distribute, sell or otherwise make available the Licensed Data to third parties in any form. Third party rights to enforce the terms of this licence shall be reserved to OS.
Attribution	Contains Environment Agency information © Environment Agency and/or database rights.
	Contains Ordnance Survey data © Crown copyright 2017 Ordnance Survey 100024198.

The following information is not available under the Open Government Licence but we may be able to license it to you under the Environment Agency Conditional Licence:

P5, 6 & 7: https://ea.sharefile.com/d-sb27cace13bc469db

Name	Products 5, 6 and 7
Description	Upper Colne Flood Risk Mapping Study (Halcrow, 2010)
Licence	Environment Agency Conditional Licence
Conditions	1.0 You may use the Information for your internal or personal purposes and may only sublicense others to use it if you do so under a written licence which includes the terms of these conditions and the agreement and in particular may not allow any period of use longer than the period licensed to you.

	2.0 Notwithstanding the fact that the standard wording of the Environment Agency Conditional Licence indicates that it is perpetual, this Licence has a limited duration of 5 years at the end of which it will terminate automatically without notice.
	3.0 We have restricted use of the Information as a result of legal restrictions placed upon us to protect the rights or confidentialities of others. In this instance it is because of third party data. If you contact us in writing (this includes email) we will, as far as confidentiality rules allow, provide you with details including, if available, how you might seek permission from a third party to extend your use rights.
	4.1 The Information may contain some data that we believe is within the definition of "personal data" under the Data Protection Act 1998 but we consider that we will not be in breach of the Act if we disclose it to you with conditions set out in this condition and the conditions above. This personal data comprises names of individuals or commentary relating to property that may be owned by an individual or commentary relating to the activities of an individual.
	4.2 Under the Act a person who holds and uses or passes to others personal data is responsible for any compliance with the Act and so we have no option but to warn you that this means you have responsibility to check that you are compliant with the Act in respect of this personal data.
	5.0 The location of public water supply abstraction sources must not be published to a resolution more detailed than 1km2. Information about the operation of flood assets should not be published
	6.1 Where we have supplied model data which may include model inputs or outputs you agree to supply to the Environment Agency copies of any assessments/studies and related outputs, modifications or derivatives created pursuant to the supply to you of the Information, all of which are hereinafter referred to as "the Data".
	6.2 You agree, in the public interest to grant to the Environment Agency a perpetual royalty free non-exclusive licence to use the Data or any part thereof for its internal purposes or to use it in any way as part of Environment Agency derivative products which it supplies free of charge to others such as incorporation into the Environment Agency's Open Data mapping products.
Information Warnings	Please be aware that model data is not raw, factual or measured but comprises of estimations or modelled results based on the data available to us. This model has been designed for catchment wide flood risk mapping. It should be noted that it was not created to produce flood levels for specific development sites within the catchment. Modelled outlines take into account catchment wide defences.
Attribution	Contains Environment Agency information © Environment Agency and/or database rights.
	May contain Ordnance Survey data © Crown copyright 2017 Ordnance Survey 100024198.

However, you MUST first check the supporting information and the above link to determine if the conditions on use are suitable for your purposes. If they aren't, this information is not provided with a licence for use, and the data is provided for read right only.

For critical drainage you will need to speak to the Local Authority.

There are no projects for the local area. You can see the state and conditions for the defences in the links below. The details of the modelling will be in the P5, 6 & 7.

Here is the link to the climate change allowances: https://www.gov.uk/government/publications/peak-river-flow-climate-change-allowances-by-management-catchment

Further details about the Environment Agency information supplied can be found on the GOV.UK website:

https://www.gov.uk/browse/environment-countryside/flooding-extreme-weather

If you have requested this information to help inform a development proposal, then you should note the information on GOV.UK on the use of Environment Agency Information for Flood Risk Assessments

https://www.gov.uk/planning-applications-assessing-flood-risk https://www.gov.uk/government/publications/pre-planning-application-enquiry-form-preliminary-opinion

Data Available Online

Many of our flood datasets are available online:

- Flood Map For Planning (<u>Flood Zone 2</u>, <u>Flood Zone 3</u>, <u>Flood Storage Areas</u>, <u>Flood Defences</u>, <u>Areas Benefiting from Defences</u>)
- Risk of Flooding from Rivers and Sea
- Historic Flood Map
- Assets and Defences
- Current Flood Warnings

Please get in touch if you have any further queries or contact us within two months if you'd like us to review the information we have sent.

Kind regards,

Naoimh Richardson Customers and Engagement Officer

Environment Agency, Hertfordshire and North London Alchemy, Bessemer Road, Welwyn Garden City, Hertfordshire, AL7 1HE

Working days: Monday to Friday 7am – 3pm

Pronouns: she/her (why is this here?)







Information in this message may be confidential and may be legally privileged. If you have received this message by mistake, please notify the sender immediately, delete it and do not copy it to anyone else. We have checked this email and its attachments for viruses. But you should still check any attachment before opening it. We may have to make this message and any reply to it public if asked to under the Freedom of Information Act, Data Protection Act or for litigation. Email messages and attachments sent to or from any Environment Agency address may also be accessed by someone other than the sender or recipient, for business purposes.

From: Planning Policy (SADC)

To: Riley, Yvonne

Cc: Soderberg, Asa; Bakopoulou, Christina

Subject: RE: Land at Tollgate Road - SACDC Data Request

Date: 17 February 2022 16:08:15

Attachments: <u>image008.png</u>

image015.png image002.png image003.png image004.png image005.jpg

Dear Yvonne,

Thank you for your email.

You can view the current adopted Local Plan, The District Local Plan Review 1994 (saved policies) at the link below:

https://www.stalbans.gov.uk/current-local-plan

The Council is preparing a new draft Local Plan and supporting evidence base. You can view the environment section of the draft evidence base (which includes the South West Hertfordshire Level 1 Strategic Flood Risk Assessment) at the links below:

https://www.stalbans.gov.uk/environment-documents

https://www.stalbans.gov.uk/evidence-base

Hertfordshire County Council are the Lead Local Flood Authority covering St Albans District, please see links below for further information:

https://www.hertfordshire.gov.uk/services/recycling-waste-and-environment/water/flooding-in-hertfordshire.aspx

https://www.hertfordshire.gov.uk/services/recycling-waste-and-environment/water/managing-flood-risks.aspx

I hope this helps to answer your queries.

Best wishes,

David

David Mosco

Spatial Planning Assistant Planning and Building Control

St Albans City and District Council

01727 866100 Ext: 9331

Council general home page: www.stalbans.gov.uk

Working pattern: Monday, Wednesday, Thursday and Friday

From: Riley, Yvonne [
Sent: 17 February 2022 15:32

To: Planning Policy (SADC)

Cc: Soderberg, Asa ; Bakopoulou, Christina

Subject: Land at Tollgate Road - SACDC Data Request

CAUTION: This email originated from outside of the organisation. Do not click links or open attachments unless you recognise the sender and know the content is safe.

To whom it may concern,

Hopefully you can be of assistance. Stantec has been commissioned to undertake a Flood Risk Assessment and Drainage Strategy (both Surface Water and Foul) to support an outline planning application for the site of Land at Tollgate Road, Colney Heath, shown in the attached location plan. The site will comprise of a residential development and has an approximate grid reference of 520865E, 205496N.

The online Flood Map for Planning shows that the majority of the site is located within Flood Zone 1. However, a route along the western part of the site falls within Flood Zone 3. The majority of the site is located within areas of very low risk of surface water flooding, with some pockets of medium and high risk of surface water flooding. A route along the western boundary of the site, is showing to be at high risk of surface water flooding.

We have also requested information from the Environment Agency, Hertfordshire County Council, and Thames Water but we would be very grateful for the following information where available:

- Any records of flooding in the vicinity of the site.
- Any maps or information on surface water flood risk other than those held by the Environment Agency.
- As above for groundwater flood risk.
- Maps or information regarding local land drainage systems.
- As above for highway drainage systems.
- Information on the local strategy for dealing with surface water.
- Any information on infiltration drainage potential at the site.
- Types of SuDS likely to be acceptable for adoption.
- Any runoff restrictions that may apply at this location (over and above requirements set out in NPPF) e.g. Critical Drainage Areas.
- Anything else you feel is relevant that an FRA would need to consider.

We would also be interested in your current policy with regards to the new EA climate change guidance.

We look forward to your reply at your earliest convenience. Meanwhile, if you have any queries, please do not hesitate to get in touch using the contact details below.

Kind regards,

Yvonne

Graduate Engineer

Waterloo House, Victoria Square, Birmingham, B2 5TB




Please consider the environment before printing this email.

The content of this email is the confidential property of Stantec and should not be copied, modified, retransmitted, or used for any purpose except with Stantec's written authorization. If you are not the intended recipient, please delete all copies and notify us immediately.

Disclaimer: The content of this email is the confidential property of Stantec and should not be copied, modified, retransmitted, or used for any purpose except with Stantec's written authorization. If you are not the intended recipient, please delete all copies and notify us immediately. This communication may come from a variety of legal entities within or associated with the Stantec group. For a full list of details for these entities please see our website at www.stantec.com. Where business communications relate to the Stantec UK Limited entity, the registered office is Kingsmead Business Park, London Road, High Wycombe, Buckinghamshire HP11 1JU Tel: 01494 526240 and the company is registered in England as registration number 01188070.

Do you have a 'MyStAlbans' District Account?

To register, just go to www.stalbans.gov.uk/mystalbansdistrictaccount to access a personalised online account that gives you instant access to lots of useful council services, wherever you live in the District.



****Disclaimer****

The information in this message should be regarded as Private and is intended for the addressee only unless explicitly stated. If you have received this message in error it must be deleted and the sender notified.

The views expressed in this message are personal and not necessarily

those of St Albans City and District Council unless explicitly stated. Please be aware that emails sent to or received from St Albans City and District Council may be intercepted and read by the council. Interception will only occur to ensure compliance with council policies or procedures or regulatory obligations, to prevent or deter crime, or for the purposes of essential maintenance or support of the email system.

Please note for the time being during the Covid-19 pandemic, the Council will accept service by email.

The personal information you provide will be held in accordance with the General Data Protection Regulation (GDPR) and the Council's Data Protection Policy. You can find more information about how we will handle your personal information in our privacy notice: <u>Privacy Notice</u>



Mrs Emma Thornes

STANTEC

11 Prospect Court, Courteenhall Road, Blisworth, Northamptonshire, NN7 3DG



30 March 2022

Pre-planning enquiry: Confirmation of sufficient capacity

Site: Land South of Tollgate Road, Colney Heath, Hertfordshire - AL4 0PY

Dear Emma,

Thank you for providing information on your proposed development.

Existing site: Greenfield site.

Proposed site: Housing (150 units).

Proposed foul water discharge by gravity (75 units) and remaining by pumped discharge at 3.8 l/s into manhole TL20058601.

Proposed surface water discharge to nearby watercourse.

We're pleased to confirm that there will be sufficient foul water capacity in our sewerage network to serve your development.

This confirmation is valid for 12 months or for the life of any planning approval that this information is used to support, to a maximum of three years.

You'll need to keep us informed of any changes to your design – for example, an increase in the number or density of homes. Such changes could mean there is no longer sufficient capacity.

What happens next?

Please make sure you submit your connection application, giving us at least 21 days' notice of the date you wish to make your new connection/s.

If you've any further questions, please contact me on 07747 647 155.

Kind Regards

Zaid Kazi

Developer Services – Major Projects, Project Engineer

Get advice on making your sewer connection correctly at connectright.org.uk Clearwater Court, Vastern Road, Reading, RG1 8DB

Find us online at developers.thameswater.co.uk

From: Thornes, Emma

Sent: 24 February 2022 10:34

To: Soderberg, Asa; Truslove, Lawrence; Chapman, Jo

Subject: FW: BPA Affected Consultation 2022-4030 ~ New Development - Tollgate Road ~

3925-105 CRM:0039300

Attachments: 3925_109_A Red Line Location Plan.pdf; Map_2022-4030.pdf

Importance: High

A bit more detail on the oil pipeline below.

Kind regards,

Emma Thornes TMIET

Principal Technician 11 Prospect Court Courteenhall Road Blisworth Northampton NN7 3DG United Kingdom

My working days are Tuesday to Thursday





The content of this email is the confidential property of Stantec and should not be copied, modified, retransmitted, or used for any purpose except with Stantec's written authorisation. If you are not the intended recipient, please delete all copies and notify us immediately.

From: Lands

Sent: 24 February 2022 10:22

Cc: Kevin Padley-Knight; Adam Cruickshank

Subject: FW: BPA Affected Consultation 2022-4030 ~ New Development - Tollgate Road ~ 3925-105 CRM:0039300

Importance: High

To: Thornes, Emma

To Emma.

Thank you for your enquiry, please see blow for details requested.

The pipeline on the is site is a UKOP - Thames Mersey Pipeline - Epping to Hemel Junction Section.

Diameter - 14" NB 350mm Approx. Depth - 0.9m 3ft

Appropriating Pressure - 1200 psi

Capacity - 9181 m3 Nominal Wall - 7.14mm Material – Steel API 5L X52

Contents - Multiproduct - Diesel; Petrol; Kerosine and Jet A1.

The easement of these pipelines is 6m, 3 metres each side of the pipeline.

No buildings can be located within the pipeline easement and Heavy vehicle crossing points to be approved before use across the easement.

All development proposal must be agreed prior to commencement with BPA.

Below are the basic guidelines to safe working with the pipelines. This guidance can also be found on the PLX letter you were sent and in the special requirements booklet provided.

- Before any work (including hand trial holes) starts in the vicinity, a BPA Technician must locate and mark the pipeline(s) on site.
- All works within 6m of the pipeline require prior approval by BPA and a BPA Technician must supervise all
 works within 6m of the pipeline(s). The technician will determine whether a written method statement is
 necessary before any works proceed.
- Heavy vehicle crossing points to be approved before use across the easement.
- Any works involving the exposure of the pipeline/s requires a continuous site presence until backfilled (this
 may mean a security arrangement out of hours).
- BPA may require proof of liability insurance depending on the proposed works.
- · Utility crossings may require a formal crossing consent
- No buildings can be located within the pipeline easement.

When planning works which involve crossing or working within the easement of the pipeline, the following will be requested before works can start:

- A confirmed or proposed programmed start date for the works
- · A detailed description of the proposed works
- A plan of the work area
- Drawings and a method statement for the written approval of BPA.

I hope the information provided has helped with your request.

Regards

Nicki

From: Thornes, Emma

Sent: 23 February 2022 15:08

To: Lands

Cc: Nicki Farenden

Subject: RE: BPA Affected Consultation 2022-4030 ~ New Development - Tollgate Road ~ 3925-105 CRM:0039300

CAUTION: This email originated from outside of the organisation. Do not click links or open attachments unless you recognize the sender and know the content is safe.

Hello

Please could you give me the pipeline details, size, material, contents, and the building restrictions associated with the it at the proposed site location.

Thanks, Emma

Kind regards,

Emma Thornes TMIET

Principal Technician 11 Prospect Court Courteenhall Road Blisworth Northampton NN7 3DG United Kingdom

My working days are Tuesday to Thursday





The content of this email is the confidential property of Stantec and should not be copied, modified, retransmitted, or used for any purpose except with Stantec's written authorisation. If you are not the intended recipient, please delete all copies and notify us immediately.

From: Lands

Sent: 21 February 2022 08:57

To: Thornes, Emma

Subject: FW: BPA Affected Consultation 2022-4030 ~ New Development - Tollgate Road ~ 3925-105 CRM:0039300

Dear Emma Thornes

BPA Pipelines - Affected Consultation

Our Ref	2022-4030					
Your Ref	3925-105					
Linesearch Ref						
	520904 205463					
Location	Tollgate Road Colney Heath					
Work Description	Proposed Development site					
Technician Area	Mid-South					

Thank you for your enquiry regarding the work at the above location.

Your proposed works are in close proximity to a high pressure pipeline system operated by BPA. Please find attached our GIS map. Before any work (including hand trial holes) starts on site you must consult with BPA. Email **Nicki Farenden at** to arrange a free site meeting with one of our Technicians.

Your safety is paramount to BPA. In order to protect you from potential injury or death we ask that this safety information is passed to the person that will be carrying out the work.

BPA regularly monitor the pipelines and we ask that the following procedures are observed:

- Before any work (including hand trial holes) starts in the vicinity, a BPA Technician must locate and mark the pipeline(s) on site.
- All works within 6m of the pipeline require prior approval by BPA and a BPA Technician must supervise all works within 6m of the pipeline(s). The technician will determine whether a written method statement is necessary before any works proceed
- BPA require a minimum of 7 days' notice to arrange supervision (under normal circumstances).
- Heavy vehicle crossing points to be approved before use across the easement.
- Any works involving the exposure of the pipeline/s requires a continuous site presence until backfilled (this may mean a security arrangement out of hours).
- BPA may require proof of liability insurance depending on the proposed works.
- · Utility crossings may require a formal crossing consent
- No buildings can be located within the pipeline easement.
- BPA do not charge for the first three days of supervision (this includes site meetings). After that, BPA will charge for any future supervision.

When planning works which involve crossing or working within the easement of the pipeline, the following will be requested before works can start:

- A confirmed or proposed programmed start date for the works
- A detailed description of the proposed works
- A plan of the work area

Drawings and a method statement for the written approval of BPA.

For more information about working in close proximity to pipelines please visit http://www.linewatch.co.uk/downloads.php.

Please quote BPA Reference number 2022-4030 in all correspondence.

Yours sincerely

Lands Department



+44 (0)7766 781297
| lands@bpa.co.uk

British Pipeline Agency Limited
BPA Head Office • 5-7 Alexandra Road
Hemel Hempstead • Hertfordshire • HP2 5BS • UK
www.bpa.co.uk

----- Original Message -----

From: Emma Thornes

Received: Thu Jan 20 2022 10:52:25 GMT+0000 (Greenwich Mean Time)

To: Lands

Subject: Tollgate Road, Colney Heath - BPA

CAUTION: This email originated from outside of the organisation. Do not click links or open attachments unless you recognize the sender and know the content is safe.

Hello

Please could you send me the asset records for any apparatus within the vicinity of the proposed development site at Tollgate Road, Colney Heath.

OS X (Eastings) 520904 OS Y (Northings) 205463

Nat Grid TL209054 / TL2090405463

Nearest Post Code AL4 0PY

Thank you.

Kind regards,

Emma Thornes TMIET

Principal Technician 11 Prospect Court Courteenhall Road Blisworth Northampton NN7 3DG United Kingdom

My working days are Tuesday to Thursday

The content of this email is the confidential property of Stantec and should not be copied, modified, retransmitted, or used for any purpose except with Stantec's written authorisation. If you are not the intended recipient, please delete all copies and notify us immediately.

Disclaimer: The content of this email is the confidential property of Stantec and should not be copied, modified, retransmitted, or used for any purpose except with Stantec's written authorization. If you are not the intended recipient, please delete all copies and notify us immediately. This communication may come from a variety of legal entities within or associated with the Stantec group. For a full list of details for these entities please see our website at www.stantec.com. Where business communications relate to the Stantec UK Limited entity, the registered office is Kingsmead Business Park, London Road, High Wycombe, Buckinghamshire HP11 1JU Tel: 01494 526240 and the company is registered in England as registration number 01188070. This transmission is intended solely for the addressee(s) and may be confidential. If you are not the named addressee, or if the message has been addressed to you in error, you must not read, disclose, reproduce, distribute or use this transmission. Delivery of this message to any person other than the named addressee is not intended in any way to waive confidentiality. If you have received this transmission in error please contact the sender and delete the message.

BPA is a trading name of British Pipeline Agency Limited. 5-7 Alexandra Road, Hemel Hempstead, Herts, HP2 5BS. Registered in England and Wales, registered number 1228157.

Disclaimer: The content of this email is the confidential property of Stantec and should not be copied, modified, retransmitted, or used for any purpose except with Stantec's written authorization. If you are not the intended recipient, please delete all copies and notify us immediately. This communication may come from a variety of legal entities within or associated with the Stantec group. For a full list of details for these entities please see our website at www.stantec.com. Where business communications relate to the Stantec UK Limited entity, the registered office is Kingsmead Business Park, London Road, High Wycombe, Buckinghamshire HP11 1JU Tel: 01494 526240 and the company is registered in England as registration number 01188070.

This transmission is intended solely for the addressee(s) and may be confidential. If you are not the named addressee, or if the message has been addressed to you in error, you must not read, disclose, reproduce, distribute or use this transmission. Delivery of this message to any person other than the named addressee is not intended in any way to waive confidentiality. If you have received this transmission in error please contact the sender and delete the message.

BPA is a trading name of British Pipeline Agency Limited. 5-7 Alexandra Road, Hemel Hempstead, Herts, HP2 5BS. Registered in England and Wales, registered number 1228157.



Reproduced from Ordnance Survey Maps with the permission of the controller of Her Majesty's Stationery Office.

© Crown Copyright Reserved. License Number 100017560.

The data provided on this plan is indicative only. It may not be accurate and should not be relied upon. The actual pipeline location will require confirmation on site by BPA staff.

BPA Reference Number: 2022-4030

Scale: 1:10,000

BPA Pipelines

— тк

5-7 Alexandra Road Hemel Hempstead Herts HP2 5BS United Kingdom Tel: 44(0)1442 242200 Fax: 44(0)1442 214077 business@bpa.co.uk www.bpa.co.uk



 From:
 Kevin Padley-Knight

 To:
 Bakopoulou, Christina

 Cc:
 Thornes, Emma

Subject: RE: Tollgate Road, Colney Heath surface water drainage proposals ~ 2022-4030

Date: 26 May 2022 15:17:36

Attachments: image003.png

image006.png image007.png image008.png image009.png image010.png image011.png

Hi Christina

Thanks for this – sometimes it's easier to see something visual!

Any works within the pipeline easement will need supervising, and RAMS will need to be accepted by our Engineering department prior.

The new pipes will need at least 600mm clearance over our pipeline, and if they are 300mm or more in diameter then a crossing consent will also be required for them. Note that this is a legal process and will take at least 3 months to be processed, and all documentation (RAMS, cross sectional drawings etc) will need to be in place at the beginning of the process. Therefore the sooner you can confirm the diameters the quicker we can get on with processing this if it is required.

Hope that helps

Kind regards Kevin Padley-Knight Landowner Services Manager



From: Bakopoulou, Christina

Sent: 26 May 2022 14:40 **To:** Kevin Padley-Knight

Cc: Thornes, Emma

Subject: Tollgate Road, Colney Heath surface water drainage proposals

CAUTION: This email originated from outside of the organisation. Do not click links or open attachments unless you recognize the sender and know the content is safe.

Hi Kevin.

Thank you for your time on the phone this morning.

I'm sending you a sketch of our drainage proposals for the site by Tollgate Road, in Colney Heath (Easting: 520872, Northing: 205521)

As you can see we'd need to proposed two new surface water pipes, which would have to cross the BPA pipeline, and will eventually discharge to the River Colne.

Please let me know if you've got any additional thoughts on it.

Kind regards, Christina

Christina Bakopoulou MEng MSc PhD GMICE

Senior Engineer



Stantec 3rd Floor 50-60 Station Road Cambridge CB1 2JH UNITED KINGDOM



The content of this email is the confidential property of Stantec and should not be copied, modified, retransmitted, or used for any purpose except with Stantec's written authorization. If you are not the intended recipient, please delete all copies and notify us immediately.

Please consider the environment before printing this email.

Disclaimer: The content of this email is the confidential property of Stantec and should not be copied, modified, retransmitted, or used for any purpose except with Stantec's written authorization. If you are not the intended recipient, please delete all copies and notify us immediately. This communication may come from a variety of legal entities within or associated with the Stantec group. For a full list of details for these entities please see our website at www.stantec.com. Where business communications relate to the Stantec UK Limited entity, the registered office is Kingsmead Business Park, London Road, High Wycombe, Buckinghamshire HP11 1JU Tel: 01494 526240 and the company is registered in England as registration number 01188070.

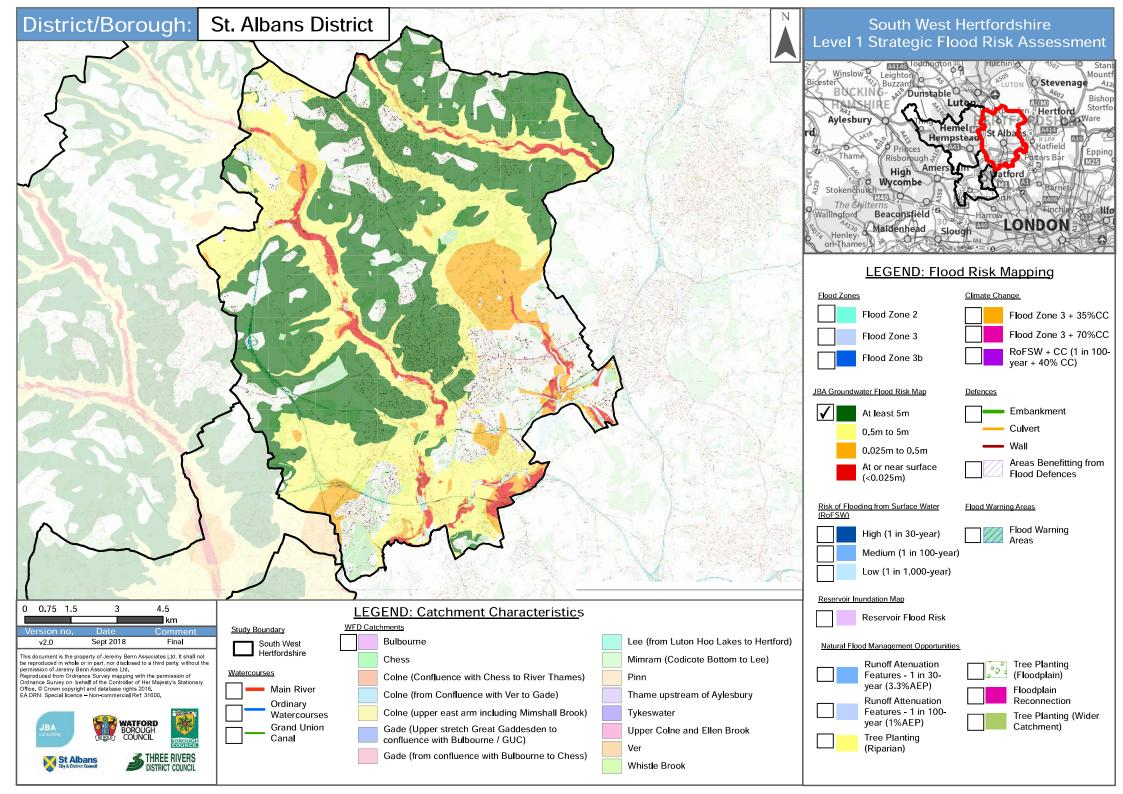
This transmission is intended solely for the addressee(s) and may be confidential. If you are not the named addressee, or if the message has been addressed to you in error, you must not read, disclose, reproduce, distribute or use this transmission. Delivery of this message to any person other than the named addressee is not intended in any way to waive confidentiality. If you have received this transmission in error please contact the sender and delete the message.

BPA is a trading name of British Pipeline Agency Limited. 5-7 Alexandra Road, Hemel Hempstead, Herts, HP2 5BS. Registered in England and Wales, registered number 1228157.



Appendix E HCC Extracts

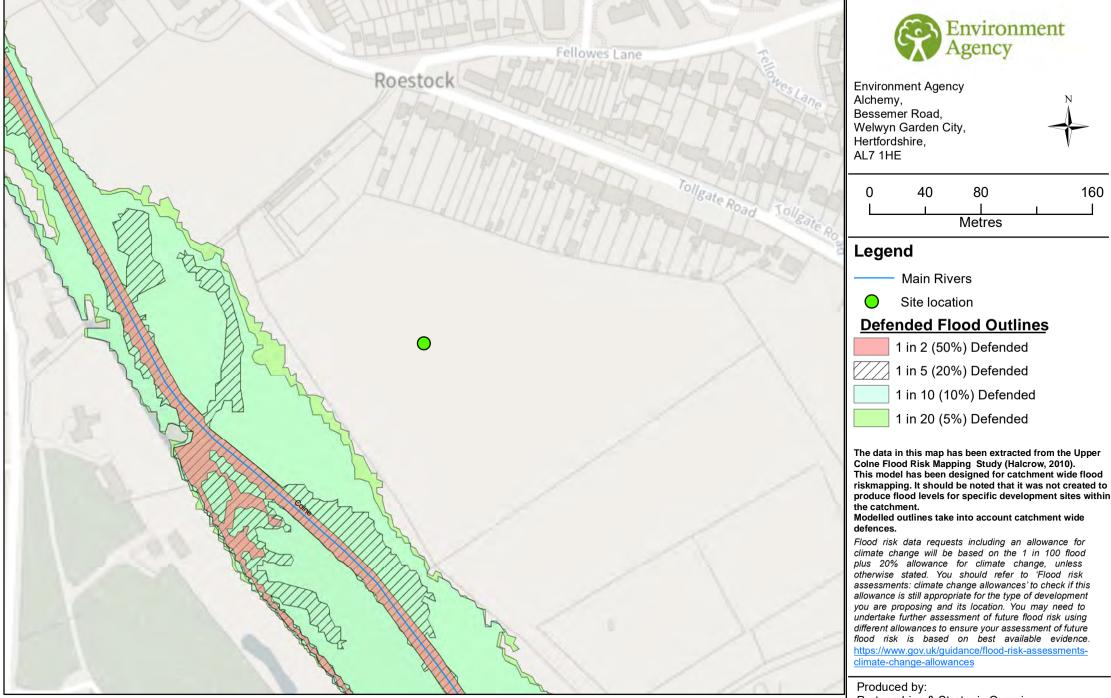
Hertfordshire County Council Groundwater flooding map extract





Appendix F Environment Agency Modelling

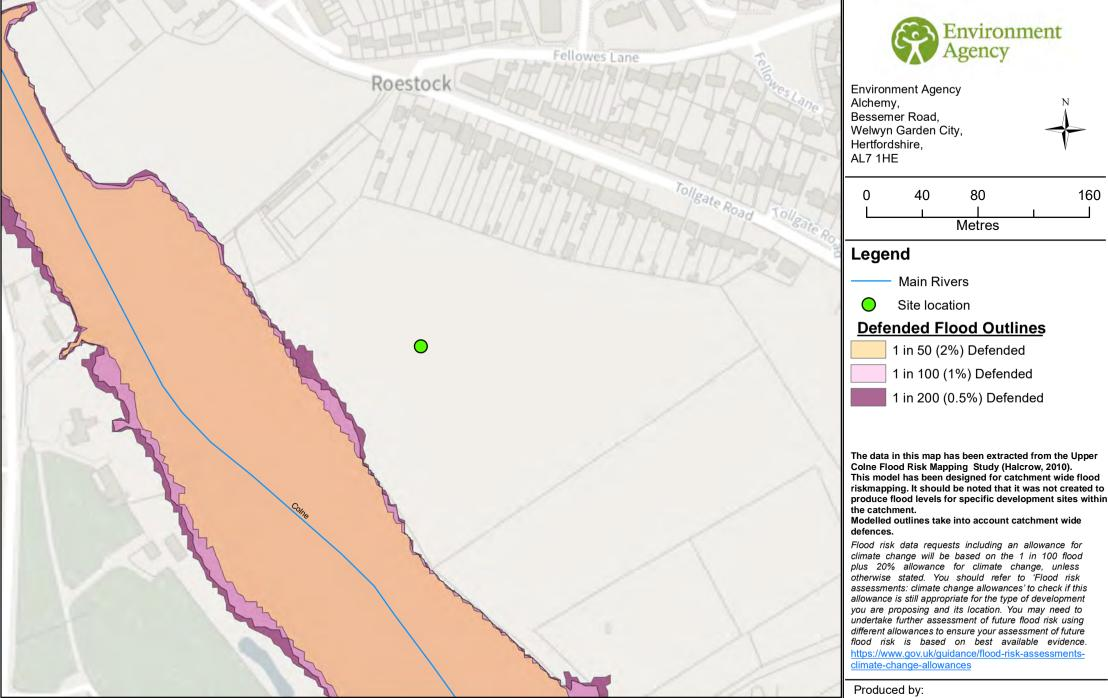
• Environment Agency Product 4



This map is based upon Ordnance Survey Material with the permission of Ordnance Survey on behalf of the controller of Her Majesty's Stationery Office Crown Copyright.

Unauthorised reproduction infringes Crown Copyright and may lead to prosecution or civil proceedings. Environment Agency 100024198, 2022

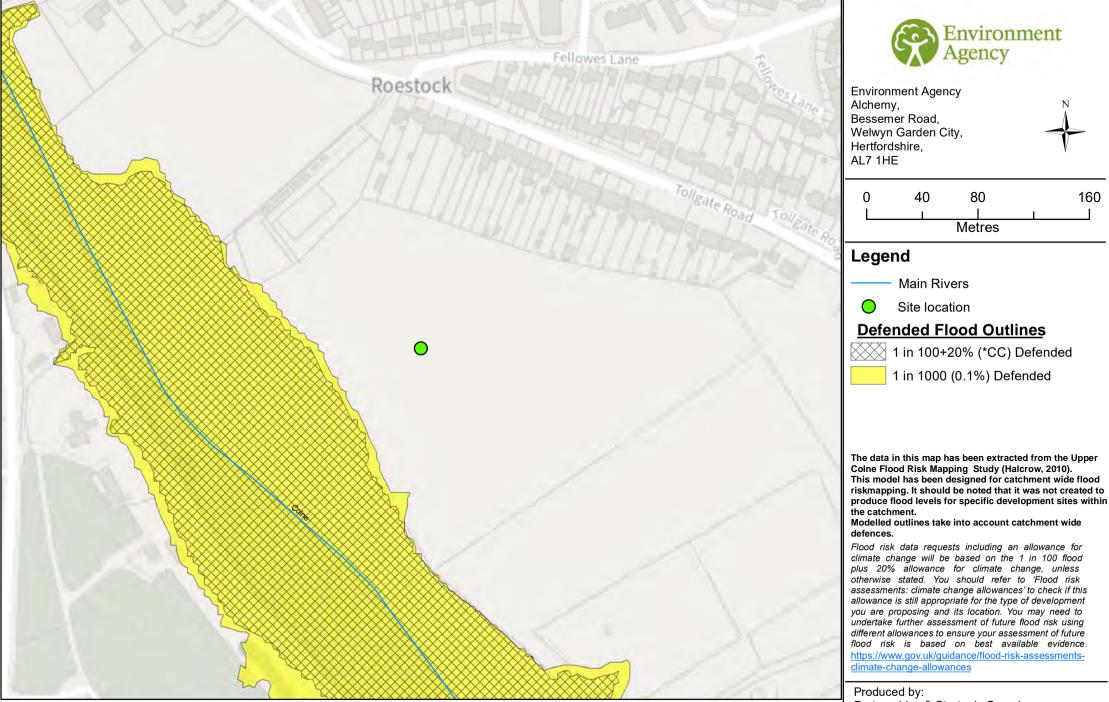
Produced by:
Partnerships & Strategic Overview,
Hertfordshire & North London



This map is based upon Ordnance Survey Material with the permission of Ordnance Survey on behalf of the controller of Her Majesty's Stationery Office Crown Copyright.

Unauthorised reproduction infringes Crown Copyright and may lead to prosecution or civil proceedings. Environment Agency 100024198, 2022

Produced by: Partnerships & Strategic Overview, Hertfordshire & North London



This map is based upon Ordnance Survey Material with the permission of Ordnance Survey on behalf of the controller of Her Majesty's Stationery Office Crown Copyright. Unauthorised reproduction infringes Crown Copyright and may lead to prosecution or civil proceedings. Environment Agency 100024198, 2022

Partnerships & Strategic Overview, Hertfordshire & North London

160

Environment Agency ref: HNL 253613 NR

The following information has been extracted from the Upper Colne Flood Risk Mapping Study (Halcrow, 2010)

Flood risk data requests including an allowance for climate change will be based on the 1 in 100 flood plus 20% allowance for climate change, unless otherwise stated. You should refer to 'Flood risk assessments: climate change allowances' to check if this allowance is still appropriate for the type of development you are proposing and its location. You may need to undertake further assessment of future flood risk using different allowances to ensure your assessment of future flood risk is based on best available evidence.

https://www.gov.uk/guidance/flood-risk-assessments-climate-change-allowances

Caution:

This model has been designed for catchment wide flood risk mapping. It should be noted that it was not created to produce flood levels for specific development sites within the catchment.

All flood levels are given in metres Above Ordnance Datum (mAOD) All flows are given in cubic metres per second (cumecs)

Based on an understanding of the data used to develop the hydraulic and hydrological model, and the resolution of hydrological and hydraulic representation, a confidence score of 1 (high) to 5 (low) was attributed to model results within different reaches of the Upper Colne catchment for each of the following four aspects and an average produced to provide an overall confidence score.

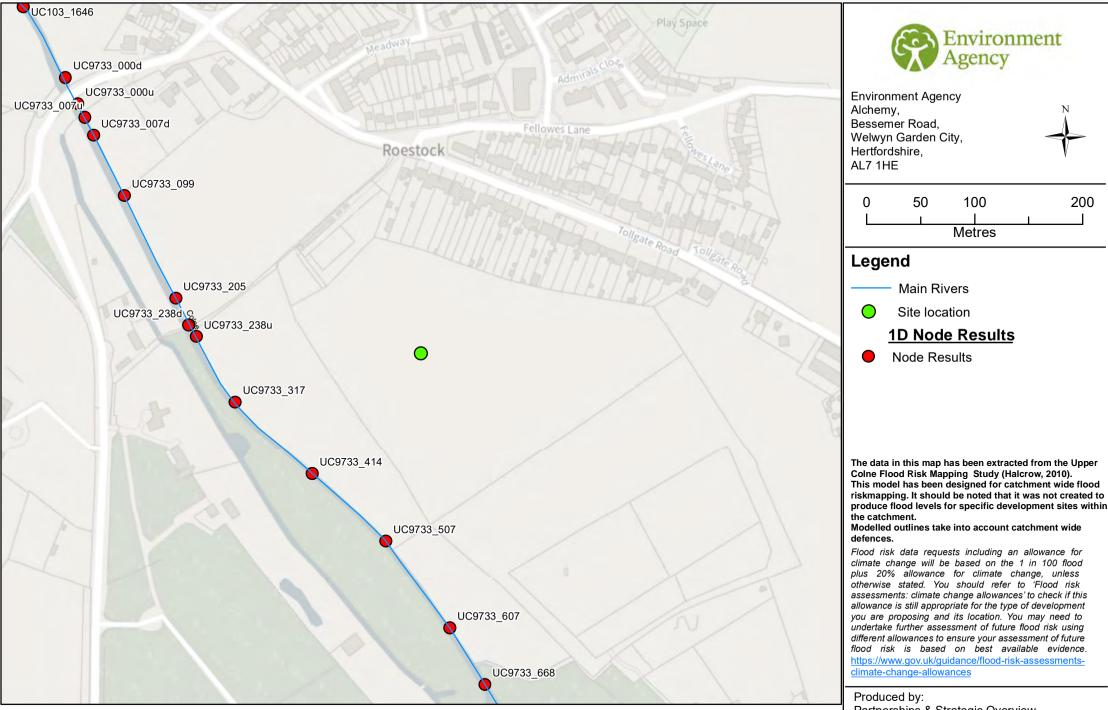
- Hydrological Data
- Hydrological Analysis
- Hydraulic Data
- Hydraulic Analysis

MODELLED FLOOD LEVEL

			Return Period									
Node Label	Easting	Northing	2 yr	5 yr	10 yr	20yr	50yr	100yr	100yr +20%	200yr	1000yr	Confidence
UC9733_668	520924	205190	71.02	71.14	71.46	71.54	71.68	71.81	71.95	71.89	72.15	3
UC9733_607	520892	205243	70.97	71.08	71.41	71.49	71.63	71.76	71.91	71.85	72.12	3
UC9733_507	520832	205323	70.87	70.98	71.30	71.39	71.54	71.68	71.84	71.77	72.07	3
UC9733_414	520764	205385	70.70	70.84	71.20	71.30	71.47	71.62	71.79	71.72	72.03	3
UC9733_317	520693	205451	70.53	70.68	71.11	71.21	71.39	71.55	71.73	71.66	71.99	3
UC9733_238u	520657	205512	70.45	70.59	71.01	71.13	71.33	71.50	71.69	71.61	71.96	3
UC9733_238d	520650	205522	70.45	70.59	70.98	71.10	71.31	71.48	71.68	71.60	71.95	3
UC9733_205	520638	205547	70.39	70.53	70.96	71.08	71.29	71.47	71.67	71.58	71.94	3
UC9733_099	520590	205642	70.25	70.38	70.77	70.90	71.13	71.33	71.56	71.47	71.85	3
UC9733_007u	520554	205714	70.17	70.29	70.67	70.80	71.03	71.24	71.50	71.40	71.82	3
UC9733_007d	520562	205698	70.11	70.25	70.62	70.75	70.98	71.20	71.48	71.37	71.80	3
UC9733_000u	520547	205727	70.10	70.23	70.55	70.66	70.83	71.00	71.22	71.13	71.54	3
UC9733_000d	520536	205751	70.09	70.23	70.54	70.64	70.78	70.91	71.06	71.00	71.27	3
UC103_1646	520497	205816	69.88	70.00	70.41	70.52	70.66	70.82	70.99	70.92	71.22	3

MODELLED FLOWS

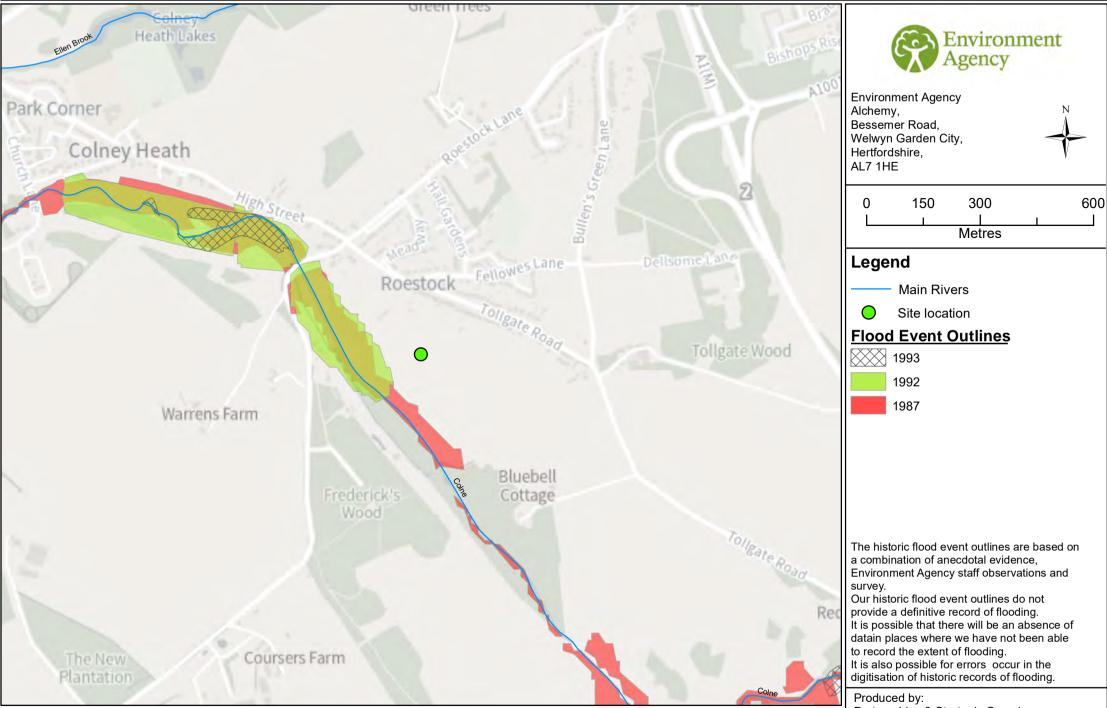
				Return Period								
Node Label	Easting	Northing	2 yr	5 yr	10 yr	20yr	50yr	100yr	100yr +20%	200yr	1000yr	Confidence
UC9733_668	520924	205190	4.58	6.07	14.79	18.67	26.65	34.52	43.67	39.90	55.94	3
UC9733_607	520892	205243	4.58	6.07	14.79	18.67	26.64	34.51	43.65	39.88	55.89	3
UC9733_507	520832	205323	4.58	6.07	14.79	18.66	26.63	34.50	43.62	39.85	55.83	3
UC9733_414	520764	205385	4.57	6.07	14.77	18.65	26.62	34.49	43.58	39.83	55.77	3
UC9733_317	520693	205451	4.57	6.06	14.77	18.64	26.61	34.48	43.54	39.80	55.70	3
UC9733_238u	520657	205512	4.57	6.06	14.76	18.64	26.61	34.47	43.52	39.78	55.65	3
UC9733_238d	520650	205522	4.57	6.06	14.76	18.64	26.61	34.47	43.52	39.78	55.65	3
UC9733_205	520638	205547	4.57	6.06	14.76	18.63	26.60	34.47	43.51	39.77	55.64	3
UC9733_099	520590	205642	4.57	6.06	14.75	18.63	26.60	34.45	43.48	39.75	55.60	3
UC9733_007u	520554	205714	4.57	6.06	14.75	18.63	26.59	34.44	43.46	39.74	55.56	3
UC9733_007d	520562	205698	4.57	6.06	14.75	18.63	26.59	34.44	43.46	39.74	55.56	3
UC9733_000u	520547	205727	4.57	6.06	14.75	18.63	26.59	34.44	43.46	39.73	55.56	3
UC9733_000d	520536	205751	4.57	6.06	14.75	18.63	26.59	34.44	43.46	39.73	55.56	3
UC103_1646	520497	205816	4.57	6.06	14.75	18.63	26.59	34.43	43.43	39.71	55.52	3



This map is based upon Ordnance Survey Material with the permission of Ordnance Survey on behalf of the controller of Her Majesty's Stationery Office Crown Copyright.

Unauthorised reproduction infringes Crown Copyright and may lead to prosecution or civil proceedings. Environment Agency 100024198, 2022

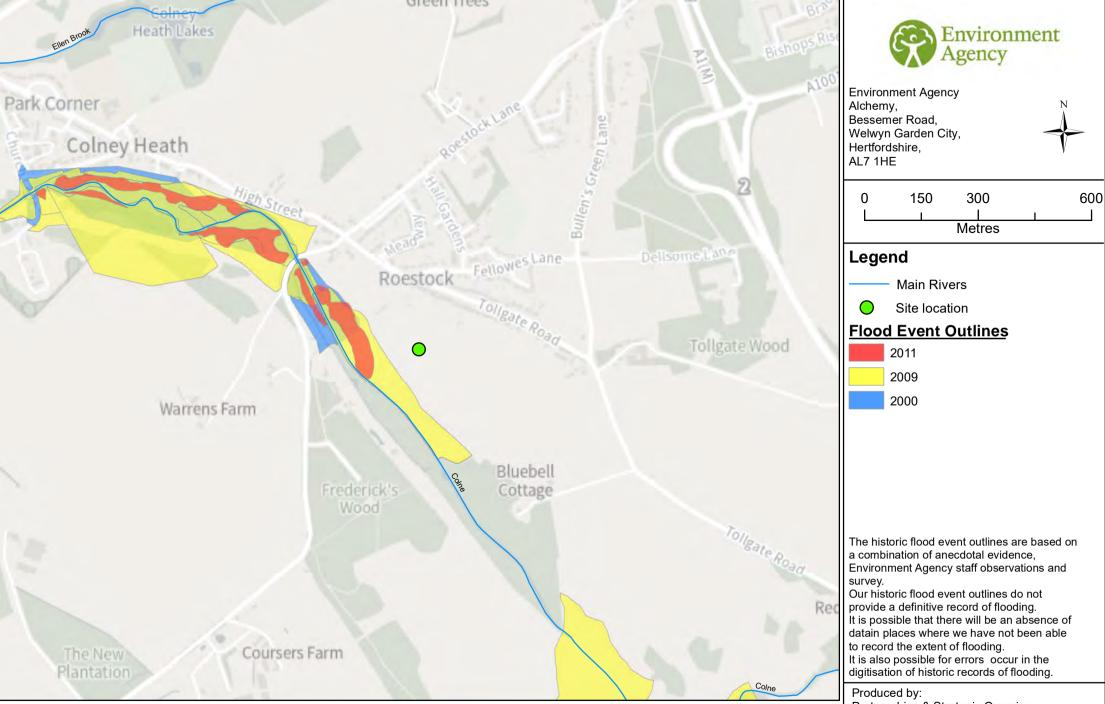
Historic Flood Map centred on: Land at Tollgate Road - 10/03/2022 - HNL 253613NR



This map is based upon Ordnance Survey Material with the permission of Ordnance Survey on behalf of the controller of Her Majesty's Stationery Office Crown Copyright.

Unauthorised reproduction infringes Crown Copyright and may lead to prosecution or civil proceedings. Environment Agency 100024198, 2022

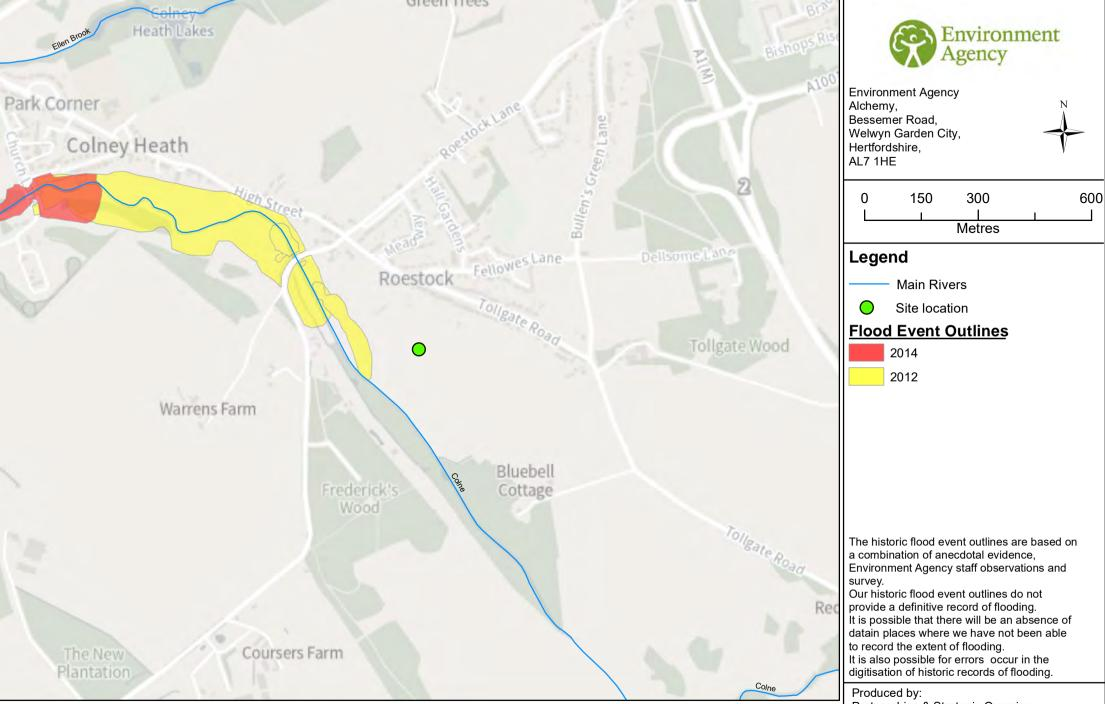
Historic Flood Map centred on: Land at Tollgate Road - 10/03/2022 - HNL 253613NR



This map is based upon Ordnance Survey Material with the permission of Ordnance Survey on behalf of the controller of Her Majesty's Stationery Office Crown Copyright.

Unauthorised reproduction infringes Crown Copyright and may lead to prosecution or civil proceedings. Environment Agency 100024198, 2022

Historic Flood Map centred on: Land at Tollgate Road - 10/03/2022 - HNL 253613NR



This map is based upon Ordnance Survey Material with the permission of Ordnance Survey on behalf of the controller of Her Majesty's Stationery Office Crown Copyright.

Unauthorised reproduction infringes Crown Copyright and may lead to prosecution or civil proceedings. Environment Agency 100024198, 2022